

National Zero-Emission Freight Corridor Strategy

Prioritizing investments, planning, and deployment for medium- and heavy-duty vehicle fueling infrastructure to advance zero-emission freight along our nation's corridors.

Kang-Ching (Jean) Chu, Kevin George Miller, Alex Schroeder (Joint Office of Energy and Transportation) Alycia Gilde, Michael Laughlin (U.S. Department of Energy)

March 2024

List of Acronyms

U.S. Department of Energy DOE

U.S. Department of Transportation DOT U.S. Environmental Protection Agency **EPA**

ΕV electric vehicle

medium- and heavy-duty vehicle **MHDV** National Highway Freight Network **NHFN**

zero-emission freight ZEF

zero-emission medium- and heavy-duty vehicle ZE-MHDV

ZEV zero-emission vehicle

Executive Summary

A National Vision

The United States has committed to decarbonizing freight transportation by advancing the deployment of commercial zero-emission medium- and heavy-duty vehicles (ZE-MHDVs) and infrastructure. It is pursuing this goal by leveraging historic federal and private investments, policies, and partnerships. Through the U.S. National Blueprint for Transportation Decarbonization and the Global Memorandum of Understanding for Zero-Emission Medium- and Heavy-Duty Vehicles,2 the United States has committed to identifying viable pathways and implementation actions that promote at least 30% ZE-MHDV sales by 2030, with a goal of 100% by 2040. These actions, along with the investments laid out in the Bipartisan Infrastructure Law and Inflation Reduction Act, put the nation on a path to advancing transportation and infrastructure solutions that are better for freight movement, our communities, the environment, and the economy.

Providing ubiquitous and convenient access to electric vehicle (EV) charging and hydrogen refueling along our nation's freight corridors, and at truck depots within freight hubs, is key to successfully deploying ZE-MHDVs. Consistent with its charge in the Bipartisan Infrastructure Law,3 the Joint Office of Energy and Transportation (Joint Office), in collaboration with the U.S. Department of Energy (DOE), Department of Transportation, and the Environmental Protection Agency, has developed the National Zero-Emission Freight Corridor Strategy (Strategy). The Strategy guides infrastructure deployment to meet growing market demands; catalyze public and private investment; and support utility and regulatory planning and action at local, state, and regional levels. This Strategy lays out an all-of-government approach to aligning investments and accelerating sustainable and scalable deployment of reliable ZE-MHDV infrastructure.

Starting with First Success Regions

A core objective of the Strategy is to meet freight truck and technology markets where they are today, determine where they are likely to develop next, and set an ambitious pathway that mobilizes actions to achieve decarbonization. The Strategy identifies the greatest opportunities to support early introduction of ZE-MHDVs, promoting cost savings for commercial fleets, cleaner air for communities, and strategic investments for infrastructure companies and electric utilities. This comprehensive approach is intended to support the commercial ZE-MHDV market, both where it is growing and where it can succeed first. The Strategy includes zero-emission fuels and diverse truck applications

¹ The U.S. National Blueprint for Transportation Decarbonization: A Joint Strategy to Transform Transportation | Department of Energy, Additional analysis and support provided by Oak Ridge National Laboratory's Freight Analysis Framework (FAF 5).

² U.S. Secretary of Energy Advances America's Commitment to Reaching Net Zero Global Emissions and Combatting Climate Change at COP27 | Department of Energy

³ Title VIII of division J of the Bipartisan Infrastructure Law (enacted as the Infrastructure Investment and Jobs Act) (Pub. L. 117-58) (Nov. 15, 2021)

representing Classes 4 through 6 (e.g., first- to last-mile delivery trucks, local work and service trucks, and school buses) and Classes 7 and 8 (e.g., refuse, transit, coach bus, port drayage, regional haul, and eventually long-haul transportation). As infrastructure availability increases within freight hubs and connecting corridors, the opportunity for longer-range transportation to occur between these locations is more likely, catalyzing market expansion and transformation.

Applying Key Deployment Factors

To prioritize the buildout of ZE-MHDV infrastructure nationwide, the Strategy evaluates critical deployment factors that target favorable investment areas along the National Highway Freight Network⁴ (NHFN) and within supporting freight ecosystems. The Strategy moves through four progressive phases to promote zero-emission truck adoption from 2024 to 2027, 2027 to 2030, 2030 to 2035, and 2035 to 2040. The analysis applied the following deployment factors to determine infrastructure phasing over time:

- 1) The highest percentage of freight volume over the NHFN.⁵
- 2) The highest percentage of ports by annual tonnage, all intermodal freight facilities, and key truck service facility locations.6
- 3) Projected ZE-MHDV volumes that demonstrate better total cost of ownership compared to internal combustion engine trucks (e.g., early markets with first- and last-mile delivery, local and regional haul, and moving toward long-haul transportation).7
- 4) Areas that bear disproportionate environmental and air quality burden from MHDV emissions.8
- 5) States with policies that enable zero-emission vehicle deployment.9

⁴ National Highway Freight Network | Federal Highway Administration Freight Management and Operations U.S. Department of Transportation

⁵ Highway Performance Monitoring System 2022; Freight Analysis Framework 2050 Base Line Scenario.

⁶ See Appendices for lists of key facilities included in each phase of the Strategy, which were triaged based on the U.S. Army Corps of Engineers Ports Commodity Tonnage (2022).

⁷ Ledna, C., Muratori, M., Yip, A., Jadun, P., Hoehne, C., and Podkaminer, K. 2024. Assessing Total Cost of Driving Competitiveness of Zero-Emission Trucks. iScience. https://doi.org/10.1016/j.isci.2024.109385. Lawrence Berkeley National Laboratory (LBNL) provided the Joint Office of Energy and Transportation with charger, load and energy demand data from the Medium and Heavy Duty Electric Vehicle Infrastructure Load, Operations and Deployment (HEVI-LOAD) model.

⁸ Nonattainment Areas for Criteria Pollutants (Green Book) | U.S. Environmental Protection Agency

⁹ Specifically, states that have adopted Advanced Clean Trucks | California Air Resources Board

6) "On-the-ground" planning for ZE-MHDVs through Department of Energy commercial zero-emission vehicle corridor planning grants. 10

Sequencing Market-Driven Actions

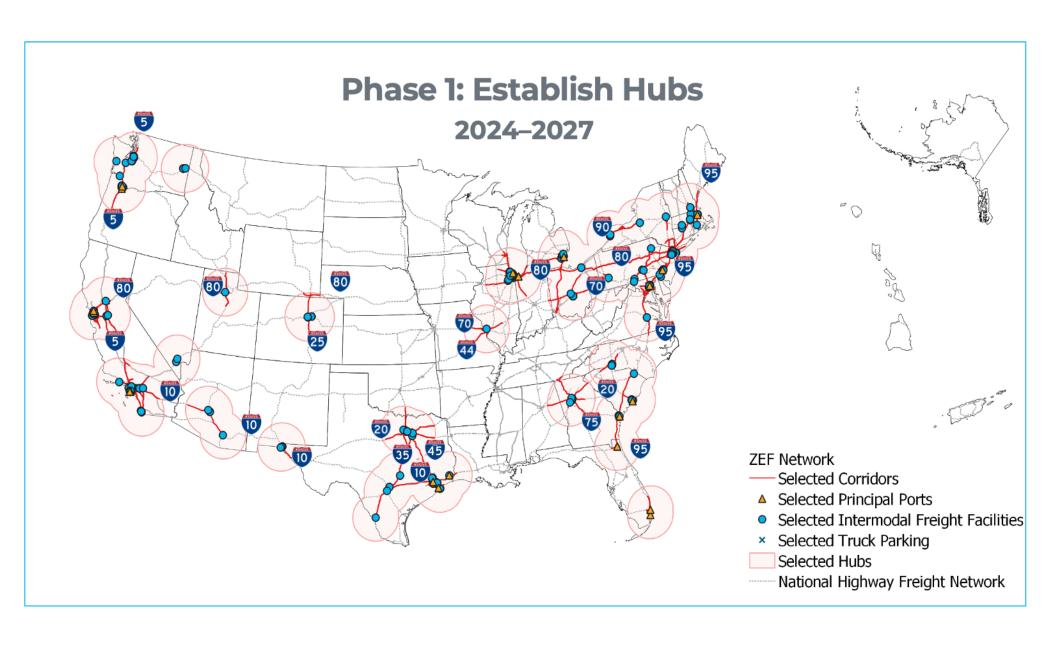
The Strategy demonstrates how infrastructure can be phased in around favorable launch areas in priority regions. This considers where ZE-MHDVs are more cost-effective 11 and targets investments, planning, utility upgrades, and deployment resulting in the rapid adoption of zero-emission trucks and infrastructure. By phasing infrastructure deployment over time, the Strategy helps sequence market-driven actions that promote a fully integrated transportation energy system. The Strategy complements the goals set by the Global Memorandum of Understanding on ZE-MHDVs, the Environmental Protection Agency's proposed greenhouse gas rule for heavy-duty vehicles (2027 to 2032), and the implementation of state regulation and policies related to the deployment of ZE-MHDVs (e.g., states that have adopted California's Advanced Clean Truck rule and statutory targets for transportation decarbonization).

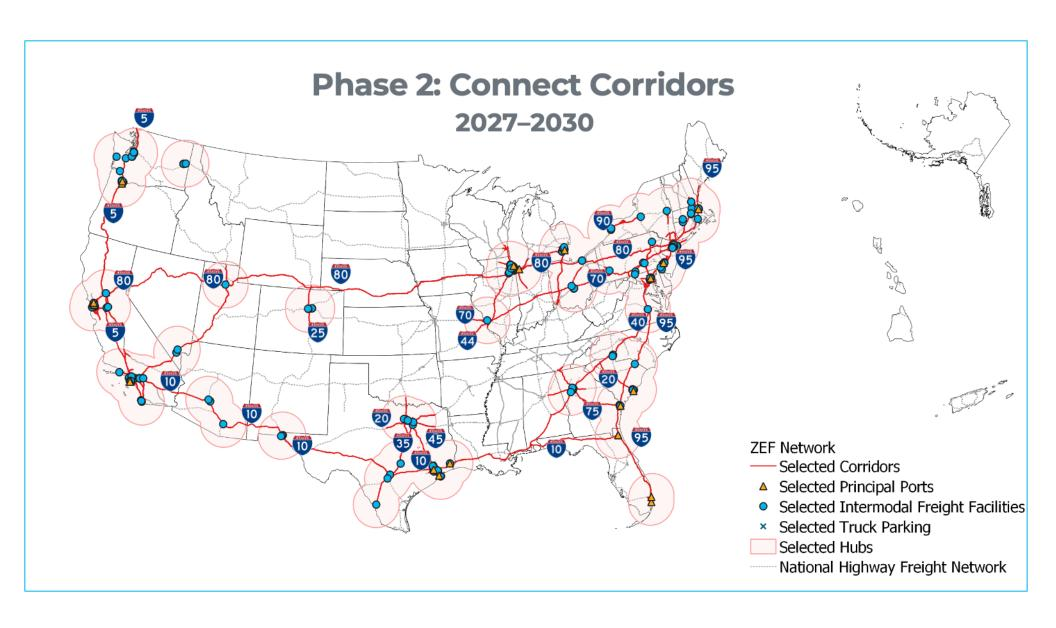
Phasing In ZE-MHDV Infrastructure

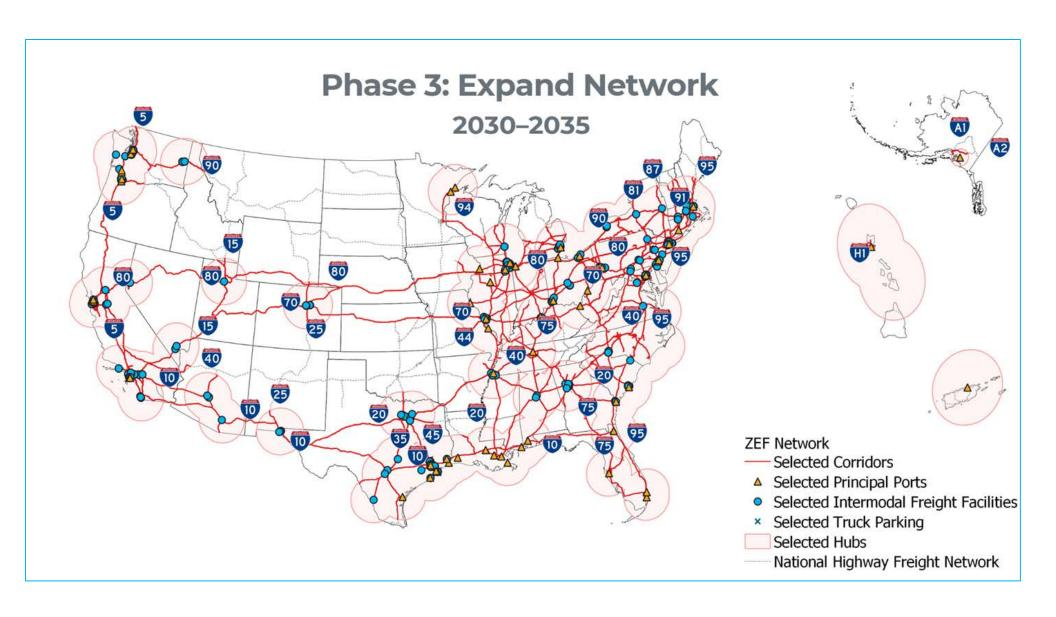
The Strategy seeks to prioritize and sequence the deployment of ZE-MHDV infrastructure in and around key freight hubs and along freight corridors over four phases to accelerate adoption of ZE-MHDVs and ultimately achieve a national zero-emission freight (ZEF) network. The following maps present phasing based on the described deployment factors.

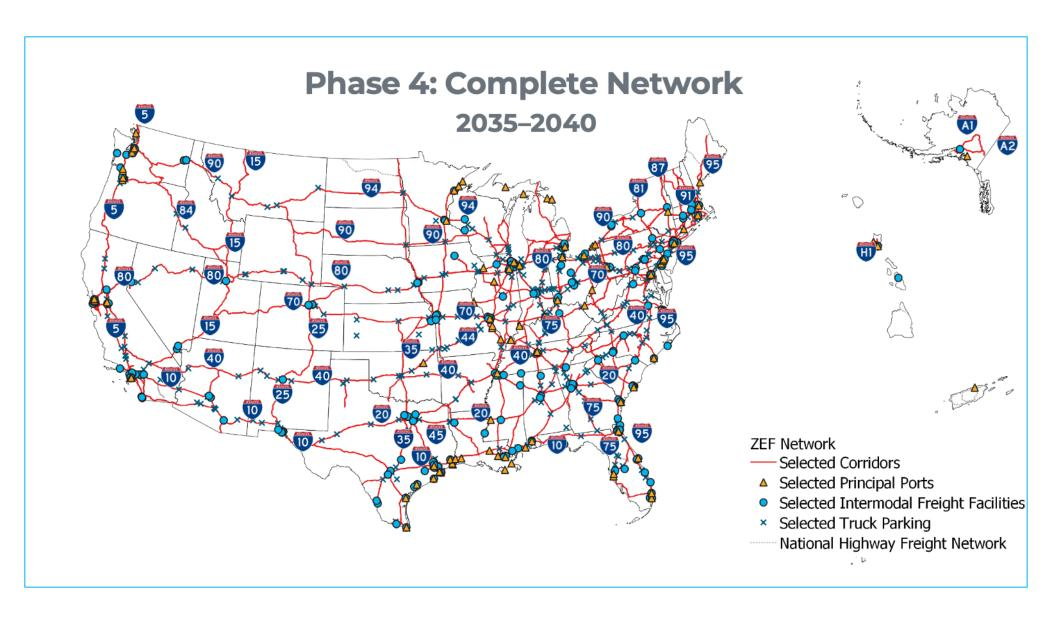
¹⁰ Biden-Harris Administration Announces Funding for Zero-Emission Medium- and Heavy-Duty Vehicle Corridors, Expansion of EV Charging in Underserved Communities | Department of Energy

¹¹ Ledna, C., Muratori, M., Yip, A., Jadun, P., Hoehne, C., and Podkaminer, K. 2024. Assessing Total Cost of Driving Competitiveness of Zero-Emission Trucks. iScience. https://doi.org/10.1016/j.isci.2024.109385.









The Strategy intends to accelerate the adoption of ZE-MHDVs by initially focusing on key freight hubs with a 100-mile radius in Phase 1, moving toward building out a complete ZEF network in Phase 4.

Cross-Sector Collaboration

The Strategy is designed to facilitate and expand the cross-sector collaboration needed to realize a national ZEF network. One of the outcomes of this Strategy is to help stakeholders including commercial truck fleets, industry, zero-emission fuel providers, grid and pipeline operators, energy and environmental regulators, and communities to evaluate where new electricity load and hydrogen needs are likely to develop.

For electricity, systems-level analysis on how freight volumes at commercial fueling locations will impact distribution and transmission needs can support planning and investment at the local, state, and regional levels. By evaluating existing energy capacity, potential grid constraints, and innovative strategies to scale power, the Strategy can support critical transmission planning to support prioritized corridor phasing.

For hydrogen, fuel producers and vehicle manufacturers can use the Strategy to align planning for production, fuel delivery, and market development in favorable launch areas. With DOE's \$7 billion investment in seven regional clean hydrogen hubs throughout the U.S., 12 the Strategy complements the expected increased production capacity to serve key freight corridors.

Another example of cross-sector collaboration is DOE's seven commercial ZE-MHDV corridor planning grants. 13 These grants involve public, private, and community partners working together to evaluate energy needs; identify locations for charging and hydrogen refueling infrastructure; and develop deployment plans to catalyze public and private investments for ZEF corridors.

Mobilizing Outcomes

The Strategy is designed to mobilize market activity around ZE-MHDVs across multiple sectors. For example, federal and state government can use the Strategy to prioritize and align public infrastructure grants, loans, and other investments. The energy sector can incorporate the Strategy into systems-level planning to align grid development and fuel production with ZE-MHDV needs. Industry can have greater transparency on infrastructure priorities to inform planning and ZE-MHDV investments in communities that they serve around the nation. Communities can use the Strategy to inform advocacy, partnerships, and project development to promote cleaner transportation solutions.

¹² Regional Clean Hydrogen Hubs | Department of Energy

¹³ <u>Biden-Harris Administration Announces Funding for Zero-Emission Medium- and Heavy-Duty Vehicle</u> Corridors, Expansion of EV Charging in Underserved Communities | Department of Energy

Figure 1 highlights opportunities for Strategy implementation across key stakeholder groups.

Government	Energy	Industry	Community
Federal & State	Electric Utility & Hydrogen	Fleets, Ports, Logistics, and Fueling	Urban, Rural, and Tribal Communities
Set Funding Priorities	Systems-Level Planning	Transparency on Priorities	Advocate for ZE-MHDVs
Policy and Program Development	Infrastructure Needs Assessment	ZE-MHDV Investment Infrastructure	Building Partnerships Project
Grant Criteria or Bonus Points	Energy Scaling	Planning and Deployment	Development

Figure 1. National Zero-Emission Freight Corridor Strategy stakeholder groups and implementation

Adapting to Market Needs

The National Zero-Emission Freight Corridor Strategy is intended to catalyze scalable and sustainable investment in ZE-MHDVs around the country. The Strategy will be reevaluated periodically to effectively accelerate rapid growth in the adoption of ZE-MHDVs and ensure that its goals and methodology reflect real-world economics, technological capabilities, market development, and community interests. This Strategy maintains the flexibility to adjust expected timing and to reflect the significant private investment to decarbonize freight that is already underway around the nation. The Joint Office intends to revise the Strategy at least annually through engagement with the Joint Office's Electric Vehicle Working Group, requests for information, public-private efforts such as DOE's 21st Century Truck Partnership, and other opportunities for public engagement.

Table of Contents

Executive Summary	iii
List of Figures	
List of Tables	
Introduction	1
National Zero-Emission Freight Corridor Strategy	3
Goal and Objectives	
Methodology	
Phased Outcomes for Infrastructure Buildout	
Strategy Implementation	9
Alignment With Existing Policy and Areas of Future Interest	
Revisions to the Zero-Emission Freight Corridor Strategy	12
Definitions and Assumptions	
Definitions	
Assumptions	
Appendix A: List of Facilities Included as Zero-Emission Freight Hubs in Phases 1 and 2	
Appendix B: List of Facilities Included as Zero-Emission Freight Hubs in Phase 3	22
Appendix C: List of Facilities Included as Zero-Emission Freight Hubs in Phase 4	
Appendix D: List of Zero-Emission Freight Corridors in Phase 1	
Appendix E: List of Zero-Emission Freight Corridors in Phase 2	
Appendix F: List of Zero-Emission Freight Corridors in Phase 3	154
Appendix G: List of Zero-Emission Freight Corridors in Phase 4	227

List of Figures

Figure 1. National Zero-Emission Freight Corridor Strategy stakeholder groups ar	nd
implementation	
Figure 2. National clean energy goals	1
Figure 3. Phased approach for advancing zero-emission freight corridors	
Figure 4. Phase 1 map: Establish hubs [2024–2027]	
Figure 5. Phase 2 map: Connect hubs [2027–2030]	7
Figure 6. Phase 3 map: Expand corridors [2030–2035]	
Figure 7. Phase 4 map: Complete network [2035 – 2040]	9
List of Tables	
Table 1. Infrastructure Phases and Timeline of Progress	5

Introduction

The Joint Office of Energy and Transportation (Joint Office) partnered with the U.S. Department of Energy (DOE), the Department of Transportation (DOT), and the Environmental Protection Agency (EPA) to develop the National Zero-Emission Freight Corridor Strategy (Strategy). The Strategy is a coordinated, all-of-government approach that supports national clean energy and transportation goals and will help catalyze already increasing levels of private investment to decarbonize the movement of freight and goods around the nation.



Figure 2. National clean energy goals

In addition, the Strategy is a framework to prioritize federal investments in commercial zero-emission medium- and heavy-duty vehicles (ZE-MHDVs) and infrastructure to ensure the best outcomes for communities, fleet and fueling operators, and the economy. The Strategy provides agencies with a consistent tool to develop criteria or award additional consideration (e.g., priority weighting in a grant program evaluation) for projects

that align with the identified priority zero-emission freight (ZEF) hubs and corridors during each of the Strategy's four phases between 2024 and 2040.

The Strategy is intended to address key national priorities. As shown in **Figure 2**, the Strategy will support key national clean energy goals related to climate change, technical innovation in clean energy, economic growth, workforce development, environmental justice, national security, and U.S. climate leadership. The Strategy also supports scalable and sustainable private market growth in ZEF technologies by sending clear market signals; supporting grid transformation and resiliency; maximizing the efficient use of resources such as federal deployment funds; accelerating technology innovation and adoption; and enhancing stakeholder collaboration and engagement across jurisdictions.

Finally, the Strategy responds to Congressional direction. It is a combined and coordinated effort, building on Congressional authorization for Federal Highway Administration to designate freight electric vehicle (EV) corridors and for the Joint Office to develop a national study on zero-emission vehicle (ZEV) charging and refueling infrastructure needs for ZE-MHDVs.

Title VIII of division J of the Bipartisan Infrastructure Law requires the Secretary of Transportation to "designate national electric vehicle charging corridors that identify the near- and long-term need for, and the location of, electric vehicle charging infrastructure to support freight and goods movement at strategic locations along major national highways, the National Highway Freight Network established under section 167 of title 23, United States Code, and goods movement locations including ports, intermodal centers, and warehousing locations." ¹⁴ The Federal Highway Administration's intent to designate freight EV corridors was first identified on May 18, 2023 through its Round 7 Request for Nominations for Alternative Fuel Corridor designations. 15

The publication of the Strategy by the Joint Office is consistent with the Congressional direction under BIL to develop "a national and regionalized study of zero-emission vehicle charging and refueling infrastructure needs."16

¹⁴ United States Code, Title 23, Section 167, "National highway freight program," subsections (c)-(f), https://uscode.house.gov/

¹⁵ Request for Nominations – Alternative Fuel Corridors (May 18, 2023) | Department of Transportation

¹⁶ 135 Stat. 1425.

National Zero-Emission Freight Corridor Strategy

Goal and Objectives

The goal of the Strategy is to align public policy and investments by prioritizing infrastructure deployment along the National Highway Freight Network (NHFN) and complementary roadways through a progression of phases to accelerate the adoption of commercial ZE-MHDVs. This all-of-government approach intends to catalyze public and private investment, accelerate industry activity, and signal electricity and hydrogen markets to plan and deploy necessary generation, transmission, and distribution projects. These activities serve the timely and sustainable infrastructure buildout for a complete ZEF network.

Methodology

The methodology used to inform the Strategy evaluated critical deployment factors that prioritize favorable investment areas along the NHFN (e.g., freight corridor segments), as well as key origin-destination points and surrounding freight hubs. The methodology started by identifying hubs, which the Strategy defines as a 100-mile to a 150-mile radius zone or geographic area centered around a point with a significant concentration of freight volume (e.g., ports, intermodal facilities, and truck parking), that supports a broader ecosystem of freight activity throughout that zone.

The Strategy analysis considered deployment factors including:

- 1) The most heavily used freight corridor segments by freight volume on the NHFN (top 25% in Phases 1–3 and top 50% in Phase 4). 17
- 2) The most heavily used ports by annual freight tonnage (top 20% in Phases 1-2, top 40% in Phase 3, and top 60% in Phase 4), intermodal freight facilities, and key truck service facility locations. 18
- 3) Projected ZE-MHDV volumes that demonstrate optimal total cost of ownership compared to internal combustion engine trucks (e.g., early markets with first- to last-mile delivery, local and regional haul, and moving toward long-haul transportation). 19
- 4) Locations that bear disproportionate environmental and air quality burden from MHDV transportation and are in nonattainment for criteria air pollutants.²⁰

¹⁷ Highway Performance Monitoring System 2022; Freight Analysis Framework 2050 Base Line Scenario.

¹⁸ See Appendices for lists of key facilities included in each phase of the Strategy, which were triaged based on the U.S. Army Corps of Engineers Ports Commodity Tonnage (2022).

¹⁹ Ledna, C., Muratori, M., Yip, A., Jadun, P., Hoehne, C., and Podkaminer, K. 2024. Assessing Total Cost of Driving Competitiveness of Zero-Emission Trucks. iScience. https://doi.org/10.1016/j.isci.2024.109385.

²⁰ Nonattainment Areas for Criteria Pollutants (Green Book) | US EPA

- 5) States with policies that enable ZEV deployment.²¹
- 6) "On-the-ground" planning for ZE-MHDVs through DOE's commercial ZEV corridor planning grants.²²

By applying these deployment factors, the Strategy presents a progression of infrastructure deployment along the NHFN over four phases. Each phase demonstrates increased growth over time and helps the nation meet critical commercial ZE-MHDV adoption rates by 2027, 2030, 2035, and 2040.

Phased Outcomes for Infrastructure Buildout

The Strategy prioritizes, sequences, and accelerates infrastructure buildout along key freight corridors and hubs in four phases. The Strategy's key outcomes, as referenced in Figure 3, include establishing priority hubs based on freight volumes in Phase 1, connecting hubs along critical freight corridors in Phase 2, expanding corridor connections and initiating network development in Phase 3, and achieving a national network by linking regional corridors for ubiquitous access to ZE-MHDV infrastructure in Phase 4.

It is important to note that the Strategy does not assume that investment in ZE-MHDVs will only take place within the hubs and corridors identified in each phase. The Strategy intends to catalyze and accelerate widespread private investment in ZE-MHDVs around the nation through this targeted, phased approach. Agencies should consider best practices in community engagement²³ and opportunities to leverage, optimize, and decarbonize existing freight, grid, and hydrogen infrastructure. Expanding the availability of ZE-MHDV infrastructure will also require a widespread effort to overlay projected freight volumes and fueling locations with systems-level analysis of electricity and hydrogen generation, transmission, and distribution capacity. This kind of systems-level analysis, which is already underway in some jurisdictions²⁴ will be essential to maintaining sustainable and scalable growth in the deployment of ZE-MHDV infrastructure.

²¹ Specifically, states that have adopted Advanced Clean Trucks | California Air Resources Board

²² Biden-Harris Administration Announces Funding for Zero-Emission Medium- and Heavy-Duty Vehicle Corridors, Expansion of EV Charging in Underserved Communities | Department of Energy

²³ https://driveelectric.gov/files/just-community-engagement.pdf

²⁴ See, e.g., New York PSC Case No. 23-E-0070 – Proceeding on Motion of the Commission to Address Barriers to Medium- and Heavy-Duty Electric Vehicle Charging Infrastructure; California PUC Freight Infrastructure Planning.



Figure 3. Phased approach for advancing zero-emission freight corridors.

Table 1 identifies the percentage of the NHFN that would be prioritized during each phase. enabling reliable access to ZE-MHDV infrastructure (ZE-MHDV miles), the area of the ZEF hub (square miles), and the percentage of benefits from prioritizing the development of the identified ZEF ecosystems anticipated to flow to disadvantaged communities.

Infrastructure Phase	Phase 1	Phase 2	Phase 3	Phase 4
Timeline	2024–2027	2027–2030	2030–2035	2035–2040
Outcome	Establish Hubs	Connect Hubs	Expand Corridors	Complete Network
ZE-MHDV Miles	12,000 mi	19,000 mi	37,000 mi	49,000 mi
NHFN % Complete	23%	36%	72%	94%
Area of ZEF Hubs	898,000 sq mi		1.28M sq mi	3.12M sq mi
% ZEF Hub Benefits to Disadvantaged Communities	40%	40%	43%	47%
Primary Vehicle Use Case	Class 3–7 Local and regional return- to-base operations, first- /last-mile delivery, drayage	Class 3–7 Local and increased regional freight movement with long haul initiating	Class 3–8 Local, regional, and point-to- point operations with long haul enabled	Class 3–8 Local, regional, and long-haul freight movement

Table 1. Infrastructure Phases and Timeline of Progress

The following section describes the Strategy's progression across four phases and the corresponding phase maps were developed based on deployment factors as described in the methodology.

Phase 1: Establish Hubs [2024–2027]

Key freight hubs are identified in areas that may be most immediately suited to early deployments of first-mover battery-electric MHDV fleets with predominantly return-tobase operations. In Phase 1, a higher concentration is expected of medium-duty vehicles serving purposes such as first- and last-mile delivery trucks. Initial focus on freight ecosystems within hubs will serve as foundational elements for zero-emission regional (e.g., port drayage) and long-haul use cases longer term.

Prioritization in Phase 1 also focuses on states with regulations and market structures that encourage deployment of ZEVs, areas with EPA nonattainment status to accelerate environmental mitigation for disproportionately impacted communities, and facilities along corridors identified by the DOE Vehicle Technologies Office's Fiscal Year 2022 MD/HD corridor planning projects.

In Phase 1, a total of 12,000 miles (23% of the NHFN) are prioritized as ZEF corridors, including I-5, I-10, I-25, I-75, I-80, I-95, and the Texas Triangle (I-10, I-45, and I-35). Additionally, ZEF hubs in Phase 1 include the 100-mile freight ecosystems centered around key ports, including but not limited to the Port Authority of New York and New Jersey, Ports of Long Beach and Los Angeles, Port of San Diego, Ports of Seattle and Tacoma, Port of Miami, Houston Port Authority, and Port of Savannah.

Forty percent of the benefits stemming from the 898,000 square miles of ZEF hubs in Phase 1, shown in Figure 4, are anticipated to flow to disadvantaged communities and represent the opportunity to decarbonize goods movement for more than 1 billion in total annual commodity tonnage.

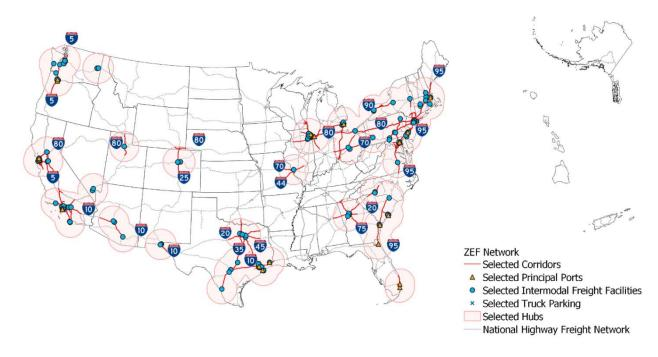


Figure 4. Phase 1 map: Establish hubs [2024–2027]

Phase 2: Connect Hubs [2027–2030]

Phase 2 expands prioritization of ZEF corridor segments to connect key ZEF hubs from Phase 1, as shown in Figure 5. Prioritizing the connection of key ZEF hubs will support private market efforts to build out ZEF infrastructure along I-5, serving all ports along the West Coast, I-10 from California to Florida through the Southwest, major segments of I-95 on the East Coast, I-80 through the Midwest, and I-70 from Pittsburgh to St. Louis.

In Phase 2, infrastructure buildout begins to expand beyond states that have adopted California's Advanced Clean Truck rule or have already taken proactive steps to plan for ZE-MHDV corridors. Non-tractor-trailer truck (e.g., Class 4-6 straight delivery trucks) activity likely remains battery-EV-dominant, with early introduction of hydrogen fuel cell electric truck technology for longer-distance travel. Phase 2 also begins to see the construction and ramp-up of DOE's Regional Clean Hydrogen Hubs. 25 Operations expand with increased regional goods distribution (e.g., port drayage) and initial deployments of long-haul transportation.

Phase 2 prioritizes 19,000 miles (36% of the NHFN) of ZEF corridors.

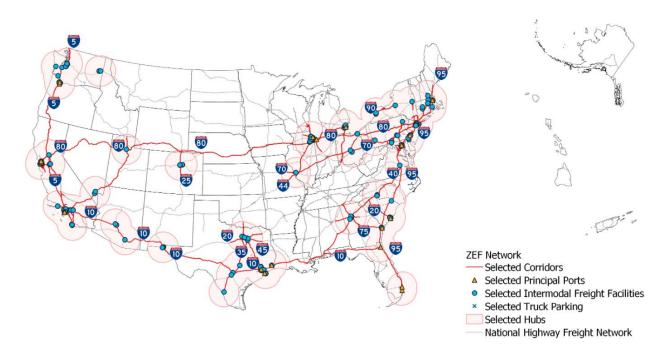


Figure 5. Phase 2 map: Connect hubs [2027–2030]

Phase 3: Expand Corridors [2030–2035]

In Phase 3, the facilities included as ZEF hubs are expanded to include a larger percentage of ports and freight facilities (by annual commodity tonnage), as shown in Figure 6. Corridor connections expand across the United States to reflect increased capacity to support point to point ZEF transportation along the entirety of I-80, I-95, I-10, and I-70, including access to charging and fueling to all coastal ports and their surrounding freight ecosystems for short-haul and regional operations. In Phase 3, both battery-electric and hydrogen fuel cell truck technology are prevalent, with increased

²⁵ Regional Clean Hydrogen Hubs | Department of Energy

access to hydrogen refueling along freight corridors. Phase 3 prioritizes a total of 37,000 miles (72% of the NHFN) of ZEF corridors. Forty-three percent of all benefits stemming from the 1.28 million square miles of ZEF hubs in Phase 3 are anticipated to flow to disadvantaged communities. ZEF hubs in Phase 3 represent the opportunity to decarbonize goods movement for more than 2 billion in total annual commodity tonnage.

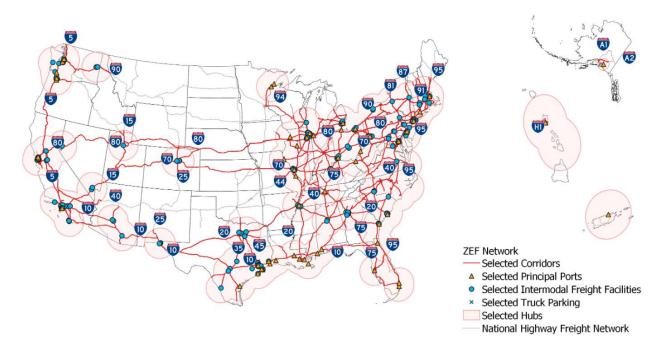


Figure 6. Phase 3 map: Expand corridors [2030–2035]

Phase 4: Complete Network [2035–2040]

In the final phase of the Strategy, as shown in Figure 7, the vast majority of the NHFN is prioritized to support expanded private investment that enables ubiquitous access to MHDV charging and hydrogen refueling along corridors east to west and north to south. Facilities reflected in ZEF hubs expand from intermodal freight and port facilities to also include truck parking facilities, which will increasingly service ZE-MHDVs across all use cases. A fully integrated transportation energy system will be essential to supporting use cases across all vehicle classes and duty cycles, allowing for local, regional, and longhaul transportation of goods and services. By 2035, DOE Regional Clean Hydrogen Hubs are in full production, serving critical regions with clean hydrogen transportation fuel. Phase 4 prioritizes 49,000 miles (94% of the NHFN) of ZEF corridors. Forty-seven percent of all benefits stemming from the 3.12 million square miles of ZEF hubs in Phase 4 are anticipated to flow to disadvantaged communities. The ZEF hubs in Phase 4 represent the opportunity to decarbonize goods movement for more than 2.3 billion in annual commodity tonnage.

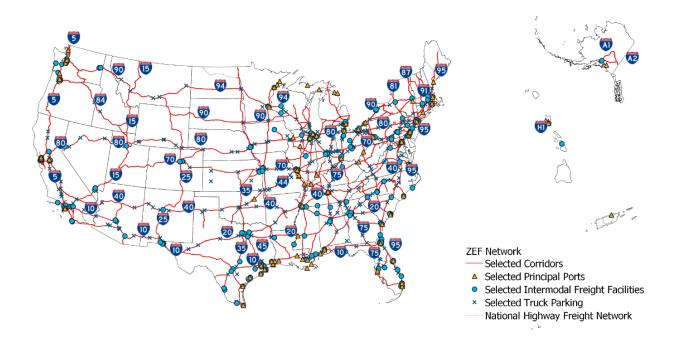


Figure 7. Phase 4 map: Complete network [2035 - 2040]

Strategy Implementation

The National Zero-Emission Freight Corridor Strategy serves as a compass for public and private stakeholders to prioritize and guide investment, planning, and deployment of ZE-MHDV electric charging and hydrogen refueling infrastructure along the NHFN and complementary roadways. Starting first in favorable launch areas and with trucks that will have lower total cost of ownership than existing internal combustion engine vehicles, the phased approach strategically deploys infrastructure, enabling emerging markets to develop, expand, and fully transform by 2040. The Strategy can be effectively implemented by federal and state governments; utility and energy providers; fleets and technology providers; ports and freight logistics companies; and communities in the ways outlined below.

Target Public Investments

Government agencies will be able to incorporate the Strategy analysis into their own policy and program development. This "all-of-government" approach seeks to align federal and state investments by prioritizing funding decisions on projects that fall within the deployment areas defined in the Strategy. For example, agencies preparing to issue competitive grant programs related to ZE-MHDVs and infrastructure over the 2024 through 2027 timeline can reference the Strategy's Phase 1 map to reflect the geographical representation of prioritized locations, a list of Phase 1 facilities and corridors, and distance parameters, all of which could potentially be provided as guidance to applicants within the grant solicitation.²⁶

Focus Energy Planning

Energy markets and regulators will also be able to incorporate the Strategy into their systems-level planning and infrastructure needs assessments for the generation, transmission, and distribution of ZE-MHDV transportation fuel. By referencing the prioritized areas in each phase, utility and energy providers can include another important data point in essential energy capacity planning efforts, which are inherently specific to local, state, and regional conditions. This planning will be vitally important to serve the anticipated load on electric charging and hydrogen refueling infrastructure for commercial ZE-MHDVs.

Align Industry Activity

On-road freight stakeholders, including MHDV original equipment manufacturers; fleet and depot operators; ports; logistics and warehouse industries; retail fuel providers; and charging and refueling manufacturers will benefit from greater transparency about national freight priorities and increased certainty in near-term, medium-term, and longterm investments, planning, and deployment.

Mobilize Communities for Clean Transportation

Communities seeking opportunities to promote ZEF transportation within their regions can use the Strategy to help advocate for the deployment of commercial ZE-MHDVs and infrastructure. For example, communities can engage with local governments, utilities, and private stakeholders to leverage available public investments that reference the Strategy within the respective grant program. Communities that appear in later phases can leverage the Strategy in local and regional efforts to highlight the urgent need to begin immediate long-term planning. Adequate planning will ensure the supply of zero-emission fuel needed to support ZE-MHDV adoption, as well as charging and fueling infrastructure deployment, as markets mature.

To request technical assistance on how to incorporate the Strategy maps into your program or planning efforts, please contact the Joint Office.

Opportunities for Federal Agencies

Federal agencies can implement the Strategy in a variety of ways. For example, an agency issuing grants to award funding for commercial ZE-MHDVs, or related infrastructure, could include the Strategy's phased maps, lists of identified ZEF hubs, and location distance parameter information for the responding freight hub or corridor segment within the guidance of the grant or loan program solicitation.

The Joint Office is committed to providing technical support to public agencies that plan to implement the Strategy maps into policy, program, and regulatory development. To

²⁶ For a list of ZEF hubs and corridors included in each phase, see appendices.

request technical assistance on how to incorporate the Strategy maps into your program, please contact the Joint Office.

Alignment With Existing Policy and Areas of Future Interest

This Strategy is part of an overall effort by the federal government to support industry, states, and communities as they transition to ZE-MHDVs nationwide. The Strategy complements existing work at DOE, DOT, EPA, and other federal agencies to support ZEV adoption, and it acknowledges the complexity and rapidly shifting nature of future zero-emission activities. In this way, the Strategy will evolve and remain relevant as an effective reference and resource for facilitating discussions around ZEF transportation.

Alignment with Existing Truck Initiatives

Concurrent research taking place across DOE and the national laboratories is developing new zero-emission truck technology for MHDV applications through the SuperTruck 3 initiative. Researchers are also exploring the potential for high-power fast charging and rapid hydrogen refueling for ZE-MHDVs. Close examination is also being given to vehiclegrid integration, which could help provide charging and hydrogen fueling to meet ZE-MHDV fleet needs in a manner that supports grid operations and resiliency, through efforts such as new county-level electric grid load forecasting tools for ZE-MHDVs. Additionally, DOE and its local partners, such as the network of Clean Cities and Communities coalitions, are providing technical assistance, education, and outreach support on zero-emission technologies to MHDV fleets and using tools through the Alternative Fuels Data Center.

Areas of Future Interest

Considerable thought and stakeholder engagement has gone into the development of the Strategy and serves as the beginning of ongoing discussions and updates to acknowledge the rapidly changing ZEF landscape. This allows the Joint Office and interagency partners the flexibility to proactively reflect changing needs, as well as track progress against each phase for industry, environment, and community benefits.

The Inflation Reduction Act has spurred changes to automotive, battery, charging, fuel cells, hydrogen infrastructure, and minerals manufacturing capabilities that will require continued proactive transportation and energy planning. Transportation and energy forecasts have not yet accounted for shifts in domestic markets.

The current surface transportation authorization is the Bipartisan Infrastructure Law, which provides \$1.2 trillion over fiscal years 2022 through 2026 in federal investment in infrastructure, including in roads, bridges, transit, rail, ports, airports, water infrastructure, resilience, and broadband. Future revisions to Strategy should inform discussions related to how long-term infrastructure funding can complement private sector buildout of a national ZEF network.

The Joint Office intends to issue a request for information related to ZE-MHDV technology, supply chains, infrastructure, and connector standards.

Revisions to the Zero-Emission Freight Corridor Strategy

The Strategy is intended to be a living document that evolves periodically to align goals, methodology to reflect real-world economics, technological capabilities, market development, and community needs. The Joint Office intends to revise Strategy periodically, with input from the Joint Office's Electric Vehicle Working Group and requests for information. Furthermore, the Joint Office anticipates providing other informal opportunities for feedback from interested parties on an ad hoc basis.

Definitions and Assumptions

Definitions

1) Zero-Emission Freight

The fuels included in the definition of "zero-emission freight" are electricity and hydrogen.

2) Zero-Emission Freight Corridor

A zero-emission freight (ZEF) corridor is a subsystem of highways that facilitates movement of battery electric and hydrogen fuel cell electric MHDVs by providing adequate, convenient, and reliable access to electric charging and hydrogen refueling infrastructure at strategic locations along the NHFN.

3) Zero-Emission Freight Hub

A zero-emission freight (ZEF) hub is a zone or geographic area centered on a location with a significant concentration of freight volume (e.g., port, intermodal freight facility) that supports a broader ecosystem of freight activity and is well suited to supporting short-haul and regional freight operations in transitioning to electric and hydrogen vehicles.

4) Deployment factors

Deployment factors are characteristics describing locations that, when prioritized for ZEF investments, will be key to growing and catalyzing private investment in ZEF.

Assumptions

The pace and scale of commercial ZE-MHDV and infrastructure deployment will be informed by industry need, community benefits, economics, infrastructure requirements, commercial readiness, and signals from policymakers and regulators in these areas:

1) Electric vehicle charging

 Fleets of all sizes and vehicle classes have already begun to incorporate EVs into operations, and they will continue to do so at an increasing pace.

- EV fleet duty cycles will initially focus on return-to-base and regional haul operations and expand into long-haul applications, which is aligned with earlier total cost of ownership studies by DOE national laboratories.
- Industry adoption of electric drivetrains will grow as vehicle costs reduce, repair/maintenance cost savings rise, customer experiences expand, and MHDV charging infrastructure is increasingly deployed, particularly along high-volume freight segments.
- Initial investments in public-access electric freight charging infrastructure can support opportunity charging for local delivery and return-to-base use cases, as well as some vocational uses, such as school busing and waste collection. In later phases, these investments can establish the foundation for long-haul corridors.

2) Hydrogen refueling

- Hydrogen fueling infrastructure will initially be located near hydrogen production facilities, the expansion of which is being pursued by private developers and is also supported by programs like DOE's Regional Clean Hydrogen Hubs program.
- Hydrogen currently supports transit bus return-to-base operations and will likely lead to increased use in point-to-point operations and longer distance routes.
- The adoption of hydrogen fuel cell EVs by freight operators may be on a different timeline than EVs but can be similarly assumed to grow as conditions improve and as hydrogen refueling infrastructure is increasingly deployed along high-volume freight corridor segments.

Appendix A: List of Facilities Included as Zero-**Emission Freight Hubs in Phases 1 and 2**

Facility Type	State	Airport Code/Port Name/Rail Terminal	City
Intermodal_Freight_Air-to-Truck	TX	AFW	Fort Worth
Intermodal_Freight_Air-to-Truck	GA	ATL	Atlanta
Intermodal_Freight_Air-to-Truck	TX	AUS	Austin
Intermodal_Freight_Air-to-Truck	СТ	BDL	Windsor Locks
Intermodal_Freight_Air-to-Truck	WA	BFI	Seattle
Intermodal_Freight_Air-to-Truck	MA	BOS	East Boston
Intermodal_Freight_Air-to-Truck	MD	BWI	Baltimore
Intermodal_Freight_Air-to-Truck	ОН	CLE	Cleveland
Intermodal_Freight_Air-to-Truck	NC	CLT	Charlotte
Intermodal_Freight_Air-to-Truck	СО	DEN	Denver
Intermodal_Freight_Air-to-Truck	TX	DFW	Grapevine, Irving, Euless, Coppell
Intermodal_Freight_Air-to-Truck	MI	DTW	Romulus
Intermodal_Freight_Air-to-Truck	TX	ELP	El Paso
Intermodal_Freight_Air-to-Truck	NJ	EWR	Newark, Elizabeth
Intermodal_Freight_Air-to-Truck	WA	GEG	Spokane
Intermodal_Freight_Air-to-Truck	TX	IAH	Houston
Intermodal_Freight_Air-to-Truck	NY	JFK	Queens
Intermodal_Freight_Air-to-Truck	NV	LAS	Las Vegas
Intermodal_Freight_Air-to-Truck	CA	LAX	Westchester, Los Angeles
Intermodal_Freight_Air-to-Truck	ОН	LCK	Lockbourne
Intermodal_Freight_Air-to-Truck	NH	MHT	Manchester
Intermodal_Freight_Air-to-Truck	CA	OAK	Oakland
Intermodal_Freight_Air-to-Truck	CA	ONT	Ontario
Intermodal_Freight_Air-to-Truck	IL	ORD	Chicago
Intermodal_Freight_Air-to-Truck	OR	PDX	Portland
Intermodal_Freight_Air-to-Truck	PA	PHL	Philadelphia
Intermodal_Freight_Air-to-Truck	AZ	PHX	Phoenix
Intermodal_Freight_Air-to-Truck	CA	SAN	San Diego
Intermodal_Freight_Air-to-Truck	TX	SAT	San Antonio
Intermodal_Freight_Air-to-Truck	WA	SEA	SeaTac
Intermodal_Freight_Air-to-Truck	CA	SFO	San Francisco
Intermodal_Freight_Air-to-Truck	UT	SLC	Salt Lake City

Facility Type	State	Airport Code/Port Name/Rail Terminal	City
Intermodal_Freight_Air-to-Truck	МО	STL	St. Louis
Intermodal_Freight_Facilities_Marine_Roll-on_Roll-off	WA	Port of Grays Harbor	Aberdeen
Intermodal_Freight_Facilities_Marine_Roll-on_Roll-off	MD	Port of Baltimore	Baltimore
Intermodal_Freight_Facilities_Marine_Roll-on_Roll-off	TX	Port of Beaumont	Beaumont
Intermodal_Freight_Facilities_Marine_Roll-on_Roll-off	SC	Port of Charleston	Charleston
Intermodal_Freight_Facilities_Marine_Roll-on_Roll-off	MA	Port of Boston	Charlestown
Intermodal_Freight_Facilities_Marine_Roll-on_Roll-off	TX	Port of Galveston	Galveston
Intermodal_Freight_Facilities_Marine_Roll-on_Roll-off	TX	Port of Houston	Houston
Intermodal_Freight_Facilities_Marine_Roll-on_Roll-off	NJ	Port of New York and New Jersey	Jersey City
Intermodal_Freight_Facilities_Marine_Roll-on_Roll-off	TX	Port of Houston	La Porte
Intermodal_Freight_Facilities_Marine_Roll-on_Roll-off	CA	Port of Long Beach	Long Beach
$In termodal_Freight_Facilities_Marine_Roll-on_Roll-off$	CA	Port of San Diego	National City
Intermodal_Freight_Facilities_Marine_Roll-on_Roll-off	SC	Port of Charleston	North Charleston
$In termodal_Freight_Facilities_Marine_Roll-on_Roll-off$	CA	Port of Oakland	Oakland
$In termodal_Freight_Facilities_Marine_Roll-on_Roll-off$	TX	Port of Houston	Pasadena
$In termodal_Freight_Facilities_Marine_Roll-on_Roll-off$	PA	Port of Philadelphia	Philadelphia
$In termodal_Freight_Facilities_Marine_Roll-on_Roll-off$	CA	Port of Hueneme	Port Hueneme
Intermodal_Freight_Facilities_Marine_Roll-on_Roll-off	NJ	Port of New York and New Jersey	Port Newark
Intermodal_Freight_Facilities_Marine_Roll-on_Roll-off	OR	Port of Portland, OR	Portland
Intermodal_Freight_Facilities_Marine_Roll-on_Roll-off	RI	Port of Providence	Providence
Intermodal_Freight_Facilities_Marine_Roll-on_Roll-off	CA	Port of Richmond, CA	Richmond
Intermodal_Freight_Facilities_Marine_Roll-on_Roll-off	VA	Port of Virginia	Richmond
Intermodal_Freight_Facilities_Marine_Roll-on_Roll-off	NJ	Camden Gloucester	Salam
Intermodal_Freight_Facilities_Marine_Roll-on_Roll-off	CA	Port of San Diego	San Diego
Intermodal_Freight_Facilities_Marine_Roll-on_Roll-off	CA	Port of San Francisco	San Francisco
Intermodal_Freight_Facilities_Marine_Roll-on_Roll-off	GA	Port of Savannah	Savannah
$Intermodal_Freight_Facilities_Marine_Roll-on_Roll-off$	WA	Port of Seattle	Seattle
Intermodal_Freight_Facilities_Marine_Roll-on_Roll-off	NY	Port of New York and New Jersey	Staten Island
$In termodal_Freight_Facilities_Marine_Roll-on_Roll-off$	WA	Port of Tacoma	Tacoma
$In termodal_Freight_Facilities_Marine_Roll-on_Roll-off$	WA	Port of Vancouver, WA	Vancouver
$In termodal_Freight_Facilities_Marine_Roll-on_Roll-off$	CA	Port of Los Angeles	Wilmington
Intermodal_Freight_Facilities_Marine_Roll-on_Roll-off	DE	Port of Wilmington, DE	Wilmington
Intermodal_Freight_Rail	GA	Atlanta, GA - Hulsey	Atlanta

Facility Type	State	Airport Code/Port Name/Rail Terminal	City
Intermodal_Freight_Rail	GA	Atlanta, GA - Inman	Atlanta
Intermodal_Freight_Rail	MA	Ayer, MA	Ayer
Intermodal_Freight_Rail	MD	Baltimore, MD	Baltimore
Intermodal_Freight_Rail	MD	Baltimore, MD - Seagirt Marine Terminal	Baltimore
Intermodal_Freight_Rail	IL	Chicago, IL - Bedford Park	Bedford Park
Intermodal_Freight_Rail	NY	Buffalo, NY	Blasdell
Intermodal_Freight_Rail	IL	Blue Island, IL	Blue Island
Intermodal_Freight_Rail	NY	Red Hook Container Terminal	Brooklyn
Intermodal_Freight_Rail	NY	Buffalo, NY	Buffalo
Intermodal_Freight_Rail	NJ	Balzano Marine Terminal	Camden
Intermodal_Freight_Rail	PA	Chambersburg, PA	Chambersburg
Intermodal_Freight_Rail	NC	Charlotte Inland Port (CIP)	Charlotte
Intermodal_Freight_Rail	NC	Charlotte, NC	Charlotte
Intermodal_Freight_Rail	IL	Chicago, IL - 59th Street	Chicago
Intermodal_Freight_Rail	IL	Chicago, IL - 14th Street (Global I)	Chicago
Intermodal_Freight_Rail	IL	Chicago, IL - 47th Street	Chicago
Intermodal_Freight_Rail	IL	Chicago, IL - 63rd Street	Chicago
Intermodal_Freight_Rail	IL	Chicago, IL - Calumet	Chicago
Intermodal_Freight_Rail	IL	Chicago, IL - Corwith	Chicago
Intermodal_Freight_Rail	IL	Chicago, IL - Landers	Chicago
Intermodal_Freight_Rail	IL	Chicago, IL - Cicero	Cicero
Intermodal_Freight_Rail	CA	Los Angeles, CA - East Washington Blvd	City of Commerce
Intermodal_Freight_Rail	CA	Los Angeles, CA - City of Industry	City of Industry
Intermodal_Freight_Rail	OR	Port Westward Industrial Park	Clatskanie
Intermodal_Freight_Rail	ОН	Columbus, OH - Buckeye Yard	Columbus
Intermodal_Freight_Rail	CA	Commerce, CA	Commerce
Intermodal_Freight_Rail	со	Denver, CO	Denver
Intermodal_Freight_Rail	со	Denver, CO - Irondale	Denver
Intermodal_Freight_Rail	MI	Detroit, MI	Detroit

Facility Type	State	Airport Code/Port Name/Rail Terminal	City
Intermodal_Freight_Rail	MI	Detroit, MI - Delray	Detroit
Intermodal_Freight_Rail	MI	Detroit, MI - Detroit Intermodal Terminal	Detroit
Intermodal_Freight_Rail	MI	Detroit, MI - Livernois	Detroit
Intermodal_Freight_Rail	SC	Inland Port Dillon	Dillon
Intermodal_Freight_Rail	IL	Chicago, IL - Dolton (Yard Center)	Dolton
Intermodal_Freight_Rail	TX	El Paso, TX	El Paso
Intermodal_Freight_Rail	NJ	Erail, NJ	Elizabeth
Intermodal_Freight_Rail	GA	Fairburn, GA	Fairburn
Intermodal_Freight_Rail	MI	Detroit, MI - Moterm Intermodal Facility (MOT)	Ferndale
Intermodal_Freight_Rail	IL	Chicago, IL - Franklin Park (Bensenville Intermodal Terminal)	Franklin Park
Intermodal_Freight_Rail	CA	Lathrop, CA	French Camp
Intermodal_Freight_Rail	GA	Mason ICTF	Garden City
Intermodal_Freight_Rail	AZ	Phoenix, AZ - Glendale	Glendale
Intermodal_Freight_Rail	PA	Greencastle, PA - Franklin County Regional Intermodal Facility	Greencastle
Intermodal_Freight_Rail	PA	Harrisburg, PA	Harrisburg
Intermodal_Freight_Rail	PA	Rutherford, PA	Harrisburg
Intermodal_Freight_Rail	IL	Chicago, IL - Harvey (Gateway)	Harvey
Intermodal_Freight_Rail	TX	Alliance, TX	Haslet
Intermodal_Freight_Rail	IL	Chicago, IL - Willow Springs	Hodgkins
Intermodal_Freight_Rail	TX	Jacintoport Terminal	Houston
Intermodal_Freight_Rail	TX	Houston, TX - Englewood (Wallisville Rd)	Houston
Intermodal_Freight_Rail	TX	Houston, TX - Pearland	Houston
Intermodal_Freight_Rail	TX	Houston, TX - Settegast (Kirkpatrick, Blvd)	Houston
Intermodal_Freight_Rail	NJ	GCT Bayonne Terminal, NJ	Jersey City
Intermodal_Freight_Rail	NJ	Croxton, NJ	Jersey City
Intermodal_Freight_Rail	IL	Chicago, IL - Joliet (Global IV)	Joliet
Intermodal_Freight_Rail	IL	Joliet, IL	Joliet

Facility Type	State	Airport Code/Port Name/Rail Terminal	City
Intermodal_Freight_Rail	NJ	Kearny, NJ	Kearny
Intermodal_Freight_Rail	TX	Barbours Cut Container Terminal	La Porte
Intermodal_Freight_Rail	TX	Laredo, TX	Laredo
Intermodal_Freight_Rail	NV	Las Vegas, NV	Las Vegas
Intermodal_Freight_Rail	CA	Long Beach, CA - ICTF	Long Beach
Intermodal_Freight_Rail	CA	Long Beach, CA - International Transportation Service (ITS/Pier G)	Long Beach
Intermodal_Freight_Rail	CA	Long Beach, CA - Long Beach Container Terminal (LBCT/Pier E)	Long Beach
Intermodal_Freight_Rail	CA	Long Beach, CA - Pacific Container Terminal (PCT/Pier J)	Long Beach
Intermodal_Freight_Rail	CA	Long Beach, CA - SSA Terminals (Pier A)	Long Beach
Intermodal_Freight_Rail	CA	Total Terminals International (TTI/Pier T)	Long Beach
Intermodal_Freight_Rail	CA	Los Angeles, CA - Hobart	Los Angeles
Intermodal_Freight_Rail	CA	Los Angeles, CA - Lamar St (LATC)	Los Angeles
Intermodal_Freight_Rail	NY	Albany, NY - Mechanicville	Mechanicville
Intermodal_Freight_Rail	TX	Dallas, TX - Mesquite	Mesquite
Intermodal_Freight_Rail	SC	Wando Welch Terminal	Mt. Pleasant
Intermodal_Freight_Rail	NJ	Port Newark Container Terminal, NJ - ExpressRail (Newark)	Newark
Intermodal_Freight_Rail	NJ	Little Ferry, NJ	North Bergen
Intermodal_Freight_Rail	NJ	North Bergen, NJ	North Bergen
Intermodal_Freight_Rail	SC	North Charleston Terminal, SC	North Charleston
Intermodal_Freight_Rail	SC	Hugh K. Leatherman Terminal	North Charleston
Intermodal_Freight_Rail	SC	Charleston, SC	North Charleston
Intermodal_Freight_Rail	IL	Chicago, IL - Northlake (Global II)	Northlake
Intermodal_Freight_Rail	CA	Matson Terminal	Oakland
Intermodal_Freight_Rail	CA	Charles P. Howard Terminal	Oakland

Facility Type	State	Airport Code/Port Name/Rail Terminal	City
Intermodal_Freight_Rail	CA	TraPac Terminal	Oakland
Intermodal_Freight_Rail	CA	Ben E. Nutter Terminal	Oakland
Intermodal_Freight_Rail	CA	Oakland International Container Terminal (OICT)	Oakland
Intermodal_Freight_Rail	CA	Railport Oakland	Oakland
Intermodal_Freight_Rail	CA	Oakland International Gateway (OIG) - Joint Intermodal Terminal (JIT)	Oakland
Intermodal_Freight_Rail	WA	Seaport	Olympia
Intermodal_Freight_Rail	CA	Bayport Container Terminal	Pasadena
Intermodal_Freight_Rail	PA	Philadelphia, PA - Greenwhich	Philadelphia
Intermodal_Freight_Rail	NJ	Elizabeth Marine Terminal, NJ - ExpressRail (Port Elizabeth)	Port Elizabeth
Intermodal_Freight_Rail	TX	Terminal	Port Hueneme
Intermodal_Freight_Rail	OR	Portland, OR - Brooklyn	Portland
Intermodal_Freight_Rail	OR	Portland, OR - Terminal 2 (Guilds Lake)	Portland
Intermodal_Freight_Rail	OR	Portland, OR - Terminal 6	Portland
Intermodal_Freight_Rail	VA	Richmond Marine Terminal (RMT)	Richmond
Intermodal_Freight_Rail	NJ	Salem Marine Terminal (SMT)	Salem
Intermodal_Freight_Rail	UT	Salt Lake City, UT	Salt Lake City
Intermodal_Freight_Rail	CA	San Bernardino, CA	San Bernardino
Intermodal_Freight_Rail	CA	West Basin Container Terminal (WBCT) - China Shipping Holding (Berths 100-109)	San Pedro
Intermodal_Freight_Rail	CA	West Basin Container Terminal (WBCT) - Everglades Company Terminal (Berths 120- 126)	San Pedro
Intermodal_Freight_Rail	GA	Ocean Terminal	Savannah
Intermodal_Freight_Rail	GA	Garden City Marine Terminal	Savannah
Intermodal_Freight_Rail	GA	Savannah, GA	Savannah
Intermodal_Freight_Rail	GA	Chatham ICTF	Savannah

Facility Type	State	Airport Code/Port Name/Rail Terminal	City
Intermodal_Freight_Rail	IL	Chicago, IL - Schiller Park	Schiller Park
Intermodal_Freight_Rail	WA	Terminal 115 (T-115)	Seattle
Intermodal_Freight_Rail	WA	Terminal 18 (T-18)	Seattle
Intermodal_Freight_Rail	WA	Terminal 30 (T-30)	Seattle
Intermodal_Freight_Rail	WA	Terminal 5	Seattle
Intermodal_Freight_Rail	WA	ARGO Yard	Seattle
Intermodal_Freight_Rail	WA	Seattle International Gateway (SIG)	Seattle
Intermodal_Freight_Rail	WA	Seattle, WA - South Seattle	Seattle
Intermodal_Freight_Rail	WA	Spokane, WA	Spokane
Intermodal_Freight_Rail	NY	GCT New York, NY - ExpressRail (Staten Island)	Staten Island
Intermodal_Freight_Rail	CA	Stockton, CA	Stockton
Intermodal_Freight_Rail	NY	Syracuse, NY	Syracuse
Intermodal_Freight_Rail	WA	Washington United Terminals (WUT)	Tacoma
Intermodal_Freight_Rail	WA	Husky Terminal	Tacoma
Intermodal_Freight_Rail	WA	East Sitcum Terminal	Tacoma
Intermodal_Freight_Rail	WA	West Sitcum Terminal	Tacoma
Intermodal_Freight_Rail	WA	Pierce County Terminal (PCT)	Tacoma
Intermodal_Freight_Rail	WA	Tacoma, WA - North Yard	Tacoma
Intermodal_Freight_Rail	WA	Tacoma South Intermodal Yard (TacSIM)	Tacoma
Intermodal_Freight_Rail	PA	Taylor, PA	Taylor
Intermodal_Freight_Rail	CA	Yusen Terminals (Berths 212-225)	Terminal Island
Intermodal_Freight_Rail	CA	Everport Terminal Services (Berths 226-236)	Terminal Island
Intermodal_Freight_Rail	CA	Los Angeles, CA - Terminal Island Container Transfer Facility (TICTF)	Terminal Island
Intermodal_Freight_Rail	CA	Fenix Marine Services (Berths 302-305)	Terminal Island
Intermodal_Freight_Rail	CA	APM Terminals Pacific (Berths 400-406)	Terminal Island
Intermodal_Freight_Rail	AZ	Tucson, AZ	Tucson
Intermodal_Freight_Rail	TX	San Antonio, TX - SAIT	Von Ormy

Facility Type	State	Airport Code/Port Name/Rail Terminal	City
Intermodal_Freight_Rail	PA	Pittsburgh, PA	Wall
Intermodal_Freight_Rail	MA	Springfield, MA	West Springfield
Intermodal_Freight_Rail	TX	Dallas, TX - Wilmer (Dallas Intermodal Terminal)	Wilmer
Intermodal_Freight_Rail	CA	Wilmington, CA - TraPac Intermodal Container Transfer Facility	Wilmington
Intermodal_Freight_Rail	DE	Marine Terminal	Wilmington
Intermodal_Freight_Rail	MA	Stackbridge, MA	Worcester
Intermodal_Freight_Rail	MA	Worcester, MA	Worcester
Principal Ports	CA	Port of Long Beach, CA	
Principal Ports	TX	Houston Port Authority, TX	
Principal Ports	TX	Texas City, TX	
Principal Ports	TX	Beaumont, TX	
Principal Ports	GA	Port of Savannah, GA	
Principal Ports	SC	Port of Charleston, SC	
Principal Ports	IN	Indiana (Northern District), IN	
Principal Ports	MD	Baltimore, MD	
Principal Ports	PA	Philadelphia Regional Port, PA	
Principal Ports	CA	Port of Los Angeles, CA	
Principal Ports	CA	Port of Oakland, CA	
Principal Ports	OR	Port of Portland, OR	
Principal Ports	FL	Port Miami, FL	
Principal Ports	IL	Illinois International Port, IL	
Principal Ports	MA	Boston, MA	
Principal Ports	CA	Richmond, CA	
Principal Ports	WA	Port of Vancouver USA, WA	
Principal Ports	FL	Port Everglades, FL	
Principal Ports	FL	Jacksonville, FL	
Principal Ports	MI	Detroit-Wayne County Port, MI	

Appendix B: List of Facilities Included as Zero-Emission Freight Hubs in Phase 3

Facility Type	State	Airport Code/Port Name/Rail Terminal	City
Intermodal_Freight_Air-to-Truck	PA	ABE	Allentown
Intermodal_Freight_Air-to-Truck	TX	AFW	Fort Worth
Intermodal_Freight_Air-to-Truck	GA	ATL	Atlanta
Intermodal_Freight_Air-to-Truck	СТ	BDL	Windsor Locks
Intermodal_Freight_Air-to-Truck	WA	BFI	Seattle
Intermodal_Freight_Air-to-Truck	MD	BWI	Baltimore
Intermodal_Freight_Air-to-Truck	ОН	CLE	Cleveland
Intermodal_Freight_Air-to-Truck	NC	CLT	Charlotte
Intermodal_Freight_Air-to-Truck	КУ	CVG	Hebron
Intermodal_Freight_Air-to-Truck	СО	DEN	Denver
Intermodal_Freight_Air-to-Truck	TX	DFW	Grapevine, Irving, Euless, Coppell
Intermodal_Freight_Air-to-Truck	MI	DTW	Romulus
Intermodal_Freight_Air-to-Truck	TX	ELP	El Paso
Intermodal_Freight_Air-to-Truck	NJ	EWR	Newark, Elizabeth
Intermodal_Freight_Air-to-Truck	WA	GEG	Spokane
Intermodal_Freight_Air-to-Truck	VA	IAD	Dulles
Intermodal_Freight_Air-to-Truck	TX	IAH	Houston
Intermodal_Freight_Air-to-Truck	NY	JFK	New York
Intermodal_Freight_Air-to-Truck	NV	LAS	Las Vegas
Intermodal_Freight_Air-to-Truck	CA	LAX	Westchester, Los Angeles
Intermodal_Freight_Air-to-Truck	ОН	LCK	Columbus
Intermodal_Freight_Air-to-Truck	TN	MEM	Memphis
Intermodal_Freight_Air-to-Truck	WI	MKE	Milwaukee
Intermodal_Freight_Air-to-Truck	CA	OAK	Oakland
Intermodal_Freight_Air-to-Truck	CA	ONT	Ontario
Intermodal_Freight_Air-to-Truck	IL	ORD	Chicago

Facility Type	State	Airport Code/Port Name/Rail Terminal	City
Intermodal_Freight_Air-to-Truck	PA	PHL	Philadelphia
Intermodal_Freight_Air-to-Truck	AZ	PHX	Phoenix
Intermodal_Freight_Air-to-Truck	PA	PIT	Pittsburgh
Intermodal_Freight_Air-to-Truck	NV	RNO	Reno
Intermodal_Freight_Air-to-Truck	CA	SAN	San Diego
Intermodal_Freight_Air-to-Truck	TX	SAT	San Antonio
Intermodal_Freight_Air-to-Truck	KY	SDF	Louisville
Intermodal_Freight_Air-to-Truck	CA	SFO	San Francisco
Intermodal_Freight_Air-to-Truck	UT	SLC	Salt Lake City
Intermodal_Freight_Air-to-Truck	МО	STL	St Louis
Intermodal_Freight_Air-to-Truck	TX	AUS	Austin
Intermodal_Freight_Air-to-Truck	MA	BOS	East Boston
Intermodal_Freight_Air-to-Truck	NH	MHT	Manchester
Intermodal_Freight_Air-to-Truck	OR	PDX	Portland
Intermodal_Freight_Air-to-Truck	WA	SEA	SeaTac
Intermodal_Freight_Facilities_Marine_Roll-on_Roll-off	NJ	Camden Gloucester	Salam
Intermodal_Freight_Facilities_Marine_Roll-on_Roll-off	TX	Port Freeport	Freeport
Intermodal_Freight_Facilities_Marine_Roll-on_Roll-off	MD	Port of Baltimore	Baltimore
Intermodal_Freight_Facilities_Marine_Roll-on_Roll- off	TX	Port of Galveston	Galveston
Intermodal_Freight_Facilities_Marine_Roll-on_Roll- off	TX	Port of Houston	Houston
Intermodal_Freight_Facilities_Marine_Roll-on_Roll-off	TX	Port of Houston	La Porte
Intermodal_Freight_Facilities_Marine_Roll-on_Roll-off	TX	Port of Houston	Pasadena
Intermodal_Freight_Facilities_Marine_Roll-on_Roll- off	CA	Port of Hueneme	Port Hueneme
Intermodal_Freight_Facilities_Marine_Roll-on_Roll- off	CA	Port of Long Beach	Long Beach

Facility Type	State	Airport Code/Port Name/Rail Terminal	City
Intermodal_Freight_Facilities_Marine_Roll-on_Roll-off	CA	Port of Los Angeles	Wilmington
Intermodal_Freight_Facilities_Marine_Roll-on_Roll-off	NJ	Port of New York and New Jersey	Jersey City
Intermodal_Freight_Facilities_Marine_Roll-on_Roll-off	NJ	Port of New York and New Jersey	Port Newark
Intermodal_Freight_Facilities_Marine_Roll-on_Roll-off	NY	Port of New York and New Jersey	Staten Island
Intermodal_Freight_Facilities_Marine_Roll-on_Roll-off	CA	Port of Oakland	Oakland
Intermodal_Freight_Facilities_Marine_Roll-on_Roll-off	PA	Port of Philadelphia	Philadelphia
Intermodal_Freight_Facilities_Marine_Roll-on_Roll-off	CA	Port of Richmond, CA	Richmond
Intermodal_Freight_Facilities_Marine_Roll-on_Roll-off	CA	Port of San Diego	National City
Intermodal_Freight_Facilities_Marine_Roll-on_Roll-off	CA	Port of San Diego	San Diego
Intermodal_Freight_Facilities_Marine_Roll-on_Roll-off	CA	Port of San Francisco	San Francisco
Intermodal_Freight_Facilities_Marine_Roll-on_Roll-off	WA	Port of Seattle	Seattle
Intermodal_Freight_Facilities_Marine_Roll-on_Roll-off	WA	Port of Tacoma	Tacoma
Intermodal_Freight_Facilities_Marine_Roll-on_Roll-off	DE	Port of Wilmington, DE	Wilmington
Intermodal_Freight_Facilities_Marine_Roll-on_Roll-off	WA	Port of Grays Harbor	Aberdeen
Intermodal_Freight_Facilities_Marine_Roll-on_Roll-off	TX	Port of Beaumont	Beaumont
Intermodal_Freight_Facilities_Marine_Roll-on_Roll-off	sc	Port of Charleston	Charleston
Intermodal_Freight_Facilities_Marine_Roll-on_Roll-off	MA	Port of Boston	Charlestown
Intermodal_Freight_Facilities_Marine_Roll-on_Roll-off	SC	Port of Charleston	North Charleston
Intermodal_Freight_Facilities_Marine_Roll-on_Roll-off	OR	Port of Portland, OR	Portland

Facility Type	State	Airport Code/Port Name/Rail Terminal	City
Intermodal_Freight_Facilities_Marine_Roll-on_Roll-off	RI	Port of Providence	Providence
Intermodal_Freight_Facilities_Marine_Roll-on_Roll-off	VA	Port of Virginia	Richmond
Intermodal_Freight_Facilities_Marine_Roll-on_Roll-off	GA	Port of Savannah	Savannah
Intermodal_Freight_Facilities_Marine_Roll-on_Roll-off	WA	Port of Vancouver, WA	Vancouver
Intermodal_Freight_Rail	TX	Alliance, TX	Haslet
Intermodal_Freight_Rail	GA	Atlanta, GA - Austell	Austell
Intermodal_Freight_Rail	GA	Atlanta, GA - Hulsey	Atlanta
Intermodal_Freight_Rail	GA	Atlanta, GA - Inman	Atlanta
Intermodal_Freight_Rail	MD	Baltimore, MD	Baltimore
Intermodal_Freight_Rail	AL	Bessemer, AL - Central Alabama ICTF (CAICTF)	North Bessemer
Intermodal_Freight_Rail	PA	Bethlehem, PA	Bethlehem
Intermodal_Freight_Rail	AL	Birmingham, AL	McCalla
Intermodal_Freight_Rail	IL	Blue Island, IL	Blue Island
Intermodal_Freight_Rail	NJ	Camden Gloucester	Camden
Intermodal_Freight_Rail	NJ	Camden Gloucester	Salem
Intermodal_Freight_Rail	NC	Charlotte Inland Port (CIP)	Charlotte
Intermodal_Freight_Rail	NC	Charlotte, NC	Charlotte
Intermodal_Freight_Rail	IL	Chicago, IL - Dolton (Yard Center)	Dolton
Intermodal_Freight_Rail	IL	Chicago, IL - Northlake (Global II)	Northlake
Intermodal_Freight_Rail	IL	Chicago, IL - 59th Street	Chicago
Intermodal_Freight_Rail	IL	Chicago, IL - Bedford Park	Bedford Park
Intermodal_Freight_Rail	IL	Chicago, IL - 14th Street (Global I)	Chicago
Intermodal_Freight_Rail	IL	Chicago, IL - 47th Street	Chicago
Intermodal_Freight_Rail	IL	Chicago, IL - 63rd Street	Chicago

		City
IL	Chicago, IL - Calumet	Chicago
IL	Chicago, IL - Cicero	Cicero
IL	Chicago, IL - Corwith	Chicago
IL	Chicago, IL - Franklin Park (Bensenville Intermodal Terminal)	Franklin Park
IL	Chicago, IL - Harvey (Gateway)	Harvey
IL	Chicago, IL - Joliet (Global IV)	Joliet
IL	Chicago, IL - Landers	Chicago
IL	Chicago, IL - Logistics Park Chicago (LPC)	Elwood
IL	Chicago, IL - Schiller Park	Schiller Park
IL	Chicago, IL - Willow Springs	Hodgkins
ОН	Cincinnati, OH - Gest Street	Cincinnati
ОН	Cincinnati, OH - Queensgate Yard	Cincinnati
ОН	Cincinnati, OH - Sharonville	Sharonville
ОН	Cleveland, OH - Collinwood Yard	Cleveland
ОН	Columbus, OH - Buckeye Yard	Columbus
CA	Commerce, CA	Commerce
NJ	Croxton, NJ	Jersey City
TX	Dallas, TX - Mesquite	Mesquite
TX	Dallas, TX - Wilmer (Dallas Intermodal Terminal)	Wilmer
СО	Denver, CO	Denver
СО	Denver, CO - Irondale	Denver
MI	Detroit, MI	Detroit
	IL IL IL IL IL IL OH OH OH OH TX TX CO CO	IL Chicago, IL - Corwith Chicago, IL - Franklin Park (Bensenville Intermodal Terminal) Chicago, IL - Harvey (Gateway) Chicago, IL - Joliet (Global IV) IL Chicago, IL - Landers Chicago, IL - Logistics Park Chicago (LPC) IL Chicago, IL - Willow IL Springs Chicago, IL - Willow Springs Chicago, IL - Coultow Springs Chicago, IL - Landers Chicago, IL - Logistics Park Chicago (LPC) IL Chicago, IL - Logistics Park Chicago, IL - Coultow IL Chicago, IL - Landers Chicago, IL - Landers Chicago, IL - Landers Chicago, IL - Landers Chicago, IL - Coultow IL Chicag

Facility Type	State	Airport Code/Port Name/Rail Terminal	City
Intermodal_Freight_Rail	MI	Detroit, MI - Delray	Detroit
Intermodal_Freight_Rail	MI	Detroit, MI - Detroit Intermodal Terminal	Detroit
Intermodal_Freight_Rail	MI	Detroit, MI - Livernois	Detroit
Intermodal_Freight_Rail	MI	Detroit, MI - Moterm Intermodal Facility (MOT)	Ferndale
Intermodal_Freight_Rail	IL	Dupo, IL - St. Louis	Dupo
Intermodal_Freight_Rail	IL	East St. Louis, IL	East St. Louis
Intermodal_Freight_Rail	TX	El Paso, TX	El Paso
Intermodal_Freight_Rail	NJ	Erail, NJ	Elizabeth
Intermodal_Freight_Rail	GA	Fairburn, GA	Fairburn
Intermodal_Freight_Rail	PA	Harrisburg, PA	Harrisburg
Intermodal_Freight_Rail	TX	Houston, TX - Englewood (Wallisville Rd)	Houston
Intermodal_Freight_Rail	TX	Houston, TX - Kendleton	Beasley
Intermodal_Freight_Rail	TX	Houston, TX - Pearland	Houston
Intermodal_Freight_Rail	TX	Houston, TX - Settegast (Kirkpatrick, Blvd)	Houston
Intermodal_Freight_Rail	IL	Joliet, IL	Joliet
Intermodal_Freight_Rail	NV	Las Vegas, NV	Las Vegas
Intermodal_Freight_Rail	CA	Lathrop, CA	French Camp
Intermodal_Freight_Rail	CA	Los Angeles, CA - City of Industry	City of Industry
Intermodal_Freight_Rail	CA	Los Angeles, CA - East Washington Blvd	City of Commerce
Intermodal_Freight_Rail	KY	Louisville, KY	Louisville
Intermodal_Freight_Rail	KY	Louisville, KY - Appliance Park	Louisville
Intermodal_Freight_Rail	KY	Louisville, KY - Buechel	Louisville
Intermodal_Freight_Rail	AR	Marion, AR	Marion
Intermodal_Freight_Rail	TN	Memphis, TN	Memphis
Intermodal_Freight_Rail	PA	Morrisville, PA	East Langhorne
Intermodal_Freight_Rail	AZ	Phoenix, AZ - Glendale	Glendale

Facility Type	State	Airport Code/Port Name/Rail Terminal	City
Intermodal_Freight_Rail	PA	Pittsburgh, PA	Wall
Intermodal_Freight_Rail	PA	Pittsburgh, PA - McKees Rocks	McKees Rocks
Intermodal_Freight_Rail	MD	Port of Baltimore	Baltimore
Intermodal_Freight_Rail	TX	Port of Freeport	Freeport
Intermodal_Freight_Rail	TX	Port of Houston	Houston
Intermodal_Freight_Rail	TX	Port of Houston	La Porte
Intermodal_Freight_Rail	TX	Port of Houston	Pasadena
Intermodal_Freight_Rail	CA	Port of Hueneme	Port Hueneme
Intermodal_Freight_Rail	CA	Port of Long Beach	Long Beach
Intermodal_Freight_Rail	CA	Port of Los Angeles	San Pedro
Intermodal_Freight_Rail	CA	Port of Los Angeles	Terminal Island
Intermodal_Freight_Rail	CA	Port of Los Angeles	Wilmington
Intermodal_Freight_Rail	CA	Port of Los Angeles/Long Beach	Long Beach
Intermodal_Freight_Rail	CA	Port of Los Angeles/Long Beach	Los Angeles
Intermodal_Freight_Rail	NJ	Port of New York and New Jersey	Kearny
Intermodal_Freight_Rail	NJ	Port of New York and New Jersey	Newark
Intermodal_Freight_Rail	NJ	Port of New York and New Jersey	North Bergen
Intermodal_Freight_Rail	NJ	Port of New York and New Jersey	Port Elizabeth
Intermodal_Freight_Rail	NY	Port of New York and New Jersey	Staten Island
Intermodal_Freight_Rail	NJ	Port of NYNJ	Jersey City
Intermodal_Freight_Rail	NY	Port of NYNJ	Brooklyn
Intermodal_Freight_Rail	CA	Port of Oakland	Oakland
Intermodal_Freight_Rail	WA	Port of Olympia	Olympia
Intermodal_Freight_Rail	PA	Port of Philadelphia	Philadelphia
Intermodal_Freight_Rail	WA	Port of Seattle	Seattle

		Airport Code/Port	
Facility Type	State	Name/Rail Terminal	City
Intermodal_Freight_Rail	WA	Port of Tacoma	Tacoma
Intermodal_Freight_Rail	DE	Port of Wilmington, DE	Wilmington
Intermodal_Freight_Rail	PA	Rutherford, PA	Harrisburg
Intermodal_Freight_Rail	UT	Salt Lake City, UT	Salt Lake City
Intermodal_Freight_Rail	TX	San Antonio, TX - SAIT	Von Ormy
Intermodal_Freight_Rail	CA	San Bernardino, CA	San Bernardino
Intermodal_Freight_Rail	NV	Sparks, NV	Sparks
Intermodal_Freight_Rail	WA	Spokane, WA	Spokane
Intermodal_Freight_Rail	МО	St. Louis, MO	St. Louis
Intermodal_Freight_Rail	МО	St. Louis, MO - Lindenwood	St. Louis
Intermodal_Freight_Rail	CA	Stockton, CA	Stockton
Intermodal_Freight_Rail	TX	Wylie, TX	Wylie
Intermodal_Freight_Rail	MA	Ayer, MA	Ayer
Intermodal_Freight_Rail	MD	Baltimore, MD - Seagirt Marine Terminal	Baltimore
Intermodal_Freight_Rail	NY	Buffalo, NY	Blasdell
Intermodal_Freight_Rail	NY	Red Hook Container Terminal	Brooklyn
Intermodal_Freight_Rail	NY	Buffalo, NY	Buffalo
Intermodal_Freight_Rail	NJ	Balzano Marine Terminal	Camden
Intermodal_Freight_Rail	PA	Chambersburg, PA	Chambersburg
Intermodal_Freight_Rail	OR	Port Westward Industrial Park	Clatskanie
Intermodal_Freight_Rail	SC	Inland Port Dillon	Dillon
Intermodal_Freight_Rail	GA	Mason ICTF	Garden City
Intermodal_Freight_Rail	PA	Greencastle, PA - Franklin County Regional Intermodal Facility	Greencastle
Intermodal_Freight_Rail	TX	Jacintoport Terminal	Houston
Intermodal_Freight_Rail	NJ	GCT Bayonne Terminal, NJ	Jersey City
Intermodal_Freight_Rail	NJ	Kearny, NJ	Kearny

		Airport Code/Port	
Facility Type	State	Name/Rail Terminal	City
Intermodal_Freight_Rail	TX	Barbours Cut Container Terminal	La Porte
Intermodal_Freight_Rail	TX	Laredo, TX	Laredo
Intermodal_Freight_Rail	CA	Long Beach, CA - ICTF	Long Beach
		Long Beach, CA - International	
		Transportation Service	
Intermodal_Freight_Rail	CA	(ITS/Pier G)	Long Beach
		Long Beach, CA - Long	
Intermodal_Freight_Rail	CA	Beach Container Terminal (LBCT/Pier E)	Long Beach
		Long Beach, CA - Pacific	
		Container Terminal	
Intermodal_Freight_Rail	CA	(PCT/Pier J)	Long Beach
		Long Beach, CA - SSA	
Intermodal_Freight_Rail	CA	Terminals (Pier A)	Long Beach
		Total Terminals	
Intermodal_Freight_Rail	CA	International (TTI/Pier T)	Long Beach
Intermodal_Freight_Rail	CA	Los Angeles, CA - Hobart	Los Angeles
Lancard Foliat Ball	0.1	Los Angeles, CA - Lamar	
Intermodal_Freight_Rail	CA	St (LATC)	Los Angeles
Intermodal_Freight_Rail	NY	Albany, NY - Mechanicville	Mechanicville
Intermodal_Freight_Rail	SC	Wando Welch Terminal	Mt. Pleasant
III.emioual_Fieight_hait	30		Mr. Fledsdift
		Port Newark Container Terminal, NJ - ExpressRail	
Intermodal_Freight_Rail	NJ	(Newark)	Newark
Intermodal_Freight_Rail	NJ	Little Ferry, NJ	North Bergen
Intermodal_Freight_Rail	NJ	North Bergen, NJ	North Bergen
		North Charleston	
Intermodal_Freight_Rail	sc	Terminal, SC	North Charleston
		Hugh K. Leatherman	
Intermodal_Freight_Rail	SC	Terminal	North Charleston
Intermodal_Freight_Rail	SC	Charleston, SC	North Charleston
Intermodal_Freight_Rail	CA	Matson Terminal	Oakland
		Charles P. Howard	
Intermodal_Freight_Rail	CA	Terminal	Oakland

Facility Type	State	Airport Code/Port Name/Rail Terminal	City
Intermodal_Freight_Rail	CA	TraPac Terminal	Oakland
Intermodal_Freight_Rail	CA	Ben E. Nutter Terminal	Oakland
Intermodal_Freight_Rail	CA	Oakland International Container Terminal (OICT)	Oakland
Intermodal_Freight_Rail	CA	Railport Oakland	Oakland
Intermodal_Freight_Rail	CA	Oakland International Gateway (OIG) - Joint Intermodal Terminal (JIT)	Oakland
Intermodal_Freight_Rail	WA	Seaport	Olympia
Intermodal_Freight_Rail	CA	Bayport Container Terminal	Pasadena
Intermodal_Freight_Rail	PA	Philadelphia, PA - Greenwhich	Philadelphia
Intermodal_Freight_Rail	NJ	Elizabeth Marine Terminal, NJ - ExpressRail (Port Elizabeth)	Port Elizabeth
Intermodal_Freight_Rail	OR	Portland, OR - Brooklyn	Portland
Intermodal_Freight_Rail	OR	Portland, OR - Terminal 2 (Guilds Lake)	Portland
Intermodal_Freight_Rail	OR	Portland, OR - Terminal 6	Portland
Intermodal_Freight_Rail	VA	Richmond Marine Terminal (RMT)	Richmond
Intermodal_Freight_Rail	NJ	Salem Marine Terminal (SMT)	Salem
Intermodal_Freight_Rail	CA	West Basin Container Terminal (WBCT) - China Shipping Holding (Berths 100-109)	San Pedro
Intermodal_Freight_Rail	CA	West Basin Container Terminal (WBCT) - Everglades Company Terminal (Berths 120- 126)	San Pedro
Intermodal_Freight_Rail	GA	Ocean Terminal	Savannah
Intermodal_Freight_Rail	GA	Garden City Marine Terminal	Savannah
Intermodal_Freight_Rail	GA	Savannah, GA	Savannah

		Airport Code/Port	
Facility Type	State	Name/Rail Terminal	City
Intermodal_Freight_Rail	GA	Chatham ICTF	Savannah
Intermodal_Freight_Rail	WA	Terminal 115 (T-115)	Seattle
Intermodal_Freight_Rail	WA	Terminal 18 (T-18)	Seattle
Intermodal_Freight_Rail	WA	Terminal 30 (T-30)	Seattle
Intermodal_Freight_Rail	WA	Terminal 5	Seattle
Intermodal_Freight_Rail	WA	ARGO Yard	Seattle
Intermodal_Freight_Rail	WA	Seattle International Gateway (SIG)	Seattle
Intermodal_Freight_Rail	WA	Seattle, WA - South Seattle	Seattle
Intermodal_Freight_Rail	NY	GCT New York, NY - ExpressRail (Staten Island)	Staten Island
Intermodal_Freight_Rail	NY	Syracuse, NY	Syracuse
Intermodal_Freight_Rail	WA	Washington United Terminals (WUT)	Tacoma
Intermodal_Freight_Rail	WA	Husky Terminal	Tacoma
Intermodal_Freight_Rail	WA	East Sitcum Terminal	Tacoma
Intermodal_Freight_Rail	WA	West Sitcum Terminal	Tacoma
Intermodal_Freight_Rail	WA	Pierce County Terminal (PCT)	Tacoma
Intermodal_Freight_Rail	WA	Tacoma, WA - North Yard	Tacoma
Intermodal_Freight_Rail	WA	Tacoma South Intermodal Yard (TacSIM)	Tacoma
Intermodal_Freight_Rail	PA	Taylor, PA	Taylor
Intermodal_Freight_Rail	CA	Yusen Terminals (Berths 212-225)	Terminal Island
Intermodal_Freight_Rail	CA	Everport Terminal Services (Berths 226- 236)	Terminal Island
Intermodal_Freight_Rail	CA	Los Angeles, CA - Terminal Island Container Transfer Facility (TICTF)	Terminal Island
Intermodal_Freight_Rail	CA	Fenix Marine Services (Berths 302-305)	Terminal Island

Facility Type	State	Airport Code/Port Name/Rail Terminal	City
		APM Terminals Pacific	
Intermodal_Freight_Rail	CA	(Berths 400-406)	Terminal Island
Intermodal_Freight_Rail	AZ	Tucson, AZ	Tucson
Intermodal_Freight_Rail	MA	Springfield, MA	West Springfield
		Wilmington, CA - TraPac Intermodal Container	
Intermodal_Freight_Rail	CA	Transfer Facility	Wilmington
Intermodal_Freight_Rail	DE	Marine Terminal	Wilmington
Intermodal_Freight_Rail	MA	Stackbridge, MA	Worcester
Intermodal_Freight_Rail	MA	Worcester, MA	Worcester
Principal Port	MD	Baltimore, MD	Baltimore
Principal Port	TX	Beaumont, TX	Beaumont
Principal Port	MA	Boston, MA	Boston
Principal Port	ОН	Cincinnati-Northern KY, Ports of	Cincinnati
Principal Port	ОН	Cleveland-Cuyahoga Port, OH	Cleveland
Principal Port	TX	Corpus Christi, TX	Corpus Christi
Principal Port	МІ	Detroit-Wayne County Port, MI	Detroit
Principal Port	MN	Duluth-Superior, MN and WI	Duluth
Principal Port	IL	E Iowa and W Illinois, IA	Rock Island
Principal Port	TX	Galveston, TX	Galveston
Principal Port	HI	Honolulu, O'ahu, HI	Honolulu
Principal Port	TX	Houston Port Authority, TX	Houston
Principal Port	wv	Huntington-Tristate, KY, OH, WV	Huntington
Principal Port	IL	Illinois International Port,	Chicago
Principal Port	IL	Illinois Waterway Ports, IL	Granite City

Facility Type	State	Airport Code/Port Name/Rail Terminal	City
Principal Port	IN	Indiana (Northern District), IN	Burns Harbor
Principal Port	MS	Jackson County Port, MS	Pascagoula
Principal Port	FL	Jacksonville, FL	Jacksonville
Principal Port	IL	Joliet Regional Port, IL	Joliet
Principal Port	LA	Lake Charles Harbor District, LA	Lake Charles
Principal Port	КҮ	Louisville-Jefferson Port, KY	Louisville
Principal Port	TN	Memphis-Shelby County Port, TN	Memphis
Principal Port	IL	Mid-America Port, IA, IL, and MO	Quincy
Principal Port	ОН	Mid-Ohio Valley Port, OH and WV	Marietta
Principal Port	AL	Mobile, AL	Mobile
Principal Port	TN	Nashville, TN	Nashville
Principal Port	МО	New Bourbon Port Authority, MO	Perryville
Principal Port	СТ	New Haven, CT	New Haven
Principal Port	LA	New Orleans, LA	New Orleans
Principal Port	NY	New York, NY & NJ	New York
Principal Port	PA	Philadelphia Regional Port, PA	Philadelphia
Principal Port	PA	Pittsburgh, PA Port of	Pittsburgh
Principal Port	LA	Plaquemines Port District, LA	Belle Chasse
Principal Port	TX	Port Arthur, TX	Port Arthur
Principal Port	FL	Port Everglades, FL	Fort Lauderdale
Principal Port	TX	Port Freeport, TX	Freeport
Principal Port	SC	Port of Charleston, SC	Charleston
Principal Port	LA	Port of Greater Baton Rouge, LA	Baton Rouge
Principal Port	WA	Port of Kalama, WA	Kalama

Facility Type	State	Airport Code/Port Name/Rail Terminal	City
Principal Port	CA	Port of Long Beach, CA	Long Beach
Principal Port	WA	Port of Longview, WA	Longview
Principal Port	CA	Port of Los Angeles, CA	Los Angeles
Principal Port	CA	Port of Oakland, CA	Oakland
Principal Port	OR	Port of Portland, OR	Portland
Principal Port	GA	Port of Savannah, GA	Savannah
Principal Port	WA	Port of Vancouver USA, WA	Vancouver
Principal Port	FL	PortMiami, FL	Miami
Principal Port	CA	Richmond, CA	Richmond
Principal Port	PR	San Juan, PR	San Juan
Principal Port	WA	Seattle, WA	Seattle
Principal Port	NJ	South Jersey Port District, NJ	Camden
Principal Port	LA	South Louisiana, LA, Port of	Reserve
Principal Port	МО	St. Louis Metro Port, IL, and MO	St Louis
Principal Port	WA	Tacoma, WA	Tacoma
Principal Port	FL	Tampa Port Authority, FL	Tampa
Principal Port	TX	Texas City, TX	Texas City
Principal Port	ОН	Toledo-Lucas County Port, OH	Toledo
Principal Port	MN	Two Harbors, MN	Two Harbors
Principal Port	AK	Valdez, AK	Valdez
Principal Port	VA	Virginia, VA, Port of	Richmond

Appendix C: List of Facilities Included as Zero-Emission Freight Hubs in Phase 4

Facility Type	State	Airport Code/Port Name/Rail Terminal	City
Intermodal_Freight_Air-to-Truck	PA	ABE	Allentown
Intermodal_Freight_Air-to-Truck	NM	ABQ	Albuquerque
Intermodal_Freight_Air-to-Truck	TX	AFW	Fort Worth
Intermodal_Freight_Air-to-Truck	AK	ANC	Anchorage
Intermodal_Freight_Air-to-Truck	GA	ATL	Atlanta
Intermodal_Freight_Air-to-Truck	TX	AUS	Austin
Intermodal_Freight_Air-to-Truck	СТ	BDL	Windsor Locks
Intermodal_Freight_Air-to-Truck	WA	BFI	Seattle
Intermodal_Freight_Air-to-Truck	MA	BOS	Boston
Intermodal_Freight_Air-to-Truck	MD	BWI	Baltimore
Intermodal_Freight_Air-to-Truck	ОН	CLE	Cleveland
Intermodal_Freight_Air-to-Truck	NC	CLT	Charlotte
Intermodal_Freight_Air-to-Truck	KY	CVG	Hebron
Intermodal_Freight_Air-to-Truck	СО	DEN	Denver
Intermodal_Freight_Air-to-Truck	ТХ	DFW	Grapevine, Irving, Euless, Coppell
Intermodal_Freight_Air-to-Truck	MI	DTW	Romulus
Intermodal_Freight_Air-to-Truck	TX	ELP	El Paso
Intermodal_Freight_Air-to-Truck	NJ	EWR	Newark, Elizabeth
Intermodal_Freight_Air-to-Truck	FL	FLL	Fort Lauderdale
Intermodal_Freight_Air-to-Truck	WA	GEG	Spokane
Intermodal_Freight_Air-to-Truck	NC	GSO	Greensboro
Intermodal_Freight_Air-to-Truck	HI	HNL	Honolulu
Intermodal_Freight_Air-to-Truck	AL	HSV	Huntsville
Intermodal_Freight_Air-to-Truck	VA	IAD	Dulles
Intermodal_Freight_Air-to-Truck	TX	IAH	Houston
Intermodal_Freight_Air-to-Truck	IN	IND	Indianapolis

Facility Type	State	Airport Code/Port Name/Rail Terminal	City
Intermodal_Freight_Air-to-Truck	FL	JAX	Jacksonville
Intermodal_Freight_Air-to-Truck	NY	JFK	New York
Intermodal_Freight_Air-to-Truck	NV	LAS	Las Vegas
Intermodal_Freight_Air-to-Truck	CA	LAX	Westchester, Los Angeles
Intermodal_Freight_Air-to-Truck	TX	LBB	Lubbock
Intermodal_Freight_Air-to-Truck	ОН	LCK	Columbus
Intermodal_Freight_Air-to-Truck	МО	MCI	Kansas City
Intermodal_Freight_Air-to-Truck	FL	MCO	Orlando
Intermodal_Freight_Air-to-Truck	TN	MEM	Memphis
Intermodal_Freight_Air-to-Truck	NH	MHT	Manchester
Intermodal_Freight_Air-to-Truck	FL	MIA	Miami
Intermodal_Freight_Air-to-Truck	WI	MKE	Milwaukee
Intermodal_Freight_Air-to-Truck	MN	MSP	Minneapolis
Intermodal_Freight_Air-to-Truck	CA	OAK	Oakland
Intermodal_Freight_Air-to-Truck	CA	ONT	Ontario
Intermodal_Freight_Air-to-Truck	IL	ORD	Chicago
Intermodal_Freight_Air-to-Truck	OR	PDX	Portland
Intermodal_Freight_Air-to-Truck	PA	PHL	Philadelphia
Intermodal_Freight_Air-to-Truck	AZ	PHX	Phoenix
Intermodal_Freight_Air-to-Truck	PA	PIT	Pittsburgh
Intermodal_Freight_Air-to-Truck	NC	RDU	Raleigh
Intermodal_Freight_Air-to-Truck	IL	RFD	Rockford
Intermodal_Freight_Air-to-Truck	VA	RIC	Richmond
Intermodal_Freight_Air-to-Truck	NV	RNO	Reno
Intermodal_Freight_Air-to-Truck	CA	SAN	San Diego
Intermodal_Freight_Air-to-Truck	TX	SAT	San Antonio
Intermodal_Freight_Air-to-Truck	KY	SDF	Louisville
Intermodal_Freight_Air-to-Truck	WA	SEA	SeaTac
Intermodal_Freight_Air-to-Truck	CA	SFO	San Francisco
Intermodal_Freight_Air-to-Truck	PR	SJU	San Juan

Facility Type	State	Airport Code/Port Name/Rail Terminal	City
Intermodal_Freight_Air-to-Truck	UT	SLC	Salt Lake City
Intermodal_Freight_Air-to-Truck	МО	STL	St Louis
Intermodal_Freight_Air-to-Truck	FL	TPA	Tampa
Intermodal_Freight_Facilities_Marine_Roll-on_Roll-off	NJ	Camden Gloucester	Salam
Intermodal_Freight_Facilities_Marine_Roll-on_Roll-off	LA	General Cargo Dock	Shreveport
Intermodal_Freight_Facilities_Marine_Roll-on_Roll-off	MS	Natchez - Adams County Port	Natchez
Intermodal_Freight_Facilities_Marine_Roll-on_Roll-off	FL	Port Canaveral	Port Canaveral
Intermodal_Freight_Facilities_Marine_Roll-on_Roll-off	FL	Port Everglades	Fort Lauderdale
Intermodal_Freight_Facilities_Marine_Roll-on_Roll-off	TX	Port Freeport	Freeport
Intermodal_Freight_Facilities_Marine_Roll-on_Roll-off	MS	Port Itawamba	Fulton
Intermodal_Freight_Facilities_Marine_Roll-on_Roll-off	TX	Port Lavaca-Port Comfort	Point Comfort
Intermodal_Freight_Facilities_Marine_Roll-on_Roll-off	AK	Port of Alaska in Anchorage	Anchorage
Intermodal_Freight_Facilities_Marine_Roll-on_Roll-off	MD	Port of Baltimore	Baltimore
Intermodal_Freight_Facilities_Marine_Roll-on_Roll-off	TX	Port of Beaumont	Beaumont
Intermodal_Freight_Facilities_Marine_Roll-on_Roll-off	MA	Port of Boston	Charlestown
Intermodal_Freight_Facilities_Marine_Roll-on_Roll-off	GA	Port of Brunswick	Brunswick
Intermodal_Freight_Facilities_Marine_Roll-on_Roll-off	sc	Port of Charleston	North Charleston
Intermodal_Freight_Facilities_Marine_Roll-on_Roll-off	TX	Port of Corpus Christi	Corpus Christi
Intermodal_Freight_Facilities_Marine_Roll-on_Roll-off	MN	Port of Duluth-Superior	Duluth
Intermodal_Freight_Facilities_Marine_Roll-on_Roll-off	TX	Port of Galveston	Galveston

Facility Type	State	Airport Code/Port Name/Rail Terminal	City
Intermodal_Freight_Facilities_Marine_Roll-on_Roll-off	WA	Port of Grays Harbor	Aberdeen
Intermodal_Freight_Facilities_Marine_Roll-on_Roll-off	MS	Port of Gulfport	Gulfport
Intermodal_Freight_Facilities_Marine_Roll-on_Roll-off	н	Port of Hawaii	Kahului
Intermodal_Freight_Facilities_Marine_Roll-on_Roll-off	TX	Port of Houston	Houston
Intermodal_Freight_Facilities_Marine_Roll-on_Roll-off	CA	Port of Hueneme	Port Hueneme
Intermodal_Freight_Facilities_Marine_Roll-on_Roll-off	FL	Port of Jacksonville	Jacksonville
Intermodal_Freight_Facilities_Marine_Roll-on_Roll-off	CA	Port of Long Beach	Long Beach
Intermodal_Freight_Facilities_Marine_Roll-on_Roll-off	CA	Port of Los Angeles	Wilmington
Intermodal_Freight_Facilities_Marine_Roll-on_Roll-off	FL	Port of Miami	Miami
Intermodal_Freight_Facilities_Marine_Roll-on_Roll-off	AL	Port of Mobile	Mobile
Intermodal_Freight_Facilities_Marine_Roll-on_Roll-off	NC	Port of Morehead City (NC)	Morehead City
Intermodal_Freight_Facilities_Marine_Roll-on_Roll-off	LA	Port of New Orleans	New Orleans
Intermodal_Freight_Facilities_Marine_Roll-on_Roll-off	NJ	Port of New York and New Jersey	Jersey City
Intermodal_Freight_Facilities_Marine_Roll-on_Roll-off	NY	Port of New York and New Jersey	Staten Island
Intermodal_Freight_Facilities_Marine_Roll-on_Roll-off	CA	Port of Oakland	Oakland
Intermodal_Freight_Facilities_Marine_Roll-on_Roll-off	FL	Port of Palm Beach	Riviera Beach
Intermodal_Freight_Facilities_Marine_Roll-on_Roll-off	PA	Port of Philadelphia	Philadelphia
Intermodal_Freight_Facilities_Marine_Roll-on_Roll-off	TX	Port of Port Arthur	Port Arthur
Intermodal_Freight_Facilities_Marine_Roll-on_Roll-off	OR	Port of Portland, OR	Portland

Facility Type	State	Airport Code/Port Name/Rail Terminal	City
Intermodal_Freight_Facilities_Marine_Roll-on_Roll-off	RI	Port of Providence	Providence
Intermodal_Freight_Facilities_Marine_Roll-on_Roll-off	CA	Port of Richmond, CA	Richmond
Intermodal_Freight_Facilities_Marine_Roll-on_Roll-off	CA	Port of San Diego	National City
Intermodal_Freight_Facilities_Marine_Roll-on_Roll-off	CA	Port of San Francisco	San Francisco
Intermodal_Freight_Facilities_Marine_Roll-on_Roll-off	GA	Port of Savannah	Savannah
Intermodal_Freight_Facilities_Marine_Roll-on_Roll-off	WA	Port of Seattle	Seattle
Intermodal_Freight_Facilities_Marine_Roll-on_Roll-off	WA	Port of Tacoma	Tacoma
Intermodal_Freight_Facilities_Marine_Roll-on_Roll-off	WA	Port of Vancouver, WA	Vancouver
Intermodal_Freight_Facilities_Marine_Roll-on_Roll-off	VA	Port of Virginia	Newport News
Intermodal_Freight_Facilities_Marine_Roll-on_Roll-off	VA	Port of Virginia	Portsmouth
Intermodal_Freight_Facilities_Marine_Roll-on_Roll-off	VA	Port of Virginia	Richmond
Intermodal_Freight_Facilities_Marine_Roll-on_Roll-off	DE	Port of Wilmington, DE	Wilmington
Intermodal_Freight_Facilities_Marine_Roll-on_Roll-off	NC	Port of Wilmington, NC	Wilmington
Intermodal_Freight_Facilities_Marine_Roll-on_Roll-off	FL	Port Tampa Bay	Tampa
Intermodal_Freight_Facilities_Marine_Roll-on_Roll-off	TX	Port of Houston	La Porte
Intermodal_Freight_Facilities_Marine_Roll-on_Roll-off	TX	Port of Houston	Pasadena
Intermodal_Freight_Facilities_Marine_Roll-on_Roll-off	NJ	Port of New York and New Jersey	Port Newark
Intermodal_Freight_Facilities_Marine_Roll-on_Roll-off	CA	Port of San Diego	San Diego
Intermodal_Freight_Rail	NY	Albany, NY - Mechanicville	Mechanicville

		Airport Code/Port	
Facility Type	State	Name/Rail Terminal	City
Intermodal_Freight_Rail	NM	Albuquerque, NM	Albuquerque
Intermodal_Freight_Rail	TX	Alliance, TX	Haslet
Intermodal_Freight_Rail	GA	Appalachian Regional Port (Inland Port)	Crandall
Intermodal_Freight_Rail	WI	Arcadia, WI	Arcadia
Intermodal_Freight_Rail	GA	Atlanta, GA - Austell	Austell
Intermodal_Freight_Rail	GA	Atlanta, GA - Hulsey	Atlanta
Intermodal_Freight_Rail	GA	Atlanta, GA - Inman	Atlanta
Intermodal_Freight_Rail	MA	Ayer, MA	Ayer
Intermodal_Freight_Rail	MD	Baltimore, MD	Baltimore
Intermodal_Freight_Rail	AL	Bessemer, AL - Central Alabama ICTF (CAICTF)	North Bessemer
Intermodal_Freight_Rail	PA	Bethlehem, PA	Bethlehem
Intermodal_Freight_Rail	AL	Birmingham, AL	McCalla
Intermodal_Freight_Rail	IL	Blue Island, IL	Blue Island
Intermodal_Freight_Rail	NY	Brooklyn	
Intermodal_Freight_Rail	NY	Buffalo, NY	Blasdell
Intermodal_Freight_Rail	NY	Buffalo, NY	Buffalo
Intermodal_Freight_Rail	IA	Butler Intermodal Terminal	Shell Rock
Intermodal_Freight_Rail	NJ	Camden Gloucester	Camden
Intermodal_Freight_Rail	NJ	Camden Gloucester	Salem
Intermodal_Freight_Rail	PA	Chambersburg, PA	Chambersburg
Intermodal_Freight_Rail	NC	Charlotte Inland Port (CIP)	Charlotte
Intermodal_Freight_Rail	NC	Charlotte, NC	Charlotte
Intermodal_Freight_Rail	IL	Chicago, IL - Dolton (Yard Center)	Dolton
Intermodal_Freight_Rail	IL	Chicago, IL - Northlake (Global II)	Northlake
Intermodal_Freight_Rail	IL	Chicago, IL - 59th Street	Chicago
Intermodal_Freight_Rail	IL	Chicago, IL - Bedford Park	Bedford Park

Facility Type	State	Airport Code/Port Name/Rail Terminal	City
Intermodal_Freight_Rail	IL	Chicago, IL - 14th Street (Global I)	Chicago
Intermodal_Freight_Rail	IL	Chicago, IL - 47th Street	Chicago
Intermodal_Freight_Rail	IL	Chicago, IL - 63rd Street	Chicago
Intermodal_Freight_Rail	IL	Chicago, IL - Calumet	Chicago
Intermodal_Freight_Rail	IL	Chicago, IL - Cicero	Cicero
Intermodal_Freight_Rail	IL	Chicago, IL - Corwith	Chicago
Intermodal_Freight_Rail	IL	Chicago, IL - Franklin Park (Bensenville Intermodal Terminal)	Franklin Park
Intermodal_Freight_Rail	IL	Chicago, IL - Harvey (Gateway)	Harvey
Intermodal_Freight_Rail	IL	Chicago, IL - Joliet (Global IV)	Joliet
Intermodal_Freight_Rail	IL	Chicago, IL - Landers	Chicago
Intermodal_Freight_Rail	IL	Chicago, IL - Logistics Park Chicago (LPC)	Elwood
Intermodal_Freight_Rail	IL	Chicago, IL - Rochelle (Global III)	Rochelle
Intermodal_Freight_Rail	IL	Chicago, IL - Schiller Park	Schiller Park
Intermodal_Freight_Rail	IL	Chicago, IL - Willow Springs	Hodgkins
Intermodal_Freight_Rail	WI	Chippewa Falls, WI	Chippewa Falls
Intermodal_Freight_Rail	ОН	Cincinnati, OH - Gest Street	Cincinnati
Intermodal_Freight_Rail	ОН	Cincinnati, OH - Queensgate Yard	Cincinnati
Intermodal_Freight_Rail	ОН	Cincinnati, OH - Sharonville	Sharonville
Intermodal_Freight_Rail	ОН	Cleveland, OH - Collinwood Yard	Cleveland
Intermodal_Freight_Rail	FL	Cocoa, FL	Cocoa
Intermodal_Freight_Rail	ОН	Columbus, OH	Columbus
Intermodal_Freight_Rail	ОН	Columbus, OH - Buckeye Yard	Columbus

		Airport Code/Port	
Facility Type	State	Name/Rail Terminal	City
Intermodal_Freight_Rail	CA	Commerce, CA	Commerce
Intermodal_Freight_Rail	IA	Council Bluffs, IA	Council Bluffs
Intermodal_Freight_Rail	NJ	Croxton, NJ	Jersey City
Intermodal_Freight_Rail	TX	Dallas, TX - Mesquite	Mesquite
Intermodal_Freight_Rail	TX	Dallas, TX - Wilmer (Dallas Intermodal Terminal)	Wilmer
Intermodal_Freight_Rail	IL	Decatur, IL - ADM Intermodal Ramp (Midwest Inland Port)	Decatur
Intermodal_Freight_Rail	CO	Denver, CO	Denver
Intermodal_Freight_Rail	CO	Denver, CO - Irondale	Denver
Intermodal_Freight_Rail	MI	Detroit, MI	Detroit
Intermodal_Freight_Rail	MI	Detroit, MI - Delray	Detroit
Intermodal_Freight_Rail	МІ	Detroit, MI - Detroit Intermodal Terminal	Detroit
Intermodal_Freight_Rail	MI	Detroit, MI - Livernois	Detroit
Intermodal_Freight_Rail	МІ	Detroit, MI - Moterm Intermodal Facility (MOT)	Ferndale
Intermodal_Freight_Rail	TX	Donna, TX - Rio Valley	Donna
Intermodal_Freight_Rail	IL	Dupo, IL - St. Louis	Dupo
Intermodal_Freight_Rail	IL	East St. Louis, IL	East St. Louis
Intermodal_Freight_Rail	TX	El Paso, TX	El Paso
Intermodal_Freight_Rail	NJ	Erail, NJ	Elizabeth
Intermodal_Freight_Rail	GA	Fairburn, GA	Fairburn
Intermodal_Freight_Rail	FL	Fort Pierce, FL	Ft. Pierce
Intermodal_Freight_Rail	КҮ	Georgetown, KY	Georgetown
Intermodal_Freight_Rail	PA	Greencastle, PA - Franklin County Regional Intermodal Facility	Greencastle
Intermodal_Freight_Rail	NC	Greensboro, NC	Greensboro
Intermodal_Freight_Rail	PA	Harrisburg, PA	Harrisburg

Facility Type	State	Airport Code/Port Name/Rail Terminal	City
Intermodal_Freight_Rail	TX	Houston, TX - Englewood (Wallisville Rd)	Houston
Intermodal_Freight_Rail	TX	Houston, TX - Kendleton	Beasley
Intermodal_Freight_Rail	TX	Houston, TX - Pearland	Houston
Intermodal_Freight_Rail	TX	Houston, TX - Settegast (Kirkpatrick, Blvd)	Houston
Intermodal_Freight_Rail	AL	Huntsville, AL	Huntsville
Intermodal_Freight_Rail	IN	Indianapolis, IN	Indianapolis
Intermodal_Freight_Rail	IN	Indianapolis, IN - Plainfield Intermodal Terminal	Avon
Intermodal_Freight_Rail	SC	Inland Port Dillon	Dillon
Intermodal_Freight_Rail	MS	Jackson, MS	Richland
Intermodal_Freight_Rail	FL	Jacksonville, FL	Jacksonville
Intermodal_Freight_Rail	FL	Jacksonville, FL - Fowden Intermodal Terminal	Jacksonville
Intermodal_Freight_Rail	IL	Joliet, IL	Joliet
Intermodal_Freight_Rail	KS	Kansas City - Logistics Park Kansas City (LPKC)	Edgerton
Intermodal_Freight_Rail	МО	Kansas City, MO	Kansas City
Intermodal_Freight_Rail	МО	Kansas City, MO - International Freight Gateway (IFG)	Kansas City
Intermodal_Freight_Rail	TX	Laredo, TX	Laredo
Intermodal_Freight_Rail	NV	Las Vegas, NV	Las Vegas
Intermodal_Freight_Rail	CA	Lathrop, CA	French Camp
Intermodal_Freight_Rail	CA	Los Angeles, CA - City of Industry	City of Industry
Intermodal_Freight_Rail	CA	Los Angeles, CA - East Washington Blvd	City of Commerce
Intermodal_Freight_Rail	КҮ	Louisville, KY	Louisville
Intermodal_Freight_Rail	КУ	Louisville, KY - Appliance Park	Louisville
Intermodal_Freight_Rail	КҮ	Louisville, KY - Buechel	Louisville
		1	

Airport Code/Port				
Facility Type	State	Name/Rail Terminal	City	
Intermodal_Freight_Rail	AR	Marion, AR	Marion	
Intermodal_Freight_Rail	ОН	Marion, OH - Ohio Valley Intermodal Facility	Marion	
Intermodal_Freight_Rail	TN	Memphis, TN	Memphis	
Intermodal_Freight_Rail	TN	Memphis, TN - Rossville	Rossville	
Intermodal_Freight_Rail	FL	Miami, FL	Miami Springs	
Intermodal_Freight_Rail	MN	Minneapolis, MN - Shoreham Yard	Minneapolis	
Intermodal_Freight_Rail	PA	Morrisville, PA	East Langhorne	
Intermodal_Freight_Rail	SC	Mt. Pleasant	North Charleston	
Intermodal_Freight_Rail	TN	Nashville, TN	Nashville	
Intermodal_Freight_Rail	MS	Natchez - Adams County Port	Natchez	
Intermodal_Freight_Rail	LA	New Orleans	Westwego	
Intermodal_Freight_Rail	LA	New Orleans, LA	Avondale	
Intermodal_Freight_Rail	VA	Norfolk, VA - Portlock	Chesapeake	
Intermodal_Freight_Rail	ОН	North Baltimore, OH - Northwest Ohio ICTF	North Baltimore	
Intermodal_Freight_Rail	NE	Omaha, NE	Omaha	
Intermodal_Freight_Rail	AZ	Phoenix, AZ - Glendale	Glendale	
Intermodal_Freight_Rail	PA	Pittsburgh, PA	Wall	
Intermodal_Freight_Rail	PA	Pittsburgh, PA - McKees Rocks	McKees Rocks	
Intermodal_Freight_Rail	MS	Port Bienville	Bay St Louis	
Intermodal_Freight_Rail	FL	Port Everglades	Fort Lauderdale	
Intermodal_Freight_Rail	MS	Port Itawamba	Fulton	
Intermodal_Freight_Rail	TX	Port Lavaca-Port Comfort	Point Comfort	
Intermodal_Freight_Rail	AK	Port of Alaska in Anchorage	Anchorage	
Intermodal_Freight_Rail	MD	Port of Baltimore	Baltimore	
Intermodal_Freight_Rail	TX	Port of Brownsville	Brownsville	
Intermodal_Freight_Rail	LA	Port of Caddo-Bossier	Shreveport	
		I		

		Airport Code/Port	
Facility Type	State	Name/Rail Terminal	City
Intermodal_Freight_Rail	SC	Port of Charleston	Greer
Intermodal_Freight_Rail	MN	Port of Duluth-Superior	Duluth
Intermodal_Freight_Rail	FL	Port of Fernandina	Fernandina Beach
Intermodal_Freight_Rail	TX	Port of Freeport	Freeport
Intermodal_Freight_Rail	MS	Port of Gulfport	Gulfport
Intermodal_Freight_Rail	TX	Port of Houston	Houston
Intermodal_Freight_Rail	TX	Port of Houston	La Porte
Intermodal_Freight_Rail	TX	Port of Houston	Pasadena
Intermodal_Freight_Rail	CA	Port of Hueneme	Port Hueneme
Intermodal_Freight_Rail	FL	Port of Jacksonville	Jacksonville
Intermodal_Freight_Rail	CA	Port of Long Beach	Long Beach
Intermodal_Freight_Rail	CA	Port of Los Angeles	San Pedro
Intermodal_Freight_Rail	CA	Port of Los Angeles	Terminal Island
Intermodal_Freight_Rail	CA	Port of Los Angeles	Wilmington
Intermodal_Freight_Rail	CA	Port of Los Angeles/Long Beach	Long Beach
Intermodal_Freight_Rail	CA	Port of Los Angeles/Long Beach	Los Angeles
Intermodal_Freight_Rail	FL	Port of Miami	Miami
Intermodal_Freight_Rail	AL	Port of Mobile	Mobile
Intermodal_Freight_Rail	LA	Port of New Orleans	Harahan
Intermodal_Freight_Rail	NJ	Port of New York and New Jersey	Kearny
Intermodal_Freight_Rail	NJ	Port of New York and New Jersey	Newark
Intermodal_Freight_Rail	NJ	Port of New York and New Jersey	North Bergen
Intermodal_Freight_Rail	NJ	Port of New York and New Jersey	Port Elizabeth
Intermodal_Freight_Rail	NY	Port of New York and New Jersey	Staten Island
Intermodal_Freight_Rail	NJ	Port of NYNJ	Jersey City
Intermodal_Freight_Rail	NY	Port of NYNJ	Brooklyn

		Airport Code/Port	
Facility Type	State	Name/Rail Terminal	City
Intermodal_Freight_Rail	CA	Port of Oakland	Oakland
Intermodal_Freight_Rail	WA	Port of Olympia	Olympia
Intermodal_Freight_Rail	FL	Port of Palm Beach	Riviera Beach
Intermodal_Freight_Rail	PA	Port of Philadelphia	Philadelphia
Intermodal_Freight_Rail	OR	Port of Portland	Portland
Intermodal_Freight_Rail	GA	Port of Savannah	Garden City
Intermodal_Freight_Rail	WA	Port of Seattle	Seattle
Intermodal_Freight_Rail	WA	Port of Tacoma	Tacoma
Intermodal_Freight_Rail	VA	Port of Virginia	Front Royal
Intermodal_Freight_Rail	VA	Port of Virginia	Norfolk
Intermodal_Freight_Rail	VA	Port of Virginia	Portsmouth
Intermodal_Freight_Rail	VA	Port of Virginia	Richmond
Intermodal_Freight_Rail	TX	Port of West Calhoun	Long Mott
Intermodal_Freight_Rail	NC	Port of Wilmington	Wilmington
Intermodal_Freight_Rail	DE	Port of Wilmington, DE	Wilmington
Intermodal_Freight_Rail	FL	Port Panama City	Panama City
Intermodal_Freight_Rail	FL	Port Tampa Bay	Tampa
		Port Westward Industrial	
Intermodal_Freight_Rail	OR	Park	Clatskanie
Intermodal_Freight_Rail	VA	Portsmouth, VA	Portsmouth
Intermodal_Freight_Rail	GA	Post of Savannah	Savannah
Intermodal_Freight_Rail	PA	Rutherford, PA	Harrisburg
Intermodal_Freight_Rail	UT	Salt Lake City, UT	Salt Lake City
Intermodal_Freight_Rail	TX	San Antonio, TX - SAIT	Von Ormy
Intermodal_Freight_Rail	CA	San Bernardino, CA	San Bernardino
Intermodal_Freight_Rail	NM	Santa Teresa	
Intermodal_Freight_Rail	NM	Santa Teresa, NM	Santa Teresa
		Savannah Gateway	
Intermodal_Freight_Rail	GA	Industrial Hub	Rincon
Intermodal_Freight_Rail	GA	Savannah, GA	Savannah
Intermodal_Freight_Rail	ОН	Sharonville	

		Airport Code/Port	
Facility Type	State	Name/Rail Terminal	City
Intermodal_Freight_Rail	NV	Sparks	
Intermodal_Freight_Rail	NV	Sparks, NV	Sparks
Intermodal_Freight_Rail	WA	Spokane, WA	Spokane
Intermodal_Freight_Rail	MA	Springfield, MA	West Springfield
Intermodal_Freight_Rail	МО	St. Louis, MO	St. Louis
		St. Louis, MO -	
Intermodal_Freight_Rail	МО	Lindenwood	St. Louis
Intermodal_Freight_Rail	MN	St. Paul, MN - Midway	St. Paul
Intermodal_Freight_Rail	MA	Stackbridge, MA	Worcester
Intermodal_Freight_Rail	CA	Stockton, CA	Stockton
Intermodal_Freight_Rail	NY	Syracuse, NY	Syracuse
Intermodal_Freight_Rail	PA	Taylor, PA	Taylor
Intermodal_Freight_Rail	ОН	Toledo, OH	Toledo
Intermodal_Freight_Rail	AZ	Tucson, AZ	Tucson
		Winter Haven, FL -	
		Central Florida	
		Intermodal Logistics	
Intermodal_Freight_Rail	FL	Center (CFILC)	Winter Haven
Intermodal_Freight_Rail	MA	Worcester, MA	Worcester
Intermodal_Freight_Rail	TX	Wylie, TX	Wylie
		Yellow Creek State Inland	
Intermodal_Freight_Rail	MS	Port	luka
		APM Termianls Pacific	
Intermodal_Freight_Rail	CA	(Berths 400-406)	Terminal Island
Intermodal_Freight_Rail	WA	ARGO Yard	Seattle
		Baltimore, MD - Seagirt	
Intermodal_Freight_Rail	MD	Marine Terminal	Baltimore
Intermodal_Freight_Rail	NJ	Balzano Marine Terminal	Camden
Intermodal_Freight_Rail	TX	Barbours Cut Container Terminal	La Porte
mtormodaci roignenat	1/4		201010
Later and All English B. T.		Bayport Container	Barriera
Intermodal_Freight_Rail	CA	Terminal	Pasadena

Facility Type	State	Airport Code/Port Name/Rail Terminal	City
Intermodal_Freight_Rail	CA	Charles P. Howard Terminal	Oakland
Intermodal_Freight_Rail	SC	Charleston, SC	North Charleston
Intermodal_Freight_Rail	GA	Chatham ICTF	Savannah
Intermodal_Freight_Rail	WA	East Sitcum Terminal	Tacoma
Intermodal_Freight_Rail	NJ	Elizabeth Marine Terminal, NJ - ExpressRail (Port Elizabeth)	Port Elizabeth
Intermodal_Freight_Rail	СА	Everport Terminal Services (Berths 226- 236)	Terminal Island
Intermodal_Freight_Rail	CA	Fenix Marine Services (Berths 302-305)	Terminal Island
Intermodal_Freight_Rail	GA	Garden City Marine Terminal	Savannah
Intermodal_Freight_Rail	NJ	GCT Bayonne Terminal, NJ	Jersey City
Intermodal_Freight_Rail	NY	GCT New York, NY - ExpressRail (Staten Island)	Staten Island
Intermodal_Freight_Rail	SC	Hugh K. Leatherman Terminal	North Charleston
Intermodal_Freight_Rail	WA	Husky Terminal	Tacoma
Intermodal_Freight_Rail	TX	Jacintoport Terminal	Houston
Intermodal_Freight_Rail	NJ	Kearny, NJ	Kearny
Intermodal_Freight_Rail	NJ	Little Ferry, NJ	North Bergen
Intermodal_Freight_Rail	CA	Long Beach, CA - ICTF	Long Beach
Intermodal_Freight_Rail	CA	Long Beach, CA - International Transportation Service (ITS/Pier G)	Long Beach
Intermodal_Freight_Rail	CA	Long Beach, CA - Long Beach Container Terminal (LBCT/Pier E)	Long Beach
Intermodal_Freight_Rail	CA	Long Beach, CA - Pacific Container Terminal (PCT/Pier J)	Long Beach

Facility Type	State	Airport Code/Port Name/Rail Terminal	City
Intermodal_Freight_Rail	CA	Long Beach, CA - SSA Terminals (Pier A)	Long Beach
Intermodal_Freight_Rail	CA	Los Angeles, CA - Hobart	Los Angeles
Intermodal_Freight_Rail	CA	Los Angeles, CA - Lamar St (LATC)	Los Angeles
Intermodal_Freight_Rail	CA	Los Angeles, CA - Terminal Island Container Transfer Facility (TICTF)	Terminal Island
Intermodal_Freight_Rail	DE	Marine Terminal	Wilmington
Intermodal_Freight_Rail	GA	Mason ICTF	Garden City
Intermodal_Freight_Rail	CA	Matson Terminal	Oakland
Intermodal_Freight_Rail	NJ	North Bergen, NJ	North Bergen
Intermodal_Freight_Rail	SC	North Charleston Terminal, SC	North Charleston
Intermodal_Freight_Rail	CA	Oakland International Container Terminal (OICT)	Oakland
Intermodal_Freight_Rail	CA	Oakland International Gateway (OIG) - Joint Intermodal Terminal (JIT)	Oakland
Intermodal_Freight_Rail	GA	Ocean Terminal	Savannah
Intermodal_Freight_Rail	PA	Philadelphia, PA - Greenwhich	Philadelphia
Intermodal_Freight_Rail	WA	Pierce County Terminal (PCT)	Tacoma
Intermodal_Freight_Rail	NJ	Port Newark Container Terminal, NJ - ExpressRail (Newark)	Newark
Intermodal_Freight_Rail	OR	Portland, OR - Brooklyn	Portland
Intermodal_Freight_Rail	OR	Portland, OR - Terminal 2 (Guilds Lake)	Portland
Intermodal_Freight_Rail	OR	Portland, OR - Terminal 6	Portland
Intermodal_Freight_Rail	CA	Railport Oakland	Oakland
Intermodal_Freight_Rail	NY	Red Hook Container Terminal	Brooklyn

Facility Type	State	Airport Code/Port Name/Rail Terminal	City
Intermodal_Freight_Rail	VA	Richmond Marine Terminal (RMT)	Richmond
Intermodal_Freight_Rail	NJ	Salem Marine Terminal (SMT)	Salem
Intermodal_Freight_Rail	WA	Seaport	Olympia
Intermodal_Freight_Rail	WA	Seattle International Gateway (SIG)	Seattle
Intermodal_Freight_Rail	WA	Seattle, WA - South Seattle	Seattle
Intermodal_Freight_Rail	WA	Tacoma South Intermodal Yard (TacSIM)	Tacoma
Intermodal_Freight_Rail	WA	Tacoma, WA - North Yard	Tacoma
Intermodal_Freight_Rail	WA	Terminal 115 (T-115)	Seattle
Intermodal_Freight_Rail	WA	Terminal 18 (T-18)	Seattle
Intermodal_Freight_Rail	WA	Terminal 30 (T-30)	Seattle
Intermodal_Freight_Rail	WA	Terminal 5	Seattle
Intermodal_Freight_Rail	CA	Total Terminals International (TTI/Pier T)	Long Beach
Intermodal_Freight_Rail	CA	TraPac Terminal	Oakland
Intermodal_Freight_Rail	SC	Wando Welch Terminal	Mt. Pleasant
Intermodal_Freight_Rail	WA	Washington United Terminals (WUT)	Tacoma
Intermodal_Freight_Rail	CA	West Basin Container Terminal (WBCT) - China Shipping Holding (Berths 100-109)	San Pedro
Intermodal_Freight_Rail	CA	West Basin Container Terminal (WBCT) - Everglades Company Terminal (Berths 120- 126)	San Pedro
Intermodal_Freight_Rail	WA	West Sitcum Terminal	Tacoma
Intermodal_Freight_Rail	CA	Wilmington, CA - TraPac Intermodal Container Transfer Facility	Wilmington
Intermodal_Freight_Rail	СА	Yusen Terminals (Berths 212-225)	Terminal Island

Facility Type	State	Airport Code/Port Name/Rail Terminal	City
Principal Port	NY	Albany, NY - Mechanicville	Mechanicville
Principal Port	NM	Albuquerque, NM	Albuquerque
Principal Port	TX	Alliance, TX	Haslet
Principal Port	GA	Appalachian Regional Port (Inland Port)	Crandall
Principal Port	WI	Arcadia, WI	Arcadia
Principal Port	GA	Atlanta, GA - Austell	Austell
Principal Port	GA	Atlanta, GA - Hulsey	Atlanta
Principal Port	GA	Atlanta, GA - Inman	Atlanta
Principal Port	MA	Ayer, MA	Ayer
Principal Port	MD	Baltimore, MD	Baltimore
Principal Port	AL	Bessemer, AL - Central Alabama ICTF (CAICTF)	North Bessemer
Principal Port	PA	Bethlehem, PA	Bethlehem
Principal Port	AL	Birmingham, AL	McCalla
Principal Port	IL	Blue Island, IL	Blue Island
Principal Port	NY	Buffalo, NY	Blasdell
Principal Port	NY	Buffalo, NY	Buffalo
Principal Port	IA	Butler Intermodal Terminal	Shell Rock
Principal Port	NJ	Camden Gloucester	Camden
Principal Port	NJ	Camden Gloucester	Salam
Principal Port	NJ	Camden Gloucester	Salem
Principal Port	PA	Chambersburg, PA	Chambersburg
Principal Port	NC	Charlotte Inland Port (CIP)	Charlotte
Principal Port	NC	Charlotte, NC	Charlotte
Principal Port	IL	Chicago, IL - Dolton (Yard Center)	Dolton
Principal Port	IL	Chicago, IL - Northlake (Global II)	Northlake
Principal Port	IL	Chicago, IL - 59th Street	Chicago

Facility Type	State	Airport Code/Port Name/Rail Terminal	City
Principal Port	IL	Chicago, IL - Bedford Park	Bedford Park
Principal Port	IL	Chicago, IL - 14th Street (Global I)	Chicago
Principal Port	IL	Chicago, IL - 47th Street	Chicago
Principal Port	IL	Chicago, IL - 63rd Street	Chicago
Principal Port	IL	Chicago, IL - Calumet	Chicago
Principal Port	IL	Chicago, IL - Cicero	Cicero
Principal Port	IL	Chicago, IL - Corwith	Chicago
Principal Port	IL	Chicago, IL - Franklin Park (Bensenville Intermodal Terminal)	Franklin Park
Principal Port	IL	Chicago, IL - Harvey (Gateway)	Harvey
Principal Port	IL	Chicago, IL - Joliet (Global IV)	Joliet
Principal Port	IL	Chicago, IL - Landers	Chicago
Principal Port	IL	Chicago, IL - Logistics Park Chicago (LPC)	Elwood
Principal Port	IL	Chicago, IL - Rochelle (Global III)	Rochelle
Principal Port	IL	Chicago, IL - Schiller Park	Schiller Park
Principal Port	IL	Chicago, IL - Willow Springs	Hodgkins
Principal Port	WI	Chippewa Falls, WI	Chippewa Falls
Principal Port	ОН	Cincinnati, OH - Gest Street	Cincinnati
Principal Port	ОН	Cincinnati, OH - Queensgate Yard	Cincinnati
Principal Port	ОН	Cincinnati, OH - Sharonville	Sharonville
Principal Port	ОН	Cleveland, OH - Collinwood Yard	Cleveland
Principal Port	FL	Cocoa, FL	Cocoa
Principal Port	ОН	Columbus, OH	Columbus

Facility Type	State	Airport Code/Port Name/Rail Terminal	City
Principal Port	ОН	Columbus, OH - Buckeye Yard	Columbus
Principal Port	CA	Commerce, CA	Commerce
Principal Port	IA	Council Bluffs, IA	Council Bluffs
Principal Port	NJ	Croxton, NJ	Jersey City
Principal Port	TX	Dallas, TX - Mesquite	Mesquite
Principal Port	TX	Dallas, TX - Wilmer (Dallas Intermodal Terminal)	Wilmer
		Decatur, IL - ADM Intermodal Ramp	
Principal Port	IL	(Midwest Inland Port)	Decatur
Principal Port	СО	Denver, CO	Denver
Principal Port	СО	Denver, CO - Irondale	Denver
Principal Port	MI	Detroit, MI	Detroit
Principal Port	MI	Detroit, MI - Delray	Detroit
Principal Port	MI	Detroit, MI - Detroit Intermodal Terminal	Detroit
Principal Port	MI	Detroit, MI - Livernois	Detroit
Principal Port	MI	Detroit, MI - Moterm Intermodal Facility (MOT)	Ferndale
Principal Port	TX	Donna, TX - Rio Valley	Donna
Principal Port	IL	Dupo, IL - St. Louis	Dupo
Principal Port	IL	East St. Louis, IL	East St. Louis
Principal Port	TX	El Paso, TX	El Paso
Principal Port	NJ	Erail, NJ	Elizabeth
Principal Port	GA	Fairburn, GA	Fairburn
Principal Port	FL	Fort Pierce, FL	Ft. Pierce
Principal Port	LA	General Cargo Dock	Shreveport
Principal Port	KY	Georgetown, KY	Georgetown
Principal Port	PA	Greencastle, PA - Franklin County Regional Intermodal Facility	Greencastle

Facility Type	State	Airport Code/Port Name/Rail Terminal	City
Principal Port	NC	Greensboro, NC	Greensboro
Principal Port	PA	Harrisburg, PA	Harrisburg
Principal Port	TX	Houston, TX - Englewood (Wallisville Rd)	Houston
Principal Port	TX	Houston, TX - Kendleton	Beasley
Principal Port	TX	Houston, TX - Pearland	Houston
Principal Port	TX	Houston, TX - Settegast (Kirkpatrick, Blvd)	Houston
Principal Port	AL	Huntsville, AL	Huntsville
Principal Port	IN	Indianapolis, IN	Indianapolis
Principal Port	IN	Indianapolis, IN - Plainfield Intermodal Terminal	Avon
Principal Port	SC	Inland Port Dillon	Dillon
Principal Port	MS	Jackson, MS	Richland
Principal Port	FL	Jacksonville, FL	Jacksonville
Principal Port	FL	Jacksonville, FL - Fowden Intermodal Terminal	Jacksonville
Principal Port	IL	Joliet, IL	Joliet
Principal Port	KS	Kansas City - Logistics Park Kansas City (LPKC)	Edgerton
Principal Port	МО	Kansas City, MO	Kansas City
Principal Port	МО	Kansas City, MO - International Freight Gateway (IFG)	Kansas City
Principal Port	TX	Laredo, TX	Laredo
Principal Port	NV	Las Vegas, NV	Las Vegas
Principal Port	CA	Lathrop, CA	French Camp
Principal Port	NJ	Little Ferry, NJ	North Bergen
Principal Port	CA	Los Angeles, CA - City of Industry	City of Industry
Principal Port	CA	Los Angeles, CA - East Washington Blvd	City of Commerce
Principal Port	КҮ	Louisville, KY	Louisville

Airport Code/Port				
Facility Type	State	Name/Rail Terminal	City	
Principal Port	КҮ	Louisville, KY - Appliance Park	Louisville	
Principal Port	KY	Louisville, KY - Buechel	Louisville	
Principal Port	AR	Marion, AR	Marion	
Principal Port	ОН	Marion, OH - Ohio Valley Intermodal Facility	Marion	
Principal Port	TN	Memphis, TN	Memphis	
Principal Port	TN	Memphis, TN - Rossville	Rossville	
Principal Port	FL	Miami, FL	Miami Springs	
Principal Port	MN	Minneapolis, MN - Shoreham Yard	Minneapolis	
Principal Port	PA	Morrisville, PA	East Langhorne	
Principal Port	TN	Nashville, TN	Nashville	
Principal Port	MS	Natchez - Adams County Port	Natchez	
Principal Port	LA	New Orleans, LA	Avondale	
Principal Port	LA	New Orleans, LA	New Orleans	
Principal Port	LA	New Orleans, LA	Westwego	
Principal Port	VA	Norfolk, VA - Portlock	Chesapeake	
Principal Port	ОН	North Baltimore, OH - Northwest Ohio ICTF	North Baltimore	
Principal Port	NJ	North Bergen		
Principal Port	NE	Omaha, NE	Omaha	
Principal Port	AZ	Phoenix, AZ - Glendale	Glendale	
Principal Port	PA	Pittsburgh, PA	Wall	
Principal Port	PA	Pittsburgh, PA - McKees Rocks	McKees Rocks	
Principal Port	MS	Port Bienville	Bay St Louis	
Principal Port	FL	Port Canaveral	Port Canaveral	
Principal Port	FL	Port Everglades	Fort Lauderdale	
Principal Port	TX	Port Freeport	Freeport	
Principal Port	MS	Port Itawamba	Fulton	
		1		

Facility Type	State	Airport Code/Port Name/Rail Terminal	City
Principal Port	TX	Port Lavaca-Port Comfort	Point Comfort
Principal Port	AK	Port of Alaska in Anchorage	Anchorage
Principal Port	MD	Port of Baltimore	Baltimore
Principal Port	TX	Port of Beaumont	Beaumont
Principal Port	MA	Port of Boston	Charlestown
Principal Port	TX	Port of Brownsville	Brownsville
Principal Port	GA	Port of Brunswick	Brunswick
Principal Port	LA	Port of Caddo-Bossier	Shreveport
Principal Port	SC	Port of Charleston	Charleston
Principal Port	SC	Port of Charleston	Greer
Principal Port	SC	Port of Charleston	Mt. Pleasant
Principal Port	SC	Port of Charleston	North Charleston
Principal Port	TX	Port of Corpus Christi	Corpus Christi
Principal Port	MN	Port of Duluth-Superior	Duluth
Principal Port	FL	Port of Fernandina	Fernandina Beach
Principal Port	TX	Port of Freeport	Freeport
Principal Port	TX	Port of Galveston	Galveston
Principal Port	WA	Port of Grays Harbor	Aberdeen
Principal Port	MS	Port of Gulfport	Gulfport
Principal Port	Н	Port of Hawaii	Honolulu
Principal Port	Н	Port of Hawaii	Kahului
Principal Port	TX	Port of Houston	Houston
Principal Port	TX	Port of Houston	La Porte
Principal Port	TX	Port of Houston	Pasadena
Principal Port	CA	Port of Hueneme	Port Hueneme
Principal Port	FL	Port of Jacksonville	Jacksonville
Principal Port	CA	Port of Long Beach	Long Beach
Principal Port	CA	Port of Los Angeles	San Pedro
Principal Port	CA	Port of Los Angeles	Terminal Island

		Airport Code/Port	
Facility Type	State	Name/Rail Terminal	City
Principal Port	CA	Port of Los Angeles	Wilmington
		Port of Los Angeles/Long	
Principal Port	CA	Beach	Long Beach
		Port of Los Angeles/Long	
Principal Port	CA	Beach	Los Angeles
Principal Port	FL	Port of Miami	Miami
Principal Port	AL	Port of Mobile	Mobile
		Port of Morehead City	
Principal Port	NC	(NC)	Morehead City
Principal Port	LA	Port of New Orleans	Harahan
Principal Port	LA	Port of New Orleans	New Orleans
		Port of New York and	
Principal Port	NJ	New Jersey	Jersey City
		Port of New York and	
Principal Port	NJ	New Jersey	Kearny
		Port of New York and	
Principal Port	NJ	New Jersey	Newark
		Port of New York and	
Principal Port	NJ	New Jersey	North Bergen
		Port of New York and	
Principal Port	NJ	New Jersey	Port Elizabeth
		Port of New York and	
Principal Port	NJ	New Jersey	Port Newark
		Port of New York and	
Principal Port	NY	New Jersey	Staten Island
Principal Port	NJ	Port of NYNJ	Jersey City
Principal Port	NY	Port of NYNJ	Brooklyn
Principal Port	CA	Port of Oakland	Oakland
Principal Port	WA	Port of Olympia	Olympia
Principal Port	FL	Port of Palm Beach	Riviera Beach
Principal Port	PA	Port of Philadelphia	Philadelphia
Principal Port	TX	Port of Port Arthur	Port Arthur
Principal Port	OR	Port of Portland	Portland
Principal Port	OR	Port of Portland, OR	Portland

Facility Type	State	Airport Code/Port Name/Rail Terminal	City
Principal Port	RI	Port of Providence	Providence
Principal Port	CA	Port of Richmond, CA	Richmond
Principal Port	CA	Port of San Diego	National City
Principal Port	CA	Port of San Francisco	San Francisco
Principal Port	GA	Port of Savannah	Garden City
Principal Port	GA	Port of Savannah	Savannah
Principal Port	WA	Port of Seattle	Seattle
Principal Port	WA	Port of Tacoma	Tacoma
Principal Port	WA	Port of Vancouver, WA	Vancouver
Principal Port	VA	Port of Virginia	Front Royal
Principal Port	VA	Port of Virginia	Newport News
Principal Port	VA	Port of Virginia	Norfolk
Principal Port	VA	Port of Virginia	Portsmouth
Principal Port	VA	Port of Virginia	Richmond
Principal Port	TX	Port of West Calhoun	Long Mott
Principal Port	NC	Port of Wilmington	Wilmington
Principal Port	DE	Port of Wilmington, DE	Wilmington
Principal Port	NC	Port of Wilmington, NC	Wilmington
Principal Port	FL	Port Panama City	Panama City
Principal Port	FL	Port Tampa Bay	Tampa
Principal Port	OR	Port Westward Industrial Park	Clatskanie
Principal Port	VA	Portsmouth, VA	Portsmouth
Principal Port	GA	Post of Savannah	Savannah
Principal Port	PA	Rutherford, PA	Harrisburg
Principal Port	UT	Salt Lake City, UT	Salt Lake City
Principal Port	TX	San Antonio, TX - SAIT	Von Ormy
Principal Port	CA	San Bernardino, CA	San Bernardino
Principal Port	NM	Santa Teresa, NM	Santa Teresa
Principal Port	GA	Savannah Gateway Industrial Hub	Rincon

Facility Type	State	Airport Code/Port Name/Rail Terminal	City
Principal Port	GA	Savannah, GA	Savannah
Principal Port	NV	Sparks, NV	Sparks
Principal Port	WA	Spokane, WA	Spokane
Principal Port	MA	Springfield, MA	West Springfield
Principal Port	MO	St. Louis, MO	St. Louis
Principal Port	МО	St. Louis, MO - Lindenwood	St. Louis
Principal Port	MN	St. Paul, MN - Midway	St. Paul
Principal Port	MA	Stackbridge, MA	Worcester
Principal Port	CA	Stockton, CA	Stockton
Principal Port	NY	Syracuse, NY	Syracuse
Principal Port	PA	Taylor, PA	Taylor
Principal Port	ОН	Toledo, OH	Toledo
Principal Port	AZ	Tucson, AZ	Tucson
Principal Port	MA	West Springfield	
Principal Port	FL	Winter Haven, FL - Central Florida Intermodal Logistics Center (CFILC)	Winter Haven
Principal Port	MA	Worcester, MA	Worcester
Principal Port	TX	Wylie, TX	Wylie
Principal Port	MS	Yellow Creek State Inland Port	luka
Principal Port	MA	Boston, MA	Boston
Principal Port	ОН	Cincinnati-Northern KY, Ports of	Cincinnati
Principal Port	ОН	Cleveland-Cuyahoga Port, OH	Cleveland
Principal Port	MN	Duluth-Superior, MN and WI	Duluth
Principal Port	IL	E Iowa and W Illinois, IA	Rock Island
Principal Port	wv	Huntington-Tristate, KY, OH, WV	Huntington

		Airport Code/Port	
Facility Type	State	Name/Rail Terminal	City
Truck Stop/Parking	AL	Grand Bay Welcome Center/I-10 EB/0.485	Grand Bay
Truck Stop/Parking	FL	NHS Rest Stop or Truck Facility 46/I-95S/106	Palm City
Truck Stop/Parking	FL	Okahumpka Service Plaza/Florida's Turnpike/299	Wildwood
Truck Stop/Parking	GA	Georgia Weigh Station Region 2 South(Franklin)/I- 85S/170	Carnesville
Truck Stop/Parking	GA	Georgia Weigh Station Region 2 North (Franklin)/I-85N/171	Carnesville
Truck Stop/Parking	IN	Greenfield Rest Area Eastbound (I-70E, MM 107)/I-70E/107	Greenfield
Truck Stop/Parking	IN	Greenfield Rest Area Westbound (I-70W, MM 107)/I-70W/107	Greenfield
Truck Stop/Parking	IN	Centerville Welcome Center Westbound (I- 70W, MM 143)/I- 70W/143	Centerville
Truck Stop/Parking	IN	Pipe Creek Rest Area Northbound (I-69N, MM251)/I-69N/251	NA
Truck Stop/Parking	IN	Pipe Creek Rest Area Southbound (I-69S, MM251)/I-69S/251	NA
Truck Stop/Parking	IN	Auburn Rest Area Northbound (I-69N, MM 325)/I-69N/325	Auburn
Truck Stop/Parking	KY	I-65 North Hart County Rest Area/I-65N/60	NA
Truck Stop/Parking	KY	I-65 South Hart County Rest Area/I-65S/60	NA
Truck Stop/Parking	ME	NHS Rest Stop or Truck Facility 9/I-95 N/NA	Kittery
Truck Stop/Parking	МО	Conway EB (WC)/I- 44E/109	Conway

		Airport Code/Port	
Facility Type	State	Name/Rail Terminal	City
Truck Stop/Parking	МО	Conway WB (WC)/I- 44W/109	Conway
Truck Stop/Parking	NJ	Molly Pitcher/I-95 SB/71.7	Cranbury
Truck Stop/Parking	NJ	Vince Lombardi/I-95 NB/SB/MP 115.9	Ridgefield
Truck Stop/Parking	ОН	Ohio Turnpike Plaza/I- 80E/I-90E/NA	Freedom
Truck Stop/Parking	ОН	Ohio Turnpike Plaza/I- 80W/I-90W/NA	Freedom
Truck Stop/Parking	ОН	Ohio Turnpike Plaza/I- 80E/I-90E/NA	Broadway Heights
Truck Stop/Parking	ОН	Ohio Turnpike Plaza/I- 80W-90W/NA	Broadway Heights
Truck Stop/Parking	ОН	Ohio Turnpike Plaza/I- 80W-90W/NA	Amherst
Truck Stop/Parking	ОН	Ohio Turnpike Plaza/I- 80E/I-90E/NA	Amherst
Truck Stop/Parking	ОН	Ohio Turnpike Plaza/I- 80E/I-90E/MP 21	West Unity
Truck Stop/Parking	ОН	Ohio Turnpike Plaza/I- 80W-90W/MP 21	West Unity
Truck Stop/Parking	PA	NHS Rest Stop or Truck Facility 64/I-76 E - PTC Mainline/MP 112.3	Somerset Twp
Truck Stop/Parking	PA	NHS Rest Stop or Truck Facility 58/I-70 & I-76 W - PTC Mainline/MP 112.3	Somerset Twp
Truck Stop/Parking	PA	NHS Rest Stop or Truck Facility 56/I-70 & I-76 W - PTC Mainline/MP 77.6	Hempfield Twp
Truck Stop/Parking	PA	NHS Rest Stop or Truck Facility 49/I-476 N & S - PTC NE Ext./MP 55.9	Upper & Lower Macungie Twp
Truck Stop/Parking	PA	NHS Rest Stop or Truck Facility 52/I-476 N & S - PTC NE Ext./MP 86.1	Penn Forest Twp
Truck Stop/Parking	wv	Morton Travel Plaza/I- 77/MP 18	Summersville

Facility Type	State	Airport Code/Port Name/Rail Terminal	City
Truck Stop/Parking	WV	Tamarack/I77/MP 45	Beckley
Truck Stop/Parking	WY	Fort Bridger Truck parking area/I-80/MM 34	NA
Truck Stop/Parking	OK	EZ Go WB EB/I-44 EB WB	
Truck Stop/Parking	ОН	Ohio Turnpike Mahoning Valley Service Plaza/I- 76W	
Truck Stop/Parking	ОН	Ohio Turnpike Glacier Hills Service Plaza/I-76E	
Truck Stop/Parking	KS	Lawrence Service Area/I- 70 EB & WB	
Truck Stop/Parking	IN	Truck parking Rest Area/I- 90WB	
Truck Stop/Parking	IN	Truck parking Rest Area/I- 90EB	
Truck Stop/Parking	IN	Truck parking Rest Area/I- 90EB	
Truck Stop/Parking	IN	Truck parking Rest Area/I- 90WB	
Truck Stop/Parking	AR	Love's Travel Stop, 116 Ron Harrod Rd	Prescott
Truck Stop/Parking	CA	Love's Travel Stop, 2700 S. Blackstone St.	Tulare
Truck Stop/Parking	СО	Love's Travel Stop, 1191 S. 1st Street	Bennett
Truck Stop/Parking	FL	Love's Travel Stop, 1800 Highway 559	Auburndale
Truck Stop/Parking	IA	Love's Travel Stop, 11820 Hickman Road	Clive
Truck Stop/Parking	IL	Love's Travel Stop, 203 N Haughton Hwy	Greenup
Truck Stop/Parking	IL	Love's Travel Stop, 201 Love's Crossing	Hampshire
Truck Stop/Parking	IN	Love's Travel Stop, 3150 Grant St	Gary
Truck Stop/Parking	IN	Love's Travel Stop, 13615 Blue Lick Rd.	Memphis

Facility Type	State	Airport Code/Port Name/Rail Terminal	City
Truck Stop/Parking	KY	Love's Travel Stop, 4000 L&N Turnpike	Horse Cave
Truck Stop/Parking	LA	Love's Travel Stop, 9600 Highway 80 W	Greenwood
Truck Stop/Parking	NM	Love's Travel Stop, 1900 Mountain Rd.	Tucumcari
Truck Stop/Parking	TN	Love's Travel Stop, 260 TVA Road,	Jasper
Truck Stop/Parking	TX	Love's Travel Stop, 1703 I-10	Baytown
Truck Stop/Parking	TX	Love's Travel Stop, 210 Patton St.	Houston
Truck Stop/Parking	TX	Love's Travel Stop, 1901 W. I-20	Odessa
Truck Stop/Parking	TX	Love's Travel Stop, 1610 Cotton Gin Rd	Troy
Truck Stop/Parking	ОН	Pilot Travel Center, 2246 OH-45	Austinburg
Truck Stop/Parking	ОН	Pilot Travel Center, 1150 North Canfield-Niles Road	Austintown
Truck Stop/Parking	ОН	Pilot Travel Center, 6830 Franklin-Lebanon Road	Franklin
Truck Stop/Parking	ОН	Pilot Travel Center, 8924 Lake Road	Seville
Truck Stop/Parking	МІ	Pilot Travel Center, 6158 US-223	Ottawa Lake
Truck Stop/Parking	IN	Pilot Travel Center, 2640 North 600 West	Greenfield
Truck Stop/Parking	WI	Pilot Travel Center, 2031 West Ryan Road	Oak Creek
Truck Stop/Parking	IA	Pilot Travel Center, 3500 North Plainview Road	Walcott
Truck Stop/Parking	МО	Pilot Travel Center, 1701 Ashley Road	Boonville
Truck Stop/Parking	КУ	Pilot Travel Center, 8190 Pembroke-Oak Grove Road	Oak Grove

Facility Type	State	Airport Code/Port Name/Rail Terminal	City
Truck Stop/Parking	КҮ	Pilot Travel Center, 489 Pendleton Road	Sulphur
Truck Stop/Parking	TN	Pilot Travel Center, 15559 Highway 13 South	Hurricane Mills
Truck Stop/Parking	LA	Pilot Dealer, 4301 South Main Street	Laplace
Truck Stop/Parking	GA	Pilot Travel Center, 4431 Union Road	Tifton
Truck Stop/Parking	СТ	Pilot Travel Center, 433 Old Gate Lane	Milford
Truck Stop/Parking	GA	Pilot Travel Center, 2965 Highway 247C	Byron
Truck Stop/Parking	IN	Pilot Travel Center, 2501 Burr Street	Gary
Truck Stop/Parking	NM	Flying J, 1 Giant Crossing Po Box 960	Jamestown
Truck Stop/Parking	IL	Pilot Travel Center, 699 State Route 203	East St. Louis
Truck Stop/Parking	КУ	Pilot Travel Center, 110 Triport Road	Georgetown
Truck Stop/Parking	IA	Pilot Travel Center, 11957 Douglas Avenue	Des Moines
Truck Stop/Parking	CA	Pilot Travel Center, 8701 Highway 395	Hesperia
Truck Stop/Parking	TN	Pilot Travel Center, 921 Murfreesboro Rd	Lebanon
Truck Stop/Parking	GA	Pilot Travel Center, 319 Deer Head Cove Road	Rising Fawn
Truck Stop/Parking	AR	Pilot Travel Center, 1100 Martin Luther King Boulevard	West Memphis
Truck Stop/Parking	TX	Pilot Travel Center, 8055 South I-35	Robinson
Truck Stop/Parking	TX	Pilot Travel Center, 8787 South Lancaster Road	Dallas
Truck Stop/Parking	TX	Pilot Travel Center, 2400 Alliance Gateway Fwy.	Fort Worth

Facility Type	State	Airport Code/Port Name/Rail Terminal	City
Truck Stop/Parking	KY	Pilot Travel Center, 2940 Scottsville Road	Franklin
Truck Stop/Parking	AZ	Pilot Travel Center, 619 South Sunshine Boulevard	Eloy
Truck Stop/Parking	AZ	Pilot Travel Center, 900 North 99Th Avenue	Avondale
Truck Stop/Parking	PA	Flying J, 2210 Camp Swatara Road	Frystown
Truck Stop/Parking	PA	Pilot Dealer, 482 Suedberg Road	Pine Grove
Truck Stop/Parking	NC	Flying J US Dealer, 125 Plaza Lane	Mount Airy
Truck Stop/Parking	GA	Pilot Travel Center, 491 St. Mary's Road	St. Mary's
Truck Stop/Parking	AL	Flying J, 6098 Macashan Dr	Mccalla
Truck Stop/Parking	AL	Flying J, 224 Daniel Payne Drive	Birmingham
Truck Stop/Parking	AL	Flying J, 2190 Ross Clark Circle	Dothan
Truck Stop/Parking	AL	Flying J, 900 Tyson Road	Hope Hull
Truck Stop/Parking	AR	Flying J, 42 Bradley Cove Road	Russellville
Truck Stop/Parking	AR	Flying J, 3400 Service Loop Road	West Memphis
Truck Stop/Parking	AZ	Flying J, 14190 Flying J" Rd. Box 801"	Ehrenberg
Truck Stop/Parking	AZ	Flying J, 16189 S Sunshine Blvd	Eloy
Truck Stop/Parking	AZ	Flying J, 6700 West Latham Street	Phoenix
Truck Stop/Parking	CA	Flying J, 17047 Zachary Ave	Bakersfield
Truck Stop/Parking	CA	Flying J, 2611 Fisher Blvd.	Barstow
Truck Stop/Parking	CA	Flying J, 42810 Frazier Mountain Park Rd	Lebec

		Airport Code/Port	
Facility Type	State	Name/Rail Terminal	City
Truck Stop/Parking	CA	Flying J, 15100 North Thornton Rd	Lodi
Truck Stop/Parking	CA	Flying J, 1501 North Jack Tone Road	Ripon
Truck Stop/Parking	СО	Flying J, 16751 East 32nd Ave	Aurora
Truck Stop/Parking	СО	Flying J, 2495 Williams Ave	Limon
Truck Stop/Parking	FL	Flying J, 100 North Kings Hwy	Fort Pierce
Truck Stop/Parking	FL	Flying J, 32670 Blue Star Hwy	Midway
Truck Stop/Parking	FL	Flying J, 29933 State Road 52	Dade City
Truck Stop/Parking	FL	Flying J, 950 State Road 206 West	St. Augustine
Truck Stop/Parking	GA	Flying J, 2990 US Hwy 17 South	Brunswick
Truck Stop/Parking	GA	Flying J, 10226 Old Federal Road	Carnesville
Truck Stop/Parking	GA	Flying J, 1125 Bucksnort Road	Jackson
Truck Stop/Parking	GA	Flying J, 7001 Lake Park Bellville Road	Lake Park
Truck Stop/Parking	GA	Flying J, 288 Resaca Beach Blvd	Resaca
Truck Stop/Parking	GA	Flying J, 3600 Highway 77 South	Union Point
Truck Stop/Parking	GA	Flying J, 650 Carrollton Street	Temple
Truck Stop/Parking	IA	Flying J, 8200 N.W. Blvd.	Davenport
Truck Stop/Parking	IL	Flying J, 140 Racehorse Dr.	Alorton
Truck Stop/Parking	IL	Flying J, 1701 W Evergreen Avenue	Effingham
Truck Stop/Parking	IL	Flying J, 343 Civic Road	LaSalle

Facility Type	State	Airport Code/Port Name/Rail Terminal	City
Truck Stop/Parking	IL	Flying J, 1310 East Chain of Rocks Road	Pontoon Beach
Truck Stop/Parking	IL	Flying J, 16049 Willowbrook Road	South Beloit
Truck Stop/Parking	IN	Flying J, 1401 Ripley Street	Lake Station
Truck Stop/Parking	IN	Flying J, 520 South State Road 39	Lebanon
Truck Stop/Parking	IN	Flying J, 3231 East 181st Avenue	Hebron
Truck Stop/Parking	IN	Flying J, 5300 South State Rte. 3	Spiceland
Truck Stop/Parking	IN	Flying J, 82 White Street	Whiteland
Truck Stop/Parking	KY	Flying J, 15236 State Route 180	Catlettsburg
Truck Stop/Parking	КУ	Flying J, 4380 Nashville Road	Franklin
Truck Stop/Parking	КҮ	Flying J, 13019 Walton Verona Rd	Walton
Truck Stop/Parking	LA	Flying J, 9510 Greenwood Road	Greenwood
Truck Stop/Parking	MO	Flying J, 11570 Hwy Ff	Joplin
Truck Stop/Parking	MO	Flying J, 703 State Hwy 80	Matthews
Truck Stop/Parking	MO	Flying J, 700 J Hwy	Peculiar
Truck Stop/Parking	МО	Flying J, 825 North Loop Road	Sullivan
Truck Stop/Parking	МО	Flying J, 1 Campbranch Rd	Warrenton
Truck Stop/Parking	MS	Flying J, 9351 Canal Road	Gulfport
Truck Stop/Parking	MS	Flying J, 685 Highway 80 East	Pearl
Truck Stop/Parking	NC	Flying J, 1043 Jimmie Kerr Rd	Graham
Truck Stop/Parking	NC	Flying J, 1800 Princeton- Kenly Road	Kenly

Facility Type	State	Airport Code/Port Name/Rail Terminal	City
Truck Stop/Parking	ND	Flying J, 3150 39th St SW Suite A	Fargo
Truck Stop/Parking	NE	Flying J, 15010 South State Hwy 31	Gretna
Truck Stop/Parking	NJ	Flying J, 326 Slapes Corner	Carneys Point
Truck Stop/Parking	NM	Flying J, 9911 Avalon Road Nw	Albuquerque
Truck Stop/Parking	NM	Flying J, 11 Old Hwy 70	Lordsburg
Truck Stop/Parking	NV	Flying J, 156 Hwy 93 South	Wells
Truck Stop/Parking	NY	Flying J, 8484 Allegheny Road	Pembroke
Truck Stop/Parking	ОН	Flying J, 2349 Center Road	Austinburg
Truck Stop/Parking	ОН	Flying J, 420 East Main Street	Beaverdam
Truck Stop/Parking	ОН	Flying J, 7735 East State Rt 37	Berkshire
Truck Stop/Parking	ОН	Flying J, 2226 North Main Street	Hubbard
Truck Stop/Parking	ОН	Flying J, 9935 Sr 41	Jeffersonville
Truck Stop/Parking	ОН	Flying J, 10480 Baltimore	Millersport
Truck Stop/Parking	ОН	Flying J, 26415 Warns Road	Lake Township
Truck Stop/Parking	ОК	Flying J, 1255 Gentry	Checotah
Truck Stop/Parking	ОК	Flying J, 701 South Morgan Road	Oklahoma City
Truck Stop/Parking	ОК	Flying J, 2400 So 4th Route	Sayre
Truck Stop/Parking	PA	Flying J, 1501 Harrisburg Pike	Carlisle
Truck Stop/Parking	PA	Flying J, 5609 Nittany Valley Drive	Mill Hall
Truck Stop/Parking	SC	Flying J, 1011 North Mountain St	Blacksburg

		Airport Code/Port	
Facility Type	State	Name/Rail Terminal	City
		Flying J, 5901 Fairfield	
Truck Stop/Parking	SC	Road	Columbia
		Flying J, 111 Mill Branch	
Truck Stop/Parking	SC	Road	Latta
		Flying J, 5201 Granite	
Truck Stop/Parking	SD	Lane	Sioux Falls
		Flying J, 1420 Hwy 96	
Truck Stop/Parking	TN	North	Fairview
Truck Stop/Parking	TN	Flying J, 800 Watt Road	Knoxville
		Flying J, 9601 I-40 E Exit	
Truck Stop/Parking	TX	76	Amarillo
		Flying J, 3001 Mountain	
Truck Stop/Parking	TX	Pass Blvd	Anthony
		Flying J, 1876 East	
Truck Stop/Parking	TX	Freeway	Baytown
		Flying J, 7425 Bonnie	
Truck Stop/Parking	TX	View Road	Dallas
		Flying J, 1305 East Monte	
Truck Stop/Parking	TX	Cristo Road	Edinburg
		Flying J, 15919 North	
Truck Stop/Parking	TX	Freeway	Houston
		Flying J, 1011 Beltway	
Truck Stop/Parking	TX	Parkway	Laredo
Truck Stop/Parking	TX	Flying J, 23412 Hwy 242	New Caney
Truck Stop/Parking	TX	Flying J, 7112 I-10 West	Orange
Truck Stop/Parking	TX	Flying J, 100 E Pinehurst	Pecos
Truck Stop/Parking	TX	Flying J, I-20 Exit 277 101 N FM 707	Tye
		Flying L 0400 Ca Navy	,
Truck Stop/Parking	TX	Flying J, 2409 So New Road	Waco
Truck Stop/Parking	VA	Flying J, 24279 Rogers Clark Blvd.	Carmel Church
Truck Stop/Parking	VA	Flying J, 139 Factory Outlet Drive	Fort Chiswell
1 - 0			
Truck Stop/Parking	VA	Flying J, 3249 Chapman Road	Wytheville
rruck Stop/Parking	VA	Koad	vvytheville

Facility Type	State	Airport Code/Port Name/Rail Terminal	City
Truck Stop/Parking	WI	Flying J, 780 State Hwy 54	Black River Falls
Truck Stop/Parking	WY	Flying J, 2250 Etchepare Drive	Cheyenne
Truck Stop/Parking	WY	Flying J, I-80 Johnson Road	Rawlins
Truck Stop/Parking	MD	Flying J, 1 Center Drive	Northeast
Truck Stop/Parking	MD	Flying J, 221 Belle Hill Road	Elkton
Truck Stop/Parking	VA	Flying J, 23866 Rogers Clark Blvd.	Ruther Glen
Truck Stop/Parking	CA	Pilot Dealer, 2828 El Centro Road	Sacramento
Truck Stop/Parking	IN	Pilot Dealer, 3037 Goshen Road	Fort Wayne
Truck Stop/Parking	IL	Flying J US Dealer, 101 South 45th Street	Mt. Vernon
Truck Stop/Parking	IA	Pilot Dealer, 7005 North Chestnut Street	Avoca
Truck Stop/Parking	MI	Flying J, 21055 West Road	Woodhaven
Truck Stop/Parking	VA	Pilot Dealer, 918 West Atlantic	Emporia
Truck Stop/Parking	NC	Pilot Dealer, 65 Sadler Road	Dunn
Truck Stop/Parking	NE	Bosselman, 3335 West Wood River Road	Grand Island
Truck Stop/Parking	KS	Pilot Travel Center, 1944 N. 9Th Street	Salina
Truck Stop/Parking	NE	Flying J, 109 Circle Road	Big Springs
Truck Stop/Parking	МТ	Town Pump, 602 8Th Avenue North	Columbus
Truck Stop/Parking	МТ	Town Pump, 1000 Grizzly Trail	Rocker
Truck Stop/Parking	IA	Flying J, 3231 Adventureland Drive	Altoona (Des Moines Area)
Truck Stop/Parking	MT	Town Pump, 2711 N. Frontage Road	Billings

		Airport Code/Port	
Facility Type	State	Name/Rail Terminal	City
Truck Stop/Parking	NV	Flying J, 480 Truck Inn Way	Fernley
Truck Stop/Parking	MT	Town Pump, 73 Highway 16	Glendive
Truck Stop/Parking	AZ	Pilot Dealer, 942 E Pima St	Gila Bend
Truck Stop/Parking	AZ	Pilot Dealer, 1851 State Highway 77	Holbrook
Truck Stop/Parking	SC	Pilot Dealer, 175 Truck Stop Rd	Cowpens
Truck Stop/Parking	GA	Pilot Travel Center, 2995 GA-36	Jackson
Truck Stop/Parking	VA	Pilot Travel Center, 1318 East Lee Highway	Wytheville
Truck Stop/Parking	VA	Pilot Travel Center, 1014 Mt. Olive Road	Tom's Brook
Truck Stop/Parking	VA	Pilot Travel Center, 713 Oakland Circle	Raphine
Truck Stop/Parking	VA	TA Ashland, 100 North Carter Rd	Ashland
Truck Stop/Parking	NC	TA Greensboro, 1101 NC Highway 61	Whitsett
Truck Stop/Parking	PA	TA Brookville, 245 Allegheny Blvd.	Brookville
Truck Stop/Parking	NJ	TA Columbia, 2 Simpson Road	Columbia
Truck Stop/Parking	AZ	TA Eloy, 2949 North Toltec Road	Eloy
Truck Stop/Parking	IN	TA Gary, 2510 Burr St.	Gary
Truck Stop/Parking	ОН	TA Dayton, 6762 US Rte 127	Eaton
Truck Stop/Parking	PA	TA Harrisburg, 7848 Linglestown Road	Harrisburg
Truck Stop/Parking	NM	TA Las Cruces, 202 N. Motel Blvd	Las Cruces
Truck Stop/Parking	ОН	TA Lodi, 8834 Lake Road	Seville

Facility Type	State	Airport Code/Port Name/Rail Terminal	City
Truck Stop/Parking	AL	TA Tuscaloosa, 3501 Buttermilk Road	Tuscaloosa
Truck Stop/Parking	TX	TA Baytown, 6800 Thompson Road	Baytown
Truck Stop/Parking	MD	TA Elkton, 1400 Elkton Road	Elkton
Truck Stop/Parking	СТ	TA Willington, 327 Ruby Road	Willington
Truck Stop/Parking	sc	TA Spartanburg, 1402 East Main St.	Duncan
Truck Stop/Parking	CA	Petro Ontario, 4325 E. Guasti Rd.	Ontario
Truck Stop/Parking	ОН	TA Kingsville, 5551 St Rt 193	Kingsville
Truck Stop/Parking	IL	TA Chicago North, 16650 W. Russell Road	Zion
Truck Stop/Parking	WV	TA Wheeling, 270 W. Alexander Road	Valley Grove
Truck Stop/Parking	ОК	TA Oklahoma City East, 801 South Council Road	Oklahoma City
Truck Stop/Parking	CA	TA Corning, 3524 South Highway 99 W	Corning
Truck Stop/Parking	CA	TA Coachella, 46155 Dillon Road	Coachella
Truck Stop/Parking	FL	TA Wildwood, 556 St. Rt.	Wildwood
Truck Stop/Parking	TX	TA Amarillo, 7000 E. Interstate 40	Amarillo
Truck Stop/Parking	OR	TA Aurora, 21856 Bents Road NE	Aurora
Truck Stop/Parking	CA	TA Redding, 19483 Knighton Road	Redding
Truck Stop/Parking	UT	TA Tooele, 8836 North Highway 40	Salt Lake City
Truck Stop/Parking	IN	TA Seymour, 2636 E. Tipton St.	Seymour
Truck Stop/Parking	PA	TA Lamar, 5600 Nittany Valley Drive	Lamar

Facility Type	State	Airport Code/Port Name/Rail Terminal	City
Truck Stop/Parking	MI	TA Monroe, 1255 N Dixie Hwy	Monroe
Truck Stop/Parking	МО	TA Mt. Vernon, 1000 E. Mt. Vernon Blvd.	Mt.Vernon
Truck Stop/Parking	PA	TA Breezewood, 16567 Lincoln Highway	Breezewood
Truck Stop/Parking	IA	TA Walcott, 755 W. Iowa 80 Road	Walcott
Truck Stop/Parking	OR	TA Coburg, 32910 E. Pearl St.	Coburg
Truck Stop/Parking	NM	TA Albuquerque, 2501 University Blvd., NE	Albuquerque
Truck Stop/Parking	ОН	TA Toledo, 3483 Libbey Road	Perrysburg
Truck Stop/Parking	МІ	TA Ann Arbor, 200 Baker Road	Dexter
Truck Stop/Parking	KS	TA Oakley, 1001 Hwy 40	Oakley
Truck Stop/Parking	IL	TA Bloomington, 505 Truckers Lane	Bloomington
Truck Stop/Parking	MI	TA Sawyer, 6100 Sawyer Road	Sawyer
Truck Stop/Parking	VA	TA Richmond, 10134 Lewistown Road	Ashland
Truck Stop/Parking	GA	TA Cartersville, 981 Cassville-White Road	Cartersville
Truck Stop/Parking	TX	TA San Antonio, 6170 I-10 East	San Antonio
Truck Stop/Parking	со	TA Commerce City, 5101 Quebec Street	Commerce City
Truck Stop/Parking	MD	TA Baltimore South, 7401 Assateague Drive	Jessup
Truck Stop/Parking	TX	TA Laredo, 1010 Beltway Parkway	Laredo
Truck Stop/Parking	CA	TA Buttonwillow, 27769 Lagoon Drive	Buttonwillow
Truck Stop/Parking	CA	TA Ontario, 4265 East Guasti Road	Ontario

		Airport Code/Port		
Facility Type	State	Name/Rail Terminal	City	
Truck Stop/Parking	CA	TA Santa Nella, 12310 South Highway 33	Santa Nella	
Truck Stop/Parking	ID	TA Boise, 4115 Broadway Ave	Boise	
Truck Stop/Parking	NV	TA Sparks, 200 North McCarren	Sparks	
Truck Stop/Parking	IN	TA Whitestown, 5930 East State Road 334	Whitestown	
Truck Stop/Parking	GA	TA Savannah, 4401 Hwy. 17	Richmond Hill	
Truck Stop/Parking	NV	TA Mill City, 6000 E. Frontage Road	Mill City	
Truck Stop/Parking	OR	TA Troutdale, 790 N W Frontage Road	Troutdale	
Truck Stop/Parking	WY	TA Ft. Bridger, I-80 at Bigelow Road, Exit 30	Ft. Bridger	
Truck Stop/Parking	FL	TA Vero Beach, 8909 20th Street	Vero Beach	
Truck Stop/Parking	TN	TA Davy Crockett Travel Center, 195 Van Hill Road	Greeneville	
Truck Stop/Parking	NY	TA Maybrook, 125 Neelytown Road	Montgomery	
Truck Stop/Parking	PA	TA Bloomsburg, 6 Buckhorn Road	Bloomsburg	
Truck Stop/Parking	PA	TA Greencastle, 10835 John Wayne Drive	Greencastle	
Truck Stop/Parking	PA	TA Harborcreek, 4050 Depot Road	Erie	
Truck Stop/Parking	MD	TA Baltimore, 5501 O'Donnell Street	Baltimore	
Truck Stop/Parking	NJ	TA Paulsboro, 171 Berkley Road	Paulsboro	
Truck Stop/Parking	IN	TA Lake Station, 1201 Ripley Street	Lake Station	
Truck Stop/Parking	IN	TA Porter, 1600 West US Hwy 20	Porter	
		1		

Facility Type	State	Airport Code/Port Name/Rail Terminal	City
Truck Stop/Parking	AR	TA Prescott, 1806 Hwy 371 West	Prescott
Truck Stop/Parking	AZ	TA Tonopah, 1010 N. 339th Avenue	Tonopah
Truck Stop/Parking	AZ	TA Willcox, 1501 North Fort Grant Road	Willcox
Truck Stop/Parking	CA	TA Barstow, 2930 Lenwood Road	Barstow
Truck Stop/Parking	NM	TA Moriarty, 1700 U.S. Route 66 West	Moriarty
Truck Stop/Parking	TX	TA New Braunfels, 4817 I- 35 North	New Braunfels
Truck Stop/Parking	TX	TA Terrell, 1700 Wilson Road	Terrell
Truck Stop/Parking	WY	TA Rawlins, 1400 Higley Blvd., Exit 214	Rawlins
Truck Stop/Parking	IL	TA Morris, 21 Romines Drive	Morris
Truck Stop/Parking	LA	TA Greenwood, 8560 Greenwood Rd	Greenwood
Truck Stop/Parking	CA	TA Wheeler Ridge, 5552 Wheeler Ridge Road	Arvin
Truck Stop/Parking	MI	TA Battle Creek, 15874 Eleven Mile Rd.	Battle Creek
Truck Stop/Parking	KS	TA Beto Junction, 2775 Highway 75	Lebo
Truck Stop/Parking	RI	TA West Greenwich, 849 Victory Hwy West	West Greenwich
Truck Stop/Parking	MT	TA Missoula, 8018 Hwy 93 N	Missoula
Truck Stop/Parking	TN	TA Knoxville West, 615 Watt Road	Knoxville
Truck Stop/Parking	OR	TA Huntington, 5945 US Hwy 30	Huntington
Truck Stop/Parking	FL	TA Lake City, 14197 South US HWY 441	Lake City
Truck Stop/Parking	TX	Petro El Paso, 1295 Horizon Blvd.	El Paso

		Airport Code/Port		
Facility Type	State	Name/Rail Terminal	City	
Truck Stop/Parking	TX	Petro Weatherford, 2001 Santa Fe Dr	Weatherford	
Truck Stop/Parking	WY	Petro Laramie, 1855 West Curtis	Laramie	
Truck Stop/Parking	TX	Petro Beaumont, 5405 Walden Rd	Beaumont	
Truck Stop/Parking	TX	Petro San Antonio, 1112 Ackerman Road	San Antonio	
Truck Stop/Parking	AZ	Petro Eloy, 5235 N. Sunland Gin Rd.	Casa Grande	
Truck Stop/Parking	TX	Petro Amarillo, 8500 E I- 40 @ Lakeside Drive	Amarillo	
Truck Stop/Parking	LA	Petro Shreveport, 6910 W. Bert Kouns Industrial Loop	Shreveport	
Truck Stop/Parking	LA	Petro Hammond, 2100 S.W. Railroad Ave.	Hammond	
Truck Stop/Parking	AR	Petro W. Memphis, 3900 Petro Road	West Memphis	
Truck Stop/Parking	TN	Petro Knoxville, 722 Watt Road	Knoxville	
Truck Stop/Parking	NM	Petro Milan, 1430 Motel Drive	Milan	
Truck Stop/Parking	NJ	Petro Bordentown, 402 Rising Sun Square Road	Bordentown	
Truck Stop/Parking	AZ	Petro Kingman, 970 South Blake Ranch Road	Kingman	
Truck Stop/Parking	ОК	Petro Oklahoma City, 20 Martin Luther King Blvd	Oklahoma City	
Truck Stop/Parking	ОН	Petro Perrysburg, 26416 Baker Rd.	Perrysburg	
Truck Stop/Parking	МО	Petro Kingdom City, 3304 Gold Road	Kingdom City	
Truck Stop/Parking	AL	Petro Bucksville, 22526 Highway 216	McCalla	
Truck Stop/Parking	ОН	Petro Girard, 1 Petro Place	Girard	
		1		

Facility Type	State	Airport Code/Port Name/Rail Terminal	City
Truck Stop/Parking	IL	Petro Effingham, 1805 West Fayette Ave	Effingham
		Petro Atlanta, 3181	
Truck Stop/Parking	GA	Donald Lee Hollowell Pkwy.	Atlanta
Truck Stop/Parking	FL	Petro Ocala, 7401 West Hwy 318	Reddick
Truck Stop/Parking	ОН	Petro North Baltimore, 12906 Deshler Rd.	North Baltimore
Truck Stop/Parking	AR	Petro N. Little Rock, 3205 Valentine Road	North Little Rock
Truck Stop/Parking	СА	Petro Wheeler Ridge, 5821 Dennis McCarthy Dr.	Lebec
Truck Stop/Parking	MS	Petro Jackson, 970 I-20 W. Frontage Rd.	Jackson
Truck Stop/Parking	NC	Petro Mebane, 500 Buckhorn Road	Mebane
Truck Stop/Parking	KY	Petro Glendale, 554 W. Glendale Hodgenville Road	Glendale
Truck Stop/Parking	NV	Petro North Las Vegas, 6595 North Hollywood Blvd	North Las Vegas
Truck Stop/Parking	тх	TA Hillsboro, 160 State Hwy 77	Hillsboro
Truck Stop/Parking	PA	Petro Carlisle, 1201 Harrisburg Ave, Route 11	Carlisle
Truck Stop/Parking	NV	Petro Sparks, 1950 East Greg St.	Sparks
Truck Stop/Parking	WA	Petro Spokane, 10506 West Aero Road	Spokane
Truck Stop/Parking	IN	Petro Angola, 7265 North Baker Road	Fremont
Truck Stop/Parking	AL	Petro Gadsden, 1724 West Grand Avenue	Gadsden
Truck Stop/Parking	МО	Petro Joplin, 4240 Highway 43	Joplin

		Airport Code/Port	
Facility Type	State	Name/Rail Terminal	City
Truck Stop/Parking	ОН	Petro New Paris, 9787 US Route 40 West	New Paris
Truck Stop/Parking	IL	Petro Rochelle, 900 Petro Drive	Rochelle
Truck Stop/Parking	ND	Petro Fargo, 4510 19th Ave S.W.	Fargo
Truck Stop/Parking	NE	Petro York, 4700 S. Lincoln Ave.	York
Truck Stop/Parking	WI	Petro Racine, 717 South Sylvania Ave	Sturtevant
Truck Stop/Parking	IN	Petro Gary, 3001 Grant Street	Gary
Truck Stop/Parking	NY	Petro Waterloo, 1255 Route 414	Waterloo
Truck Stop/Parking	VA	Petro Glade Spring, 12433 Maple St.	Glade Spring
Truck Stop/Parking	GA	Petro Carnesville, 10200 Old Federal Rd.	Carnesville
Truck Stop/Parking	PA	Petro Scranton, 98 Grove St.	DuPont
Truck Stop/Parking	IN	Petro Gaston, 14000 West State Road 28	Gaston
Truck Stop/Parking	IN	Petro Remington, 4230 West Highway 24	Remington
Truck Stop/Parking	NM	Petro Deming, 14150 Hwy 418 SW	Deming
Truck Stop/Parking	MN	Petro Clearwater, 950 State Highway 24	Clearwater
Truck Stop/Parking	NV	Petro Wells, 1440 6th Street	Wells
Truck Stop/Parking	sc	Petro Florence, 3001 TV Rd.	Florence
Truck Stop/Parking	TX	Petro Pearsall, 110 S. I- 35 Frontage Rd.	Pearsall
Truck Stop/Parking	NC	Petro Kenly, 923 Johnston Pkwy.	Kenly
Truck Stop/Parking	AL	Petro Dodge City, 426 Alabama Highway 69 S	Hanceville

Facility Type	State	Airport Code/Port Name/Rail Terminal	City
		Petro Albert Lea, 820	
Truck Stop/Parking	MN	Happy Trails Lane	Albert Lea
		Petro Wilmington, 24225	
Truck Stop/Parking	IL	W. Lorenzo Road	Wilmington
		Petro Portage, North	
Truck Stop/Parking	WI	5800 Kinney Rd.	Portage
		Petro Raphine, 2440	
Truck Stop/Parking	VA	Raphine Road	Raphine
		TA Lexington, 2516 N.	
Truck Stop/Parking	VA	Lee Highway	Lexington
		TA Express Osseo, 12613	
Truck Stop/Parking	WI	Gunderson Road	Osseo
		Petro Oak Grove, 301 SW	
Truck Stop/Parking	MO	First Street	Oak Grove
Truck Stop/Parking	MO	TA Cuba, 5922 MO - 19	Cuba
		TA Mt. Vernon, 1501 East	
Truck Stop/Parking	МО	Mt. Vernon Blvd	Mt Vernon
		TA Garden City, 1265	
Truck Stop/Parking	KS	Solar Avenue	Garden City

Appendix D: List of Zero-Emission Freight Corridors in Phase 1

State	Road Name	Route Sign	County Name	Description
AL	120	120	CALHOUN	Interstate Highway
AL	120	120	CLEBURNE	Interstate Highway
AL	120	120	ST. CLAIR	Interstate Highway
AL	120	120	TALLADEGA	Interstate Highway
AZ	110	I 10	LA PAZ	Interstate Highway
AZ	110	I 10	LA PAZ	Interstate Highway
AZ	110	I 10	MARICOPA	Interstate Highway
AZ	110	I 10	MARICOPA	Interstate Highway
AZ	110	I 10	PIMA	Interstate Highway
AZ	110	I 10	PIMA	Interstate Highway
AZ	110	I 10	PINAL	Interstate Highway
AZ	110	I 10	PINAL	Interstate Highway
AZ	117	I 17	MARICOPA	Interstate Highway
AZ	I 19	I 19	PIMA	Interstate Highway
AZ	SR 51	SR 51	MARICOPA	Other Controlled Access Highway
CA	SANTA MONICA FWY	I 10	LOS ANGELES	Interstate Highway
CA	110	I 10	LOS ANGELES	Interstate Highway
CA	110	I 10	RIVERSIDE	Interstate Highway
CA	110	I 10	RIVERSIDE	Interstate Highway
CA	110	I 10	SAN BERNARDINO	Interstate Highway
CA	I 105	I 105	LOS ANGELES	Interstate Highway
CA	HARBOR FREEWAY	I 110	LOS ANGELES	Interstate Highway
CA	l 15	I 15	RIVERSIDE	Interstate Highway
CA	l 15	I 15	RIVERSIDE	Interstate Highway
CA	l 15	I 15	SAN BERNARDINO	Interstate Highway
CA	l 15	I 15	SAN DIEGO	Interstate Highway

State	Road Name	Route Sign	County Name	Description
CA	1205	1205	ALAMEDA	Interstate Highway
CA	1205	1205	SAN JOAQUIN	Interstate Highway
CA	1210	1210	LOS ANGELES	Interstate Highway
CA	1215	1215	RIVERSIDE	Interstate Highway
CA	1215	1215	RIVERSIDE	Interstate Highway
CA	1215	1215	SAN BERNARDINO	Interstate Highway
CA	1238	1238	ALAMEDA	Interstate Highway
CA	1280	1280	SAN FRANCISCO	Interstate Highway
CA	1280	1280	SAN MATEO	Interstate Highway
CA	1280	1280	SANTA CLARA	Interstate Highway
CA	1380	1380	SAN MATEO	Interstate Highway
CA	SAN DIEGO FWY	1405	LOS ANGELES	Interstate Highway
CA	SAN DIEGO FWY	1405	ORANGE	Interstate Highway
CA	15	15	FRESNO	Interstate Highway
CA	15	15	KERN	Interstate Highway
CA	15	15	LOS ANGELES	Interstate Highway
CA	15	15	MERCED	Interstate Highway
CA	SAN DIEGO FWY	15	ORANGE	Interstate Highway
CA	SAN DIEGO FWY	15	ORANGE	Interstate Highway
CA	15	15	ORANGE	Interstate Highway
CA	15	15	SACRAMENTO	Interstate Highway
CA	SAN DIEGO FWY	15	SAN DIEGO	Interstate Highway
CA	SAN DIEGO FWY	15	SAN DIEGO	Interstate Highway
CA	15 LOCAL BYPASS LANES	15	SAN DIEGO	Interstate Highway
CA	15	15	SAN DIEGO	Interstate Highway
CA	15	15	SAN JOAQUIN	Interstate Highway
CA	15	15	STANISLAUS	Interstate Highway
CA	15	15	YOLO	Interstate Highway
CA	1505	1505	SOLANO	Interstate Highway
CA	1580	1580	ALAMEDA	Interstate Highway

State	Road Name	Route Sign	County Name	Description
CA	1580	1580	CONTRA COSTA	Interstate Highway
CA	1580	1580	MARIN	Interstate Highway
CA	1580	1580	SAN JOAQUIN	Interstate Highway
CA	1605	1605	LOS ANGELES	Interstate Highway
CA	1605	I 605	ORANGE	Interstate Highway
CA	1680	1680	ALAMEDA	Interstate Highway
CA	1680	1680	CONTRA COSTA	Interstate Highway
CA	1680	1680	SANTA CLARA	Interstate Highway
CA	1680	1680	SOLANO	Interstate Highway
CA	1710	I 710	LOS ANGELES	Interstate Highway
CA	1780	1780	SOLANO	Interstate Highway
CA	18	18	SAN DIEGO	Interstate Highway
CA	18	18	SAN DIEGO	Interstate Highway
CA	180	180	ALAMEDA	Interstate Highway
CA	180	180	CONTRA COSTA	Interstate Highway
CA	180	180	NAPA	Interstate Highway
CA	180	180	PLACER	Interstate Highway
CA	180	180	SACRAMENTO	Interstate Highway
CA	180	180	SAN FRANCISCO	Interstate Highway
CA	180	180	SOLANO	Interstate Highway
CA	180	180	YOLO	Interstate Highway
CA	1805	1805	SAN DIEGO	Interstate Highway
CA	15 LOCAL BYPASS LANES	1805	SAN DIEGO	Interstate Highway
CA	1880	1880	ALAMEDA	Interstate Highway
CA	1880	1880	SANTA CLARA	Interstate Highway
CA	1980	1980	ALAMEDA	Interstate Highway
CA	SR 120	SR 120	SAN JOAQUIN	Other Controlled Access Highway
CA	SR 134	SR 134	LOS ANGELES	Other Controlled Access Highway
CA	SR 14	SR 14	LOS ANGELES	Other Controlled Access Highway

State	Road Name	Route Sign	County Name	Description
CA	SR 170	SR 170	LOS ANGELES	Other Controlled Access Highway
CA	SR 22	SR 22	ORANGE	Other Controlled Access Highway
CA	SR 23	SR 23	VENTURA	Other Controlled Access Highway
CA	SR 4	SR 4	SAN JOAQUIN	Other Controlled Access Highway
CA	SR 47	SR 47	LOS ANGELES	Other Controlled Access Highway
CA	COSTA MESA FWY	SR 55	ORANGE	Other Controlled Access Highway
CA	SR 57	SR 57	LOS ANGELES	Other Controlled Access Highway
CA	SR 57	SR 57	ORANGE	Other Controlled Access Highway
CA	SR 58	SR 58	KERN	Other Controlled Access Highway
CA	POMONA FWY	SR 60	LOS ANGELES	Other Controlled Access Highway
CA	POMONA FWY	SR 60	LOS ANGELES	Other Controlled Access Highway
CA	SR 60	SR 60	LOS ANGELES	Other Controlled Access Highway
CA	SR 60	SR 60	RIVERSIDE	Other Controlled Access Highway
CA	POMONA FWY	SR 60	RIVERSIDE	Other Controlled Access Highway
CA	SR 60	SR 60	RIVERSIDE	Other Controlled Access Highway
CA	POMONA FWY	SR 60	SAN BERNARDINO	Other Controlled Access Highway
CA	POMONA FWY	SR 60	SAN BERNARDINO	Other Controlled Access Highway
CA	SR 71	SR 71	LOS ANGELES	Other Controlled Access Highway
CA	LONG BEACH FWY	SR 710	LOS ANGELES	Other Controlled Access Highway

State	Road Name	Route Sign	County Name	Description
CA	SR 91	SR 91	LOS ANGELES	Other Controlled Access Highway
CA	SR 91	SR 91	ORANGE	Other Controlled Access Highway
CA	SR 91	SR 91	RIVERSIDE	Other Controlled Access Highway
CA	SR 99	SR 99	KERN	Other Controlled Access Highway
CA	SR 99	SR 99	MADERA	Other Controlled Access Highway
CA	SR 99	SR 99	MERCED	Other Controlled Access Highway
CA	SR 99	SR 99	MERCED	Arterial or Major Collector
CA	SR 99	SR 99	SACRAMENTO	Other Controlled Access Highway
CA	SR 99	SR 99	SAN JOAQUIN	Other Controlled Access Highway
CA	SR 99	SR 99	STANISLAUS	Other Controlled Access Highway
CA	US 101	US 101	LOS ANGELES	Other Controlled Access Highway
CA	US 101	US 101	SAN FRANCISCO	Other Controlled Access Highway
CA	US 101	US 101	SAN MATEO	Other Controlled Access Highway
CA	US 101	US 101	SANTA CLARA	Other Controlled Access Highway
CA	US 101	US 101	VENTURA	Other Controlled Access Highway
CA	US 50	US 50	SACRAMENTO	Other Controlled Access Highway
CA	US 50	US 50	YOLO	Other Controlled Access Highway
CA	I 580 TRUCK LANE		ALAMEDA	Express Lane (Truck Only)
CA	I 5 - TRUCK ROUTE S		LOS ANGELES	Express Lane (Truck Route)
CA	I 5 - TRUCK ROUTE N		LOS ANGELES	Express Lane (Truck Route)
CA	I 215 / SR 60 TRUCK LANE		RIVERSIDE	Express Lane (Truck Route)

State	Road Name	Route Sign	County Name	Description
CA	POMERADO RD		SAN DIEGO	Arterial or Major Collector
CA	LAUREL ST		SAN DIEGO	Arterial or Major Collector
CA	GRAPE ST		SAN DIEGO	Arterial or Major Collector
CA	HAWTHORNE ST		SAN DIEGO	Arterial or Major Collector
CA	CESAR CHAVEZ ST		SAN FRANCISCO	Arterial or Major Collector
CA	ROTH RD		SAN JOAQUIN	Arterial or Major Collector
CA	LAS POSAS RD		VENTURA	Arterial or Major Collector
СО	1225	1225	ADAMS	Interstate Highway
СО	1225	1225	ARAPAHOE	Interstate Highway
СО	1225	1225	DENVER	Interstate Highway
СО	125	125	ADAMS	Interstate Highway
СО	125	125	ARAPAHOE	Interstate Highway
СО	125	125	BROOMFIELD	Interstate Highway
СО	125	125	DENVER	Interstate Highway
СО	125	125	DOUGLAS	Interstate Highway
СО	125	125	EL PASO	Interstate Highway
CO	125	125	LARIMER	Interstate Highway
СО	125	125	WELD	Interstate Highway
CO	1270	1270	ADAMS	Interstate Highway
CO	1270	1270	DENVER	Interstate Highway
CO	170	170	ADAMS	Interstate Highway
CO	170	170	DENVER	Interstate Highway
СО	170	170	JEFFERSON	Interstate Highway
СО	176	176	ADAMS	Interstate Highway
СО	176	176	DENVER	Interstate Highway
CO	176	176	JEFFERSON	Interstate Highway
СТ	1291	1291	HARTFORD	Interstate Highway
СТ	1684	1684	FAIRFIELD	Interstate Highway
СТ	184	184	HARTFORD	Interstate Highway
CT	184	184	TOLLAND	Interstate Highway

State	Road Name	Route Sign	County Name	Description
CT	184	184	WINDHAM	Interstate Highway
CT	190	190	TOLLAND	Interstate Highway
CT	191	191	HARTFORD	Interstate Highway
CT	191	191	MIDDLESEX	Interstate Highway
CT	191	191	NEW HAVEN	Interstate Highway
CT	195	195	FAIRFIELD	Interstate Highway
CT	195	195	NEW HAVEN	Interstate Highway
			DISTRICT OF	
DC	1295	1295	COLUMBIA	Interstate Highway
			DISTRICT OF	
DC	1395	1395	COLUMBIA	Interstate Highway
			DISTRICT OF	
DC	166	166	COLUMBIA	Interstate Highway
			DISTRICT OF	
DC	1695	1695	COLUMBIA	Interstate Highway
DE	1295	1295	NEW CASTLE	Interstate Highway
DE	1495	1495	NEW CASTLE	Interstate Highway
DE	195	195	NEW CASTLE	Interstate Highway
FL	110	I 10	BAKER	Interstate Highway
FL	110	I 10	DUVAL	Interstate Highway
FL	110	I 10	NASSAU	Interstate Highway
FL	1295	1295	DUVAL	Interstate Highway
FL	1595	1595	BROWARD	Interstate Highway
FL	175	175	BROWARD	Interstate Highway
FL	175	175	MIAMI-DADE	Interstate Highway
FL	195	195	BROWARD	Interstate Highway
FL	195	195	DUVAL	Interstate Highway
FL	195	195	MIAMI-DADE	Interstate Highway
FL	195	195	NASSAU	Interstate Highway
FL	195	195	PALM BEACH	Interstate Highway
FL	195	195	ST. JOHNS	Interstate Highway
GA	I 16	I 16	СНАТНАМ	Interstate Highway

State	Road Name	Route Sign	County Name	Description
GA	120	120	CARROLL	Interstate Highway
GA	120	120	COBB	Interstate Highway
GA	120	120	DEKALB	Interstate Highway
GA	120	120	DEKALB	Interstate Highway
GA	120	120	DOUGLAS	Interstate Highway
GA	120	120	FULTON	Interstate Highway
GA	120	120	HARALSON	Interstate Highway
GA	120	120	MORGAN	Interstate Highway
GA	120	120	MORGAN	Interstate Highway
GA	120	120	NEWTON	Interstate Highway
GA	120	120	NEWTON	Interstate Highway
GA	120	120	ROCKDALE	Interstate Highway
GA	120	120	WALTON	Interstate Highway
GA	1285	1285	CLAYTON	Interstate Highway
GA	1285	1285	COBB	Interstate Highway
GA	1285	1285	DEKALB	Interstate Highway
GA	1285	1285	FULTON	Interstate Highway
GA	1475	1475	BIBB	Interstate Highway
GA	1475	1475	MONROE	Interstate Highway
GA	1516	I 516	СНАТНАМ	Interstate Highway
GA	1575	1575	COBB	Interstate Highway
GA	1675	1675	CLAYTON	Interstate Highway
GA	1675	1675	CLAYTON	Interstate Highway
GA	1675	1675	DEKALB	Interstate Highway
GA	1675	1675	HENRY	Interstate Highway
GA	175	175	BARTOW	Interstate Highway
GA	175	175	BUTTS	Interstate Highway
GA	175	175	BUTTS	Interstate Highway
GA	175	175	CATOOSA	Interstate Highway
GA	175	175	CHEROKEE	Interstate Highway
		1		

State	Road Name	Route Sign	County Name	Description
GA	175	175	CLAYTON	Interstate Highway
GA	175	175	CLAYTON	Interstate Highway
GA	175	175	COBB	Interstate Highway
GA	175	175	FULTON	Interstate Highway
GA	175	175	GORDON	Interstate Highway
GA	175	175	HENRY	Interstate Highway
GA	175	175	HENRY	Interstate Highway
GA	175	175	LAMAR	Interstate Highway
GA	175	175	MONROE	Interstate Highway
GA	175	175	SPALDING	Interstate Highway
GA	175	175	WHITFIELD	Interstate Highway
GA	185	185	BANKS	Interstate Highway
GA	185	185	BARROW	Interstate Highway
GA	185	185	CLAYTON	Interstate Highway
GA	185	185	COWETA	Interstate Highway
GA	185	185	COWETA	Interstate Highway
GA	185	185	DEKALB	Interstate Highway
GA	185	185	FRANKLIN	Interstate Highway
GA	185	185	FULTON	Interstate Highway
GA	185	185	FULTON	Interstate Highway
GA	185	185	GWINNETT	Interstate Highway
GA	185	185	HART	Interstate Highway
GA	185	185	JACKSON	Interstate Highway
GA	195	195	BRYAN	Interstate Highway
GA	195	195	CAMDEN	Interstate Highway
GA	195	195	СНАТНАМ	Interstate Highway
GA	195	195	EFFINGHAM	Interstate Highway
GA	195	195	GLYNN	Interstate Highway
GA	195	195	LIBERTY	Interstate Highway
GA	195	195	MCINTOSH	Interstate Highway
	<u> </u>	1		

State	Road Name	Route Sign	County Name	Description
GA	1985	1985	GWINNETT	Interstate Highway
GA	SR 16	SR 16	BUTTS	Arterial or Major Collector
IL	KENNEDY EXPY	I 190	СООК	Interstate Highway
IL	1255	1255	MONROE	Interstate Highway
IL	1270	1270	MADISON	Interstate Highway
IL	1290	1290	СООК	Interstate Highway
IL	1290	1290	DUPAGE	Interstate Highway
IL	1294	1294	СООК	Interstate Highway
IL	1294	1294	DUPAGE	Interstate Highway
IL	1294	1294	LAKE	Interstate Highway
IL	1355	1355	СООК	Interstate Highway
IL	1355	1355	DUPAGE	Interstate Highway
IL	1355	1355	WILL	Interstate Highway
IL	139	139	LASALLE	Interstate Highway
IL	155	155	СООК	Interstate Highway
IL	155	155	DUPAGE	Interstate Highway
IL	155	155	MADISON	Interstate Highway
IL	155	155	ST. CLAIR	Interstate Highway
IL	155	155	WILL	Interstate Highway
IL	157	157	СООК	Interstate Highway
IL	157	157	WILL	Interstate Highway
IL	170	170	BOND	Interstate Highway
IL	170	170	FAYETTE	Interstate Highway
IL	170	170	MADISON	Interstate Highway
IL	180	180	BUREAU	Interstate Highway
IL	180	180	COOK	Interstate Highway
IL	180	180	GRUNDY	Interstate Highway
IL	180	180	HENRY	Interstate Highway
IL	180	180	LASALLE	Interstate Highway
IL	180	180	WILL	Interstate Highway

State	Road Name	Route Sign	County Name	Description
IL	188	188	СООК	Interstate Highway
IL	188	188	DUPAGE	Interstate Highway
IL	188	188	KANE	Interstate Highway
IL	190	190	BOONE	Interstate Highway
IL	190	190	СООК	Interstate Highway
IL	KENNEDY EXPY	190	СООК	Interstate Highway
IL	190	190	KANE	Interstate Highway
IL	190	190	MCHENRY	Interstate Highway
IL	KENNEDY EXPY	194	СООК	Interstate Highway
IL	194	194	СООК	Interstate Highway
IL	194	194	LAKE	Interstate Highway
IN	165	165	JASPER	Interstate Highway
IN	165	165	LAKE	Interstate Highway
IN	165	165	NEWTON	Interstate Highway
IN	165	165	TIPPECANOE	Interstate Highway
IN	165	165	WHITE	Interstate Highway
IN	170	170	WAYNE	Interstate Highway
IN	180	180	ELKHART	Interstate Highway
IN	180	180	LAGRANGE	Interstate Highway
IN	180	180	LAKE	Interstate Highway
IN	180	180	LAPORTE	Interstate Highway
IN	180	180	PORTER	Interstate Highway
IN	180	180	ST. JOSEPH	Interstate Highway
IN	180	180	STEUBEN	Interstate Highway
IN	190	190	LAKE	Interstate Highway
IN	194	194	LAKE	Interstate Highway
IN	194	194	LAPORTE	Interstate Highway
IN	194	194	PORTER	Interstate Highway
KY	175	175	KENTON	Interstate Highway
LA	I 10	I 10	CALCASIEU	Interstate Highway

State	Road Name	Route Sign	County Name	Description
MA	1290	1290	MIDDLESEX	Interstate Highway
MA	1290	1290	WORCESTER	Interstate Highway
MA	1291	I 291	HAMPDEN	Interstate Highway
MA	1495	1495	ESSEX	Interstate Highway
MA	1495	1495	MIDDLESEX	Interstate Highway
MA	1495	I 495	WORCESTER	Interstate Highway
MA	184	184	WORCESTER	Interstate Highway
MA	MASSACHUSETTS TPKE	190	MIDDLESEX	Interstate Highway
MA	MASSACHUSETTS TPKE	190	SUFFOLK	Interstate Highway
MA	MASSACHUSETTS TPKE	190	WORCESTER	Interstate Highway
MA	191	191	HAMPDEN	Interstate Highway
MA	193	193	ESSEX	Interstate Highway
MA	193	193	MIDDLESEX	Interstate Highway
MA	193	193	NORFOLK	Interstate Highway
MA	193	193	SUFFOLK	Interstate Highway
MA	193 N	193 N	MIDDLESEX	Interstate Highway
MA	193 N	193 N	SUFFOLK	Interstate Highway
MA	195	195	BRISTOL	Interstate Highway
MA	195	195	ESSEX	Interstate Highway
MA	195	195	MIDDLESEX	Interstate Highway
MA	195	195	NORFOLK	Interstate Highway
MA	MA 1A	MA 1A	SUFFOLK	Other Controlled Access Highway
MA	MA 2	MA 2	MIDDLESEX	Other Controlled Access Highway
MA	HARBORSIDE DR		SUFFOLK	Arterial or Major Collector
MD	I 195	I 195	ANNE ARUNDEL	Interstate Highway
MD	I 195	I 195	BALTIMORE	Interstate Highway
MD	1270	1270	MONTGOMERY	Interstate Highway
MD	I 270 - EXPRESS LANES	1270	MONTGOMERY	Interstate Highway
MD	1270 S	1270 S	MONTGOMERY	Interstate Highway

State	Road Name	Route Sign	County Name	Description
MD	1295	1295	PRINCE GEORGE'S	Interstate Highway
MD	1370	1370	MONTGOMERY	Interstate Highway
MD	1395	1395	BALTIMORE CITY	Interstate Highway
MD	1495	1 495	MONTGOMERY	Interstate Highway
MD	1495	I 495	PRINCE GEORGE'S	Interstate Highway
MD	1695	1695	ANNE ARUNDEL	Interstate Highway
MD	1695	I 695	ANNE ARUNDEL	Other Controlled Access Highway
MD	1695	I 695	BALTIMORE	Interstate Highway
MD	170	170	BALTIMORE	Interstate Highway
MD	170	170	BALTIMORE CITY	Interstate Highway
MD	170	170	CARROLL	Interstate Highway
MD	170	170	FREDERICK	Interstate Highway
MD	170	170	HOWARD	Interstate Highway
MD	1795	I 795	BALTIMORE	Interstate Highway
MD	181	181	WASHINGTON	Interstate Highway
MD	183	183	BALTIMORE	Interstate Highway
MD	JONES FALLS EXPY	183	BALTIMORE	Interstate Highway
MD	183	183	BALTIMORE CITY	Interstate Highway
MD	1895	1895	ANNE ARUNDEL	Interstate Highway
MD	1895	1895	BALTIMORE	Interstate Highway
MD	1895	1895	BALTIMORE CITY	Interstate Highway
MD	1895	1895	HOWARD	Interstate Highway
MD	195	195	BALTIMORE	Interstate Highway
MD	195	195	BALTIMORE CITY	Interstate Highway
MD	195	195	CECIL	Interstate Highway
MD	195	195	HARFORD	Interstate Highway
MD	195	195	HOWARD	Interstate Highway
MD	195	195	PRINCE GEORGE'S	Interstate Highway
MD	197	197	ANNE ARUNDEL	Interstate Highway

State	Road Name	Route Sign	County Name	Description
MD	197	197	ANNE ARUNDEL	Other Controlled Access Highway
MD	MD 100	MD 100	ANNE ARUNDEL	Other Controlled Access Highway
MD	MD 100	MD 100	HOWARD	Other Controlled Access Highway
MD	WATERLOO RD	MD 175	HOWARD	Arterial or Major Collector
MD	BALTIMORE-WASHINGTON PKWY	MD 295	ANNE ARUNDEL	Other Controlled Access Highway
MD	MD 995A	MD 995A	ANNE ARUNDEL	Arterial or Major Collector
MD	US 50	US 50	ANNE ARUNDEL	Other Controlled Access Highway
MD	US 50	US 50	ANNE ARUNDEL	Interstate Highway
MD	US 50	US 50	PRINCE GEORGE'S	Interstate Highway
MD	US 50	US 50	PRINCE GEORGE'S	Other Controlled Access Highway
MD	US 50	US 50	QUEEN ANNE'S	Other Controlled Access Highway
MD	AVIATION BLVD		ANNE ARUNDEL	Arterial or Major Collector
MD	HANOVER ST		BALTIMORE CITY	Arterial or Major Collector
MD	I 270 - LOCAL LANES		MONTGOMERY	Interstate Highway
ME	1295	1295	CUMBERLAND	Interstate Highway
ME	195	195	CUMBERLAND	Interstate Highway
ME	195	195	YORK	Interstate Highway
MI	1194	l 194	CALHOUN	Interstate Highway
MI	1275	1275	MONROE	Interstate Highway
MI	1275	1275	WAYNE	Interstate Highway
MI	169	169	CALHOUN	Interstate Highway
MI	1696	1696	MACOMB	Interstate Highway
MI	1696	1696	OAKLAND	Interstate Highway
MI	175	175	MONROE	Interstate Highway
MI	175	175	OAKLAND	Interstate Highway
MI	175	175	WAYNE	Interstate Highway

State	Road Name	Route Sign	County Name	Description
MI	194	194	BERRIEN	Interstate Highway
MI	194	194	CALHOUN	Interstate Highway
MI	194	194	JACKSON	Interstate Highway
MI	194	194	KALAMAZOO	Interstate Highway
MI	194	194	WASHTENAW	Interstate Highway
MI	194	194	WAYNE	Interstate Highway
MI	196	196	OAKLAND	Interstate Highway
MI	196	196	WAYNE	Interstate Highway
МО	I 170	I 170	ST. LOUIS	Interstate Highway
МО	1255	1255	ST. LOUIS	Interstate Highway
МО	1270	1270	ST. LOUIS	Interstate Highway
МО	1270	1270	ST. LOUIS CITY	Interstate Highway
МО	144	144	CRAWFORD	Interstate Highway
МО	144	144	FRANKLIN	Interstate Highway
МО	144	144	PHELPS	Interstate Highway
МО	144	144	ST. LOUIS	Interstate Highway
МО	144	144	ST. LOUIS CITY	Interstate Highway
МО	155	155	JEFFERSON	Interstate Highway
МО	155	155	ST. LOUIS	Interstate Highway
МО	155	155	ST. LOUIS CITY	Interstate Highway
МО	164	155	ST. LOUIS CITY	Interstate Highway
МО	164	164	ST. CHARLES	Interstate Highway
МО	164	164	ST. LOUIS	Interstate Highway
МО	164	164	ST. LOUIS CITY	Interstate Highway
МО	170	170	CALLAWAY	Interstate Highway
МО	170	170	MONTGOMERY	Interstate Highway
МО	170	170	ST. CHARLES	Interstate Highway
МО	170	170	ST. LOUIS	Interstate Highway
МО	170	170	ST. LOUIS CITY	Interstate Highway
МО	170	170	WARREN	Interstate Highway
МО	170	170	WARREN	Interstate Highway

State	Road Name	Route Sign	County Name	Description
NC	1277	1277	MECKLENBURG	Interstate Highway
NC	CHARLOTTE BELTWAY	I 485	MECKLENBURG	Interstate Highway
NC	177	177	MECKLENBURG	Interstate Highway
NC	185	185	CABARRUS	Interstate Highway
NC	185	185	CLEVELAND	Interstate Highway
NC	185	185	DAVIDSON	Interstate Highway
NC	185	185	GASTON	Interstate Highway
NC	185	185	MECKLENBURG	Interstate Highway
NC	185	185	ROWAN	Interstate Highway
NC	195	195	HALIFAX	Interstate Highway
NC	195	195	NORTHAMPTON	Interstate Highway
NH	1293	1293	HILLSBOROUGH	Interstate Highway
NH	F E EVERETT TPKE	1293	HILLSBOROUGH	Interstate Highway
NH	F E EVERETT TPKE	1293	MERRIMACK	Interstate Highway
NH	1393	1393	MERRIMACK	Interstate Highway
NH	189	189	MERRIMACK	Interstate Highway
NH	193	193	HILLSBOROUGH	Interstate Highway
NH	F E EVERETT TPKE	193	MERRIMACK	Interstate Highway
NH	193	193	MERRIMACK	Interstate Highway
NH	193	193	ROCKINGHAM	Interstate Highway
NH	BLUE STAR TPKE	195	ROCKINGHAM	Interstate Highway
NJ	I 195	I 195	MERCER	Interstate Highway
NJ	1278	1278	UNION	Interstate Highway
NJ	1280	1280	ESSEX	Interstate Highway
NJ	1280	1280	HUDSON	Interstate Highway
NJ	1280	1280	MORRIS	Interstate Highway
NJ	1287	1287	BERGEN	Interstate Highway
NJ	1287	1287	MIDDLESEX	Interstate Highway
NJ	1287	1287	MORRIS	Interstate Highway
NJ	1287	1287	PASSAIC	Interstate Highway

State	Road Name	Route Sign	County Name	Description
NJ	1287	1287	SOMERSET	Interstate Highway
NJ	1295	1295	BURLINGTON	Interstate Highway
NJ	1295	1295	CAMDEN	Interstate Highway
NJ	1295	1295	SALEM	Interstate Highway
NJ	1676	1676	CAMDEN	Interstate Highway
NJ	I 676 - BEN FRANKLIN BRG TOLL PLAZA	1676	CAMDEN	Interstate Highway
NJ	NORTH-SOUTH FWY	176	CAMDEN	Interstate Highway
NJ	176	176	CAMDEN	Interstate Highway
NJ	178	178	ESSEX	Interstate Highway
NJ	NEWARK BAY BRIDGE	178	ESSEX	Interstate Highway
NJ	I 78 - NEWARK EB TOLL PLAZA	178	ESSEX	Interstate Highway
NJ	NEWARK BAY BRIDGE	178	HUDSON	Interstate Highway
NJ	178	178	HUDSON	Interstate Highway
NJ	HOLLAND TUNNEL	178	HUDSON	Interstate Highway
NJ	178	178	HUNTERDON	Interstate Highway
NJ	178	178	SOMERSET	Interstate Highway
NJ	178	178	UNION	Interstate Highway
NJ	178	178	WARREN	Interstate Highway
NJ	180	180	BERGEN	Interstate Highway
NJ	180	180	ESSEX	Interstate Highway
NJ	180	180	MORRIS	Interstate Highway
NJ	180 - LOCAL LANES	180	MORRIS	Interstate Highway
NJ	I 80 - EXPRESS LANES	180	MORRIS	Interstate Highway
NJ	180	180	PASSAIC	Interstate Highway
NJ	180	180	SUSSEX	Interstate Highway
NJ	180	180	WARREN	Interstate Highway
NJ	195 EXT - LOCAL LANES	195	BERGEN	Interstate Highway
NJ	NEW JERSEY TPKE - EASTERN SPUR	195	BERGEN	Interstate Highway
NJ	I 95 NB APPROACH to I 80	195	BERGEN	Interstate Highway
NJ	NEW JERSEY TPKE - WESTERN SPUR	195	BERGEN	Interstate Highway

State	Road Name	Route Sign	County Name	Description
NJ	NEW JERSEY TPKE - I 95 EXT	195	BERGEN	Interstate Highway
NJ	195 EXT - EXPRESS LANES	195	BERGEN	Interstate Highway
NJ	GEORGE WASHINGTON BRG - LOWER DECK APPROACH	195	BERGEN	Interstate Highway
NJ	GEORGE WASHINGTON BRG - LOWER DECK	195	BERGEN	Interstate Highway
NJ	GEORGE WASHINGTON BRG - UPPER DECK	195	BERGEN	Interstate Highway
NJ	GEORGE WASHINGTON BRG - UPPER DECK APPROACH	195	BERGEN	Interstate Highway
NJ	NEW JERSEY TPKE	195	BURLINGTON	Interstate Highway
NJ	195	195	BURLINGTON	Interstate Highway
NJ	NEW JERSEY TPKE	195	ESSEX	Interstate Highway
NJ	NEW JERSEY TPKE - EASTERN SPUR	195	ESSEX	Interstate Highway
NJ	NEW JERSEY TPKE - WESTERN SPUR	195	ESSEX	Interstate Highway
NJ	NEW JERSEY TPKE - EASTERN SPUR	195	HUDSON	Interstate Highway
NJ	NEW JERSEY TPKE - WESTERN SPUR	195	HUDSON	Interstate Highway
NJ	NEW JERSEY TPKE	195	MERCER	Interstate Highway
NJ	NEW JERSEY TPKE	195	MIDDLESEX	Interstate Highway
NJ	NEW JERSEY TPKE	195	UNION	Interstate Highway
NJ	US 1 - LOCAL LANES	US 1	ESSEX	Other Controlled Access Highway
NJ	176 CONNECTOR		CAMDEN	Other Controlled Access Highway
NV	I15	I 15	CLARK	Interstate Highway
NV	I 515	I 515	CLARK	Interstate Highway
NV	US 95	US 95	CLARK	Other Controlled Access Highway
NY	1278	1278	BRONX	Interstate Highway
NY	RFK TRIBOROUGH BRG	1278	BRONX	Interstate Highway
NY	GOWANUS EXPY	1278	KINGS	Interstate Highway
NY	BROOKLYN-QUEENS EXPY	1278	KINGS	Interstate Highway
NY	VERRAZANO-NARROWS BRG - UPPER DECK APPROACH LANE	1278	KINGS	Interstate Highway

State	Road Name	Route Sign	County Name	Description
NY	VERRAZANO-NARROWS BRG - UPPER DECK	1278	KINGS	Interstate Highway
NY	RFK TRIBOROUGH BRG	1278	NEW YORK	Interstate Highway
NY	RFK TRIBOROUGH BRG	1278	QUEENS	Interstate Highway
NY	BROOKLYN-QUEENS EXPY	1278	QUEENS	Interstate Highway
NY	GRAND CENTRAL PKWY	1278	QUEENS	Interstate Highway
NY	1278	1278	RICHMOND	Interstate Highway
NY	VERRAZANO-NARROWS BRG - UPPER DECK APPROACH LANE	1278	RICHMOND	Interstate Highway
NY	VERRAZANO-NARROWS BRG - LOWER DECK APPROACH LANE	1278	RICHMOND	Interstate Highway
NY	VERRAZANO-NARROWS BRG - UPPER DECK	1278	RICHMOND	Interstate Highway
NY	1287	1287	ROCKLAND	Interstate Highway
NY	CROSS-WESTCHESTER EXPY	1287	WESTCHESTER	Interstate Highway
NY	1290	1290	ERIE	Interstate Highway
NY	CLEARVIEW EXPY	1295	BRONX	Interstate Highway
NY	THROGS NECK BRG	1295	BRONX	Interstate Highway
NY	CLEARVIEW EXPY	1295	QUEENS	Interstate Highway
NY	THROGS NECK BRG	1295	QUEENS	Interstate Highway
NY	ROCHESTER OUTER LP	1390	MONROE	Interstate Highway
NY	GENESEE EXPY	1390	MONROE	Interstate Highway
NY	BROOKLYN-BATTERY TUNNEL	1478	KINGS	Interstate Highway
NY	BROOKLYN-BATTERY TUNNEL	1478	NEW YORK	Interstate Highway
NY	1490	1490	GENESEE	Interstate Highway
NY	1490	I 490	MONROE	Interstate Highway
NY	1490	1490	ONTARIO	Interstate Highway
NY	LONG ISLAND EXPY	I 495	NASSAU	Interstate Highway
NY	QUEENS-MIDTOWN TUNNEL	I 495	NEW YORK	Interstate Highway
NY	HORACE HARDING EXPY	I 495	QUEENS	Interstate Highway
NY	QUEENS-MIDTOWN EXPY	I 495	QUEENS	Interstate Highway
NY	QUEENS-MIDTOWN TUNNEL	I 495	QUEENS	Interstate Highway

State	Road Name	Route Sign	County Name	Description
NY	LONG ISLAND EXPY	1495	SUFFOLK	Interstate Highway
NY	1590	1590	MONROE	Interstate Highway
NY	BRONX-WHITESTONE BRG	1678	BRONX	Interstate Highway
NY	1678	1678	BRONX	Interstate Highway
NY	1678	1678	QUEENS	Interstate Highway
NY	BRONX-WHITESTONE BRG	1678	QUEENS	Interstate Highway
NY	1684	1684	PUTNAM	Interstate Highway
NY	1684	1684	WESTCHESTER	Interstate Highway
NY	1690	1690	ONONDAGA	Interstate Highway
NY	THROGS NECK EXPY	1695	BRONX	Interstate Highway
NY	HOLLAND TUNNEL	178	NEW YORK	Interstate Highway
NY	1787	1787	ALBANY	Interstate Highway
NY	181	I 81	ONONDAGA	Interstate Highway
NY	184	184	DUTCHESS	Interstate Highway
NY	184	184	ORANGE	Interstate Highway
NY	184	184	PUTNAM	Interstate Highway
NY	NEW YORK STATE THWY	187	ALBANY	Interstate Highway
NY	ADIRONDACK NORTHWAY	187	ALBANY	Interstate Highway
NY	187/190	187	ALBANY	Interstate Highway
NY	187	187	ALBANY	Interstate Highway
NY	187	187	BRONX	Interstate Highway
NY	MAJOR DEEGAN EXPY	187	BRONX	Interstate Highway
NY	NEW YORK STATE THWY	187	GREENE	Interstate Highway
NY	NEW YORK STATE THWY	187	ORANGE	Interstate Highway
NY	NEW YORK STATE THWY	187	ROCKLAND	Interstate Highway
NY	TAPPAN ZEE BRG	187	ROCKLAND	Interstate Highway
NY	ADIRONDACK NORTHWAY	187	SARATOGA	Interstate Highway
NY	NEW YORK STATE THWY	187	ULSTER	Interstate Highway
NY	NEW YORK STATE THWY	187	WESTCHESTER	Interstate Highway
NY	TAPPAN ZEE BRG	187	WESTCHESTER	Interstate Highway

State	Road Name	Route Sign	County Name	Description
NY	190	190	ALBANY	Interstate Highway
NY	NEW YORK STATE THWY	190	CAYUGA	Interstate Highway
NY	NEW YORK STATE THWY	190	ERIE	Interstate Highway
NY	NEW YORK STATE THWY	190	GENESEE	Interstate Highway
NY	NEW YORK STATE THWY	190	MONROE	Interstate Highway
NY	NEW YORK STATE THWY	190	ONONDAGA	Interstate Highway
NY	NEW YORK STATE THWY	190	ONTARIO	Interstate Highway
NY	190	190	RENSSELAER	Interstate Highway
NY	NEW YORK STATE THWY	190	SENECA	Interstate Highway
NY	NEW ENGLAND THWY	195	BRONX	Interstate Highway
NY	BRUCKNER EXPY	195	BRONX	Interstate Highway
NY	CROSS BRONX EXPY	195	BRONX	Interstate Highway
NY	ALEXANDER HAMILTON BRG	195	BRONX	Interstate Highway
NY	ALEXANDER HAMILTON BRG	195	NEW YORK	Interstate Highway
NY	195	195	NEW YORK	Interstate Highway
NY	GEORGE WASHINGTON BRIDGE - LOWER	195	NEW YORK	Interstate Highway
NY	GEORGE WASHINGTON BRIDGE - UPPER	195	NEW YORK	Interstate Highway
NY	NEW ENGLAND THWY	195	WESTCHESTER	Interstate Highway
NY	1990	1990	ERIE	Interstate Highway
NY	SHERIDAN EXPY	NY 895	BRONX	Other Controlled Access Highway
NY	EAST AVE	SR 96	MONROE	Arterial or Major Collector
NY	BRUCKNER EXPY		BRONX	Arterial or Major Collector
NY	39TH ST		KINGS	Arterial or Major Collector
ОН	1270	1270	FRANKLIN	Interstate Highway
ОН	1271	1271	SUMMIT	Interstate Highway
ОН	1275	1275	HAMILTON	Interstate Highway
ОН	1471	1471	HAMILTON	Interstate Highway
ОН	1475	1475	LUCAS	Interstate Highway
ОН	1475	1475	WOOD	Interstate Highway

State	Road Name	Route Sign	County Name	Description
ОН	1480	1480	LORAIN	Interstate Highway
ОН	1670	1670	FRANKLIN	Interstate Highway
ОН	1675	1675	CLARK	Interstate Highway
ОН	1675	1675	MONTGOMERY	Interstate Highway
ОН	1680	1680	MAHONING	Interstate Highway
ОН	170	170	BELMONT	Interstate Highway
ОН	170	170	CLARK	Interstate Highway
ОН	170	170	FAIRFIELD	Interstate Highway
ОН	170	170	FRANKLIN	Interstate Highway
ОН	170	170	GUERNSEY	Interstate Highway
ОН	170	170	LICKING	Interstate Highway
ОН	170	170	MADISON	Interstate Highway
ОН	170	170	MONTGOMERY	Interstate Highway
ОН	170	170	MUSKINGUM	Interstate Highway
ОН	170	170	PREBLE	Interstate Highway
ОН	171	I 71	ASHLAND	Interstate Highway
ОН	171	I 71	DELAWARE	Interstate Highway
ОН	171	I 71	FRANKLIN	Interstate Highway
ОН	171	I 71	HAMILTON	Interstate Highway
ОН	171	I 71	MORROW	Interstate Highway
ОН	171	I 71	PICKAWAY	Interstate Highway
ОН	171	I 71	RICHLAND	Interstate Highway
ОН	171	I 71	WAYNE	Interstate Highway
ОН	175	175	ALLEN	Interstate Highway
ОН	175	175	AUGLAIZE	Interstate Highway
ОН	175	175	BUTLER	Interstate Highway
ОН	175	175	HAMILTON	Interstate Highway
ОН	175	175	HANCOCK	Interstate Highway
ОН	175	175	LUCAS	Interstate Highway
ОН	175	175	MIAMI	Interstate Highway

State	Road Name	Route Sign	County Name	Description
ОН	175	175	MONTGOMERY	Interstate Highway
ОН	175	175	SHELBY	Interstate Highway
ОН	175	175	WARREN	Interstate Highway
ОН	175	175	WOOD	Interstate Highway
ОН	176	176	MAHONING	Interstate Highway
ОН	177	177	GUERNSEY	Interstate Highway
ОН	180	180	CUYAHOGA	Interstate Highway
ОН	180	180	ERIE	Interstate Highway
ОН	180	180	FULTON	Interstate Highway
ОН	180	180	LORAIN	Interstate Highway
ОН	180	180	LUCAS	Interstate Highway
ОН	180	180	MAHONING	Interstate Highway
ОН	180	180	OTTAWA	Interstate Highway
ОН	180	180	PORTAGE	Interstate Highway
ОН	180	180	SANDUSKY	Interstate Highway
ОН	180	180	SUMMIT	Interstate Highway
ОН	180	180	TRUMBULL	Interstate Highway
ОН	180	180	WILLIAMS	Interstate Highway
ОН	180	180	WOOD	Interstate Highway
ОН	190	190	CUYAHOGA	Interstate Highway
ОН	190	190	LORAIN	Interstate Highway
OK	135	135	CARTER	Interstate Highway
OK	135	135	LOVE	Interstate Highway
OR	1205	1205	CLACKAMAS	Interstate Highway
OR	1205	1205	MULTNOMAH	Interstate Highway
OR	1205	1205	WASHINGTON	Interstate Highway
OR	1405	1405	MULTNOMAH	Interstate Highway
OR	15	15	CLACKAMAS	Interstate Highway
OR	15	15	LANE	Interstate Highway
OR	15	15	LINN	Interstate Highway

State	Road Name	Route Sign	County Name	Description
OR	15	15	MARION	Interstate Highway
OR	15	15	MULTNOMAH	Interstate Highway
OR	15	15	WASHINGTON	Interstate Highway
OR	184	184	MULTNOMAH	Interstate Highway
OR	US 30	US 30	MULTNOMAH	Other Controlled Access Highway
OR	BELMONT ST		MULTNOMAH	Arterial or Major Collector
PA	I 180	I 180	NORTHUMBERLAND	Interstate Highway
PA	1276	1276	BUCKS	Interstate Highway
PA	1283	1283	DAUPHIN	Interstate Highway
PA	1376	1376	MERCER	Interstate Highway
PA	1380	1380	LACKAWANNA	Interstate Highway
PA	1476	1476	DELAWARE	Interstate Highway
PA	1476	1476	LACKAWANNA	Interstate Highway
PA	1476	1476	LEHIGH	Interstate Highway
PA	1476	I 476	LUZERNE	Interstate Highway
PA	1476	1476	MONTGOMERY	Interstate Highway
PA	1676	1676	PHILADELPHIA	Interstate Highway
PA	170	170	WESTMORELAND	Interstate Highway
PA	PENNSYLVANIA TPKE	176	ALLEGHENY	Interstate Highway
PA	PENNSYLVANIA TPKE	176	BUTLER	Interstate Highway
PA	PENNSYLVANIA TPKE	176	CUMBERLAND	Interstate Highway
PA	PENNSYLVANIA TPKE	176	DAUPHIN	Interstate Highway
PA	SCHUYKILL EXPY	176	MONTGOMERY	Interstate Highway
PA	SCHUYKILL EXPY	176	PHILADELPHIA	Interstate Highway
PA	WALT WHITMAN BRG	176	PHILADELPHIA	Interstate Highway
PA	PENNSYLVANIA TPKE	176	WESTMORELAND	Interstate Highway
PA	PENNSYLVANIA TPKE	176	YORK	Interstate Highway
PA	178	178	BERKS	Interstate Highway
PA	178	178	LEBANON	Interstate Highway
PA	178	178	LEHIGH	Interstate Highway

State	Road Name	Route Sign	County Name	Description
PA	178	178	NORTHAMPTON	Interstate Highway
PA	179	179	ALLEGHENY	Interstate Highway
PA	180	180	BUTLER	Interstate Highway
PA	180	180	CARBON	Interstate Highway
PA	180	180	CENTRE	Interstate Highway
PA	180	180	CLARION	Interstate Highway
PA	180	180	CLEARFIELD	Interstate Highway
PA	180	180	CLINTON	Interstate Highway
PA	180	180	COLUMBIA	Interstate Highway
PA	180	180	JEFFERSON	Interstate Highway
PA	180	180	LUZERNE	Interstate Highway
PA	180	180	MERCER	Interstate Highway
PA	180	180	MONROE	Interstate Highway
PA	180	180	MONTOUR	Interstate Highway
PA	180	180	NORTHUMBERLAND	Interstate Highway
PA	180	180	UNION	Interstate Highway
PA	180	180	VENANGO	Interstate Highway
PA	181	I 81	CUMBERLAND	Interstate Highway
PA	181	I 81	DAUPHIN	Interstate Highway
PA	181	I 81	FRANKLIN	Interstate Highway
PA	181	I 81	LACKAWANNA	Interstate Highway
PA	181	I 81	LEBANON	Interstate Highway
PA	I81	I 81	LUZERNE	Interstate Highway
PA	181	I 81	SCHUYLKILL	Interstate Highway
PA	183	183	CUMBERLAND	Interstate Highway
PA	183	183	DAUPHIN	Interstate Highway
PA	183	183	YORK	Interstate Highway
PA	184	184	LACKAWANNA	Interstate Highway
PA	195	195	BUCKS	Interstate Highway
PA	195	195	DELAWARE	Interstate Highway

State	Road Name	Route Sign	County Name	Description
PA	195	195	PHILADELPHIA	Interstate Highway
PA	MARKET ST	SR 114	CUMBERLAND	Arterial or Major Collector
PA	US 1	US 1	BUCKS	Other Controlled Access Highway
PA	US 22	US 22	DAUPHIN	Other Controlled Access Highway
PA	US 30	US 30	YORK	Other Controlled Access Highway
PA	US 322	US 322	DAUPHIN	Other Controlled Access Highway
PA	BATH ST		PHILADELPHIA	Arterial or Major Collector
PA	VARE ST		PHILADELPHIA	Frontage/Service Road
PA	I 95 NB COLLECTOR/DISTRIBUTOR LANE		PHILADELPHIA	Collector/Distributor Lane
RI	l 195	I 195	PROVIDENCE	Interstate Highway
RI	1295	1295	KENT	Interstate Highway
RI	195	195	KENT	Interstate Highway
RI	195	195	PROVIDENCE	Interstate Highway
RI	RI 4	RI 4	KENT	Other Controlled Access Highway
SC	126	126	BERKELEY	Interstate Highway
SC	126	126	BERKELEY	Interstate Highway
SC	126	126	CHARLESTON	Interstate Highway
SC	126	126	DORCHESTER	Interstate Highway
SC	126	126	DORCHESTER	Interstate Highway
SC	126	126	ORANGEBURG	Interstate Highway
SC	1526	1526	BERKELEY	Interstate Highway
SC	1526	1526	CHARLESTON	Interstate Highway
SC	177	177	YORK	Interstate Highway
SC	185	185	CHEROKEE	Interstate Highway
SC	185	185	OCONEE	Interstate Highway
SC	185	185	SPARTANBURG	Interstate Highway
SC	195	195	CLARENDON	Interstate Highway

SC SC SC SC SC SC SC	195 195 195 195 195	195 195 195 195	CLARENDON COLLETON COLLETON DARLINGTON	Interstate Highway Interstate Highway Interstate Highway Interstate Highway
SC SC SC	195 195 195	195	COLLETON DARLINGTON	Interstate Highway
SC SC	195	195	DARLINGTON	
SC SC	195			Interestate Highway
SC		195	DODOUTOTED	interstate righway
	195		DORCHESTER	Interstate Highway
SC		195	FLORENCE	Interstate Highway
	195	195	FLORENCE	Interstate Highway
SC	195	195	HAMPTON	Interstate Highway
SC	195	195	JASPER	Interstate Highway
SC	195	195	ORANGEBURG	Interstate Highway
SC	195	195	ORANGEBURG	Interstate Highway
SC	195	195	SUMTER	Interstate Highway
SC	195	195	SUMTER	Interstate Highway
SC	SR 327	SR 327	FLORENCE	Arterial or Major Collector
TN	124	124	HAMILTON	Interstate Highway
TN	175	175	BRADLEY	Interstate Highway
TN	175	175	HAMILTON	Interstate Highway
TX	I 10	I 10	AUSTIN	Interstate Highway
TX	I 10	I 10	BEXAR	Interstate Highway
TX	110	I 10	CALDWELL	Interstate Highway
TX	110	I 10	CHAMBERS	Interstate Highway
TX	110	I 10	COLORADO	Interstate Highway
TX	I 10	I 10	EL PASO	Interstate Highway
TX	110	I 10	FAYETTE	Interstate Highway
TX	110	I 10	FORT BEND	Interstate Highway
TX	110	I 10	GONZALES	Interstate Highway
TX	110	I 10	GUADALUPE	Interstate Highway
TX	110	I 10	HARRIS	Interstate Highway
TX	110	I 10	HUDSPETH	Interstate Highway
TX	110	I 10	JEFFERSON	Interstate Highway

State	Road Name	Route Sign	County Name	Description
TX	110	I 10	JEFFERSON	Interstate Highway
TX	110	I 10	ORANGE	Interstate Highway
TX	110	I 10	WALLER	Interstate Highway
TX	1110	I 110	EL PASO	Interstate Highway
TX	114	l 14	BELL	Interstate Highway
TX	120	120	DALLAS	Interstate Highway
TX	120	120	EASTLAND	Interstate Highway
TX	120	120	ERATH	Interstate Highway
TX	120	120	KAUFMAN	Interstate Highway
TX	120	120	KAUFMAN	Interstate Highway
TX	120	120	PALO PINTO	Interstate Highway
TX	120	120	PARKER	Interstate Highway
TX	120	120	SMITH	Interstate Highway
TX	120	120	TARRANT	Interstate Highway
TX	120	120	VAN ZANDT	Interstate Highway
TX	120	120	VAN ZANDT	Interstate Highway
TX	130	130	DALLAS	Interstate Highway
TX	TOM LANDRY FWY	130	DALLAS	Interstate Highway
TX	130	130	FRANKLIN	Interstate Highway
TX	130	130	FRANKLIN	Interstate Highway
TX	130	130	HOPKINS	Interstate Highway
TX	130	130	HOPKINS	Interstate Highway
TX	130	130	HUNT	Interstate Highway
TX	130	130	HUNT	Interstate Highway
TX	130	130	PARKER	Interstate Highway
TX	130	130	ROCKWALL	Interstate Highway
TX	130	130	TARRANT	Interstate Highway
TX	TOM LANDRY FWY	130	TARRANT	Interstate Highway
TX	130	130	TITUS	Interstate Highway
TX	1345	1345	DALLAS	Other Controlled Access Highway

State	Road Name	Route Sign	County Name	Description
TX	1345	1345	DALLAS	Interstate Highway
TX	135	135	ATASCOSA	Interstate Highway
TX	135	135	BELL	Interstate Highway
TX	135	135	BEXAR	Interstate Highway
TX	135 LOWER LEVEL	135	BEXAR	Interstate Highway
TX	135 UPPER LEVEL	135	BEXAR	Interstate Highway
TX	135	135	COMAL	Interstate Highway
TX	135	135	COOKE	Interstate Highway
TX	135	135	COOKE	Interstate Highway
TX	135	135	DENTON	Interstate Highway
TX	135	135	DENTON	Interstate Highway
TX	135	135	FALLS	Interstate Highway
TX	135	135	FRIO	Interstate Highway
TX	135	135	GUADALUPE	Interstate Highway
TX	135	135	HAYS	Interstate Highway
TX	135	135	HILL	Interstate Highway
TX	135	135	LA SALLE	Interstate Highway
TX	135	135	MCLENNAN	Interstate Highway
TX	135	135	MEDINA	Interstate Highway
TX	135	135	TRAVIS	Interstate Highway
TX	135	135	WEBB	Interstate Highway
TX	135	135	WILLIAMSON	Interstate Highway
TX	135E	135E	DALLAS	Interstate Highway
TX	135E	135E	DENTON	Interstate Highway
TX	135E	135E	ELLIS	Interstate Highway
TX	135E	135E	HILL	Interstate Highway
TX	135W	135W	DENTON	Interstate Highway
TX	135W	135W	HILL	Interstate Highway
TX	135W	135W	JOHNSON	Interstate Highway
TX	135W	135W	TARRANT	Interstate Highway

State	Road Name	Route Sign	County Name	Description
TX	137	137	BEXAR	Interstate Highway
TX	1410	I 410	BEXAR	Interstate Highway
TX	145	145	DALLAS	Interstate Highway
TX	145	145	ELLIS	Interstate Highway
TX	145	145	FREESTONE	Interstate Highway
TX	145	145	GALVESTON	Interstate Highway
TX	145	145	HARRIS	Interstate Highway
TX	145	145	LEON	Interstate Highway
TX	145	145	MADISON	Interstate Highway
TX	145	145	MONTGOMERY	Interstate Highway
TX	145	145	NAVARRO	Interstate Highway
TX	145	145	WALKER	Interstate Highway
TX	1610	1610	HARRIS	Interstate Highway
TX	1635	1635	DALLAS	Interstate Highway
TX	169	169	FORT BEND	Interstate Highway
TX	169	169	HARRIS	Interstate Highway
TX	169	169	MONTGOMERY	Interstate Highway
TX	169W	I 69W	WEBB	Interstate Highway
TX	1820	1820	TARRANT	Interstate Highway
TX	TX 146	TX 146	HARRIS	Other Controlled Access Highway
TX	TX 183	TX 183	DALLAS	Other Controlled Access Highway
TX	AIRPORT FWY	TX 183	TARRANT	Other Controlled Access Highway
тх	TX 225	TX 225	HARRIS	Other Controlled Access Highway
TX	TX 288	TX 288	HARRIS	Other Controlled Access Highway
TX	GULF ST	TX 380	JEFFERSON	Arterial or Major Collector
TX	US 290	US 290	HARRIS	Other Controlled Access Highway
TX	US 57	US 57	FRIO	Arterial or Major Collector

State	Road Name	Route Sign	County Name	Description
TX	SAUNDERS ST	US 59	WEBB	Arterial or Major Collector
TX	US 67	US 67	DALLAS	Other Controlled Access Highway
тх	US 75	US 75	COLLIN	Other Controlled Access Highway
TX	US 75	US 75	COLLIN	Other Controlled Access Highway
TX	US 75	US 75	DALLAS	Other Controlled Access Highway
TX	US 80	US 80	DALLAS	Other Controlled Access Highway
TX	PRESIDENT GEORGE BUSH TPKE		DALLAS	Other Controlled Access Highway
TX	DALLAS NORTH TOLLWAY		DALLAS	Other Controlled Access Highway
TX	AIRWAY BLVD		EL PASO	Arterial or Major Collector
TX	TROWBRIDGE DR		EL PASO	Arterial or Major Collector
TX	HARDY TOLL RD		HARRIS	Other Controlled Access Highway
TX	LOCKWOOD DR		HARRIS	Arterial or Major Collector
TX	WILL CLAYTON PKWY		HARRIS	Arterial or Major Collector
UT	I 15	I 15	BOX ELDER	Interstate Highway
UT	115	l 15	DAVIS	Interstate Highway
UT	115	I 15	JUAB	Interstate Highway
UT	115	l 15	SALT LAKE	Interstate Highway
UT	115	I 15	UTAH	Interstate Highway
UT	115	I 15	WEBER	Interstate Highway
UT	1215	I 215	DAVIS	Interstate Highway
UT	1215	1215	SALT LAKE	Interstate Highway
UT	180	180	SALT LAKE	Interstate Highway
UT	180	180	TOOELE	Interstate Highway
UT	184	184	BOX ELDER	Interstate Highway
UT	184	184	WEBER	Interstate Highway
UT	SR 36	SR 36	TOOELE	Arterial or Major Collector

State	Road Name	Route Sign	County Name	Description
UT	E 6200 S		SALT LAKE	Arterial or Major Collector
VA	BELTLINE EXPY	I 195	RICHMOND CITY	Interstate Highway
VA	1295	1295	HENRICO	Interstate Highway
VA	1295	1295	PRINCE GEORGE	Interstate Highway
VA	1395	1395	ALEXANDRIA	Interstate Highway
VA	1395	1395	ARLINGTON	Interstate Highway
VA	1395	1395	FAIRFAX	Interstate Highway
VA	1495	1495	FAIRFAX	Interstate Highway
VA	164	164	RICHMOND CITY	Interstate Highway
VA	166	I 66	ARLINGTON	Interstate Highway
VA	166	I 66	FAIRFAX	Interstate Highway
VA	185	185	PETERSBURG	Interstate Highway
VA	195	195	ALEXANDRIA	Interstate Highway
VA	195	195	CAROLINE	Interstate Highway
VA	195	195	CHESTERFIELD	Interstate Highway
VA	195	195	COLONIAL HEIGHTS	Interstate Highway
VA	195	195	EMPORIA	Interstate Highway
VA	195	195	FAIRFAX	Interstate Highway
VA	195	195	FREDERICKSBURG	Interstate Highway
VA	195	195	GREENSVILLE	Interstate Highway
VA	195	195	HANOVER	Interstate Highway
VA	195	195	HENRICO	Interstate Highway
VA	195	195	PETERSBURG	Interstate Highway
VA	195	195	PRINCE GEORGE	Interstate Highway
VA	195	195	PRINCE WILLIAM	Interstate Highway
VA	195	195	RICHMOND CITY	Interstate Highway
VA	195	195	SPOTSYLVANIA	Interstate Highway
VA	195	195	STAFFORD	Interstate Highway
VA	195	195	SUSSEX	Interstate Highway
WA	1205	1205	CLARK	Interstate Highway

State	Road Name	Route Sign	County Name	Description
WA	1405	1405	KING	Interstate Highway
WA	1405	1405	SNOHOMISH	Interstate Highway
WA	15	15	CLARK	Interstate Highway
WA	15	15	COWLITZ	Interstate Highway
WA	15	15	KING	Interstate Highway
WA	15	15	LEWIS	Interstate Highway
WA	15	15	PIERCE	Interstate Highway
WA	15	15	SNOHOMISH	Interstate Highway
WA	15	15	THURSTON	Interstate Highway
WA	1705	1705	PIERCE	Interstate Highway
WA	190	190	KING	Interstate Highway
WA	190	190	SPOKANE	Interstate Highway
WA	SR 167	SR 167	KING	Other Controlled Access Highway
WA	SR 18	SR 18	KING	Other Controlled Access Highway
WA	SR 518	SR 518	KING	Other Controlled Access Highway
WA	US 2	US 2	SPOKANE	Other Controlled Access Highway
WI	141	141	KENOSHA	Interstate Highway
WI	141	I 41	MILWAUKEE	Interstate Highway
WI	141	I 41	RACINE	Interstate Highway
WI	141	I 41	WASHINGTON	Interstate Highway
WI	141	I 41	WAUKESHA	Interstate Highway
WI	143	143	MILWAUKEE	Interstate Highway
WI	143	143	WAUKESHA	Interstate Highway
WI	194	194	MILWAUKEE	Interstate Highway
WI	194	194	WAUKESHA	Interstate Highway
WY	125	125	LARAMIE	Interstate Highway
WY	180	180	ALBANY	Interstate Highway
WY	180	180	LARAMIE	Interstate Highway

Appendix E: List of Zero-Emission Freight Corridors in Phase 2

State	Road Name	Route Sign	County Name	Description
AL	I 10	I 10	BALDWIN	Interstate Highway
AL	I 10	I 10	MOBILE	Interstate Highway
AL	I 165	I 165	MOBILE	Interstate Highway
AL	120	120	CALHOUN	Interstate Highway
AL	120	120	CLEBURNE	Interstate Highway
AL	120	120	ST. CLAIR	Interstate Highway
AL	120	120	TALLADEGA	Interstate Highway
AL	165	165	BALDWIN	Interstate Highway
AL	165	165	BUTLER	Interstate Highway
AL	165	165	CONECUH	Interstate Highway
AL	165	165	ESCAMBIA	Interstate Highway
AL	165	165	LOWNDES	Interstate Highway
AL	165	165	MOBILE	Interstate Highway
AL	165	165	MONTGOMERY	Interstate Highway
AL	185	185	CHAMBERS	Interstate Highway
AL	185	185	LEE	Interstate Highway
AL	185	185	MACON	Interstate Highway
AL	185	185	MONTGOMERY	Interstate Highway
AZ	110	I 10	COCHISE	Interstate Highway
AZ	I 10	I 10	LA PAZ	Interstate Highway
AZ	I 10	I 10	MARICOPA	Interstate Highway
AZ	I 10	I 10	PIMA	Interstate Highway
AZ	I 10	I 10	PINAL	Interstate Highway
AZ	l 15	l 15	MOHAVE	Interstate Highway
AZ	117	l 17	MARICOPA	Interstate Highway
AZ	I 19	I 19	PIMA	Interstate Highway

State	Road Name	Route Sign	County Name	Description
AZ	SR 51	SR 51	MARICOPA	Other Controlled Access Highway
CA	SANTA MONICA FWY	I 10	LOS ANGELES	Interstate Highway
CA	110	I 10	LOS ANGELES	Interstate Highway
CA	110	I 10	RIVERSIDE	Interstate Highway
CA	110	I 10	SAN BERNARDINO	Interstate Highway
CA	I 105	I 105	LOS ANGELES	Interstate Highway
CA	HARBOR FREEWAY	I 110	LOS ANGELES	Interstate Highway
CA	I 15	I 15	RIVERSIDE	Interstate Highway
CA	I 15	I 15	SAN BERNARDINO	Interstate Highway
CA	I 15	I 15	SAN DIEGO	Interstate Highway
CA	1205	1205	ALAMEDA	Interstate Highway
CA	1205	1205	SAN JOAQUIN	Interstate Highway
CA	1210	1210	LOS ANGELES	Interstate Highway
CA	1215	1215	RIVERSIDE	Interstate Highway
CA	1215	1215	SAN BERNARDINO	Interstate Highway
CA	1238	1238	ALAMEDA	Interstate Highway
CA	1280	1280	SAN FRANCISCO	Interstate Highway
CA	1280	1280	SAN MATEO	Interstate Highway
CA	1280	1280	SANTA CLARA	Interstate Highway
CA	1380	1380	SAN MATEO	Interstate Highway
CA	SAN DIEGO FWY	1405	LOS ANGELES	Interstate Highway
CA	SAN DIEGO FWY	1405	ORANGE	Interstate Highway
CA	15	15	COLUSA	Interstate Highway
CA	15	15	FRESNO	Interstate Highway
CA	15	15	GLENN	Interstate Highway
CA	15	15	KERN	Interstate Highway
CA	15	15	KINGS	Interstate Highway
CA	15	15	LOS ANGELES	Interstate Highway
CA	15	15	MERCED	Interstate Highway
CA	SAN DIEGO FWY	15	ORANGE	Interstate Highway

State	Road Name	Route Sign	County Name	Description
CA	15	15	ORANGE	Interstate Highway
CA	15	15	SACRAMENTO	Interstate Highway
CA	SAN DIEGO FWY	15	SAN DIEGO	Interstate Highway
CA	15 LOCAL BYPASS LANES	15	SAN DIEGO	Interstate Highway
CA	15	15	SAN DIEGO	Interstate Highway
CA	15	15	SAN JOAQUIN	Interstate Highway
CA	15	15	SHASTA	Interstate Highway
CA	15	15	SISKIYOU	Interstate Highway
CA	15	15	STANISLAUS	Interstate Highway
CA	15	15	TEHAMA	Interstate Highway
CA	15	15	YOLO	Interstate Highway
CA	1505	1505	SOLANO	Interstate Highway
CA	1580	1580	ALAMEDA	Interstate Highway
CA	1580	1580	CONTRA COSTA	Interstate Highway
CA	1580	1580	MARIN	Interstate Highway
CA	1580	1580	SAN JOAQUIN	Interstate Highway
CA	1605	1605	LOS ANGELES	Interstate Highway
CA	1605	1605	ORANGE	Interstate Highway
CA	1680	1680	ALAMEDA	Interstate Highway
CA	1680	1680	CONTRA COSTA	Interstate Highway
CA	1680	1680	SANTA CLARA	Interstate Highway
CA	1680	1680	SOLANO	Interstate Highway
CA	1710	1710	LOS ANGELES	Interstate Highway
CA	1780	1780	SOLANO	Interstate Highway
CA	18	18	SAN DIEGO	Interstate Highway
CA	180	180	ALAMEDA	Interstate Highway
CA	180	180	CONTRA COSTA	Interstate Highway
CA	180	180	NAPA	Interstate Highway
CA	180	180	NEVADA	Interstate Highway
CA	180	180	PLACER	Interstate Highway

State	Road Name	Route Sign	County Name	Description
CA	180	180	SACRAMENTO	Interstate Highway
CA	180	180	SAN FRANCISCO	Interstate Highway
CA	180	180	SIERRA	Interstate Highway
CA	180	180	SOLANO	Interstate Highway
CA	180	180	YOLO	Interstate Highway
CA	1805	1805	SAN DIEGO	Interstate Highway
CA	15 LOCAL BYPASS LANES	1805	SAN DIEGO	Interstate Highway
CA	1880	1880	ALAMEDA	Interstate Highway
CA	1880	1880	SANTA CLARA	Interstate Highway
CA	1980	1980	ALAMEDA	Interstate Highway
CA	SR 120	SR 120	SAN JOAQUIN	Other Controlled Access Highway
CA	SR 134	SR 134	LOS ANGELES	Other Controlled Access Highway
CA	SR 14	SR 14	LOS ANGELES	Other Controlled Access Highway
CA	SR 170	SR 170	LOS ANGELES	Other Controlled Access Highway
CA	SR 22	SR 22	ORANGE	Other Controlled Access Highway
CA	SR 23	SR 23	VENTURA	Other Controlled Access Highway
CA	SR 4	SR 4	SAN JOAQUIN	Other Controlled Access Highway
CA	SR 47	SR 47	LOS ANGELES	Other Controlled Access Highway
CA	COSTA MESA FWY	SR 55	ORANGE	Other Controlled Access Highway
CA	SR 57	SR 57	LOS ANGELES	Other Controlled Access Highway
CA	SR 57	SR 57	ORANGE	Other Controlled Access Highway
CA	SR 58	SR 58	KERN	Other Controlled Access Highway
CA	POMONA FWY	SR 60	LOS ANGELES	Other Controlled Access Highway

State	Road Name	Route Sign	County Name	Description
CA	SR 60	SR 60	LOS ANGELES	Other Controlled Access Highway
CA	SR 60	SR 60	RIVERSIDE	Other Controlled Access Highway
CA	POMONA FWY	SR 60	RIVERSIDE	Other Controlled Access Highway
CA	POMONA FWY	SR 60	SAN BERNARDINO	Other Controlled Access Highway
CA	SR 71	SR 71	LOS ANGELES	Other Controlled Access Highway
CA	LONG BEACH FWY	SR 710	LOS ANGELES	Other Controlled Access Highway
CA	SR 91	SR 91	LOS ANGELES	Other Controlled Access Highway
CA	SR 91	SR 91	ORANGE	Other Controlled Access Highway
CA	SR 91	SR 91	RIVERSIDE	Other Controlled Access Highway
CA	SR 99	SR 99	KERN	Other Controlled Access Highway
CA	SR 99	SR 99	MADERA	Other Controlled Access Highway
CA	SR 99	SR 99	MERCED	Other Controlled Access Highway
CA	SR 99	SR 99	MERCED	Arterial or Major Collector
CA	SR 99	SR 99	SACRAMENTO	Other Controlled Access Highway
CA	SR 99	SR 99	SAN JOAQUIN	Other Controlled Access Highway
CA	SR 99	SR 99	STANISLAUS	Other Controlled Access Highway
CA	US 101	US 101	LOS ANGELES	Other Controlled Access Highway
CA	US 101	US 101	SAN FRANCISCO	Other Controlled Access Highway
CA	US 101	US 101	SAN MATEO	Other Controlled Access Highway

State	Road Name	Route Sign	County Name	Description
CA	US 101	US 101	SANTA CLARA	Other Controlled Access Highway
CA	US 101	US 101	VENTURA	Other Controlled Access Highway
CA	US 50	US 50	SACRAMENTO	Other Controlled Access Highway
CA	US 50	US 50	YOLO	Other Controlled Access Highway
CA	I 580 TRUCK LANE		ALAMEDA	Express Lane (Truck Only)
CA	I 5 - TRUCK ROUTE S		LOS ANGELES	Express Lane (Truck Route)
CA	I 5 - TRUCK ROUTE N		LOS ANGELES	Express Lane (Truck Route)
CA	I 215 / SR 60 TRUCK LANE		RIVERSIDE	Express Lane (Truck Route)
CA	POMERADO RD		SAN DIEGO	Arterial or Major Collector
CA	LAUREL ST		SAN DIEGO	Arterial or Major Collector
CA	GRAPE ST		SAN DIEGO	Arterial or Major Collector
CA	HAWTHORNE ST		SAN DIEGO	Arterial or Major Collector
CA	CESAR CHAVEZ ST		SAN FRANCISCO	Arterial or Major Collector
CA	ROTH RD		SAN JOAQUIN	Arterial or Major Collector
CA	LAS POSAS RD		VENTURA	Arterial or Major Collector
СО	1225	1225	ADAMS	Interstate Highway
СО	1225	1225	ARAPAHOE	Interstate Highway
СО	1225	1225	DENVER	Interstate Highway
СО	125	125	ADAMS	Interstate Highway
СО	125	125	ARAPAHOE	Interstate Highway
СО	125	125	BROOMFIELD	Interstate Highway
CO	125	125	DENVER	Interstate Highway
СО	125	125	DOUGLAS	Interstate Highway
CO	125	125	EL PASO	Interstate Highway
CO	125	125	LARIMER	Interstate Highway
CO	125	125	WELD	Interstate Highway
CO	1270	1270	ADAMS	Interstate Highway
CO	1270	1270	DENVER	Interstate Highway

State	Road Name	Route Sign	County Name	Description
СО	170	170	ADAMS	Interstate Highway
СО	170	170	DENVER	Interstate Highway
СО	170	170	JEFFERSON	Interstate Highway
СО	176	176	ADAMS	Interstate Highway
СО	176	176	DENVER	Interstate Highway
СО	176	176	JEFFERSON	Interstate Highway
CT	1291	I 291	HARTFORD	Interstate Highway
CT	1684	1684	FAIRFIELD	Interstate Highway
CT	184	184	HARTFORD	Interstate Highway
CT	184	184	TOLLAND	Interstate Highway
СТ	184	184	WINDHAM	Interstate Highway
CT	190	190	TOLLAND	Interstate Highway
СТ	191	191	HARTFORD	Interstate Highway
СТ	191	191	MIDDLESEX	Interstate Highway
СТ	191	191	NEW HAVEN	Interstate Highway
СТ	195	195	FAIRFIELD	Interstate Highway
СТ	195	195	MIDDLESEX	Interstate Highway
CT	195	195	NEW HAVEN	Interstate Highway
СТ	195	195	NEW LONDON	Interstate Highway
DC	1295	1295	DISTRICT OF COLUMBIA	Interstate Highway
DC	1395	1395	DISTRICT OF COLUMBIA	Interstate Highway
DC	166	166	DISTRICT OF COLUMBIA	Interstate Highway
DC	1695	1695	DISTRICT OF COLUMBIA	Interstate Highway
DE	1295	1295	NEW CASTLE	Interstate Highway
DE	1495	1495	NEW CASTLE	Interstate Highway
DE	195	195	NEW CASTLE	Interstate Highway
FL	I 10	I 10	BAKER	Interstate Highway
FL	I 10	I 10	COLUMBIA	Interstate Highway

State	Road Name	Route Sign	County Name	Description
FL	110	I 10	DUVAL	Interstate Highway
FL	I 10	I 10	ESCAMBIA	Interstate Highway
FL	110	I 10	GADSDEN	Interstate Highway
FL	110	I 10	HOLMES	Interstate Highway
FL	110	I 10	JACKSON	Interstate Highway
FL	110	I 10	JEFFERSON	Interstate Highway
FL	110	I 10	LEON	Interstate Highway
FL	110	I 10	MADISON	Interstate Highway
FL	110	I 10	NASSAU	Interstate Highway
FL	110	I 10	OKALOOSA	Interstate Highway
FL	110	I 10	SANTA ROSA	Interstate Highway
FL	110	I 10	SUWANNEE	Interstate Highway
FL	110	I 10	WALTON	Interstate Highway
FL	110	I 10	WASHINGTON	Interstate Highway
FL	I 110	I 110	ESCAMBIA	Interstate Highway
FL	1295	1295	DUVAL	Interstate Highway
FL	1595	I 595	BROWARD	Interstate Highway
FL	175	175	BROWARD	Interstate Highway
FL	175	175	MIAMI-DADE	Interstate Highway
FL	195	195	BREVARD	Interstate Highway
FL	195	195	BROWARD	Interstate Highway
FL	195	195	DUVAL	Interstate Highway
FL	195	195	FLAGLER	Interstate Highway
FL	195	195	INDIAN RIVER	Interstate Highway
FL	195	195	MARTIN	Interstate Highway
FL	195	195	MIAMI-DADE	Interstate Highway
FL	195	195	NASSAU	Interstate Highway
FL	195	195	PALM BEACH	Interstate Highway
FL	195	195	ST. JOHNS	Interstate Highway
FL	195	195	ST. LUCIE	Interstate Highway

State	Road Name	Route Sign	County Name	Description
FL	195	195	VOLUSIA	Interstate Highway
GA	I 16	I 16	BIBB	Interstate Highway
GA	I 16	I 16	BLECKLEY	Interstate Highway
GA	I 16	I 16	BRYAN	Interstate Highway
GA	I 16	I 16	BULLOCH	Interstate Highway
GA	I 16	I 16	CANDLER	Interstate Highway
GA	I 16	I 16	CHATHAM	Interstate Highway
GA	I 16	I 16	EFFINGHAM	Interstate Highway
GA	I 16	I 16	EMANUEL	Interstate Highway
GA	I 16	I 16	LAURENS	Interstate Highway
GA	I 16	I 16	TREUTLEN	Interstate Highway
GA	I 16	I 16	TWIGGS	Interstate Highway
GA	120	120	CARROLL	Interstate Highway
GA	120	120	COBB	Interstate Highway
GA	120	120	DEKALB	Interstate Highway
GA	120	120	DOUGLAS	Interstate Highway
GA	120	120	FULTON	Interstate Highway
GA	120	120	HARALSON	Interstate Highway
GA	120	120	MORGAN	Interstate Highway
GA	120	120	NEWTON	Interstate Highway
GA	120	120	ROCKDALE	Interstate Highway
GA	120	120	WALTON	Interstate Highway
GA	1285	1285	CLAYTON	Interstate Highway
GA	1285	1285	СОВВ	Interstate Highway
GA	1285	1285	DEKALB	Interstate Highway
GA	1285	1285	FULTON	Interstate Highway
GA	1475	1475	BIBB	Interstate Highway
GA	1475	1475	MONROE	Interstate Highway
GA	1516	1516	СНАТНАМ	Interstate Highway
GA	1575	1575	СОВВ	Interstate Highway

State	Road Name	Route Sign	County Name	Description
GA	1675	1675	CLAYTON	Interstate Highway
GA	1675	1675	DEKALB	Interstate Highway
GA	1675	1675	HENRY	Interstate Highway
GA	175	175	BARTOW	Interstate Highway
GA	175	175	BIBB	Interstate Highway
GA	175	175	BUTTS	Interstate Highway
GA	175	175	CATOOSA	Interstate Highway
GA	175	175	CHEROKEE	Interstate Highway
GA	175	175	CLAYTON	Interstate Highway
GA	175	175	COBB	Interstate Highway
GA	175	175	FULTON	Interstate Highway
GA	175	175	GORDON	Interstate Highway
GA	175	175	HENRY	Interstate Highway
GA	175	175	LAMAR	Interstate Highway
GA	175	175	MONROE	Interstate Highway
GA	175	175	SPALDING	Interstate Highway
GA	175	175	WHITFIELD	Interstate Highway
GA	185	185	BANKS	Interstate Highway
GA	185	185	BARROW	Interstate Highway
GA	185	185	CLAYTON	Interstate Highway
GA	185	185	COWETA	Interstate Highway
GA	185	185	DEKALB	Interstate Highway
GA	185	185	FRANKLIN	Interstate Highway
GA	185	185	FULTON	Interstate Highway
GA	185	185	GWINNETT	Interstate Highway
GA	185	185	HARRIS	Interstate Highway
GA	185	185	HART	Interstate Highway
GA	185	185	JACKSON	Interstate Highway
GA	185	185	MERIWETHER	Interstate Highway
GA	185	185	TROUP	Interstate Highway

State	Road Name	Route Sign	County Name	Description
GA	195	195	BRYAN	Interstate Highway
GA	195	195	CAMDEN	Interstate Highway
GA	195	195	СНАТНАМ	Interstate Highway
GA	195	195	EFFINGHAM	Interstate Highway
GA	195	195	GLYNN	Interstate Highway
GA	195	195	LIBERTY	Interstate Highway
GA	195	195	MCINTOSH	Interstate Highway
GA	1985	1985	GWINNETT	Interstate Highway
GA	SR 16	SR 16	BUTTS	Arterial or Major Collector
IA	180	180	ADAIR	Interstate Highway
IA	180	180	CASS	Interstate Highway
IA	180	180	CEDAR	Interstate Highway
IA	180	180	DALLAS	Interstate Highway
IA	180	180	IOWA	Interstate Highway
IA	180	180	JASPER	Interstate Highway
IA	180	180	JOHNSON	Interstate Highway
IA	180	180	MADISON	Interstate Highway
IA	180	180	POLK	Interstate Highway
IA	180	180	POTTAWATTAMIE	Interstate Highway
IA	180	180	POWESHIEK	Interstate Highway
IA	180	180	SCOTT	Interstate Highway
IL	KENNEDY EXPY	I 190	COOK	Interstate Highway
IL	1255	1255	MONROE	Interstate Highway
IL	1270	1270	MADISON	Interstate Highway
IL	1290	1290	СООК	Interstate Highway
IL	1290	1290	DUPAGE	Interstate Highway
IL	1294	1294	СООК	Interstate Highway
IL	1294	1294	DUPAGE	Interstate Highway
IL	1294	1294	LAKE	Interstate Highway
IL	1355	1355	СООК	Interstate Highway

State	Road Name	Route Sign	County Name	Description
IL	1355	1355	DUPAGE	Interstate Highway
IL	1355	1355	WILL	Interstate Highway
IL	139	139	LASALLE	Interstate Highway
IL	155	155	СООК	Interstate Highway
IL	155	155	DUPAGE	Interstate Highway
IL	155	155	GRUNDY	Interstate Highway
IL	155	155	LIVINGSTON	Interstate Highway
IL	155	155	LOGAN	Interstate Highway
IL	155	155	MACOUPIN	Interstate Highway
IL	155	155	MADISON	Interstate Highway
IL	155	155	MCLEAN	Interstate Highway
IL	155	155	MONTGOMERY	Interstate Highway
IL	155	155	SANGAMON	Interstate Highway
IL	155	155	ST. CLAIR	Interstate Highway
IL	155	155	WILL	Interstate Highway
IL	157	157	СООК	Interstate Highway
IL	157	157	WILL	Interstate Highway
IL	170	170	BOND	Interstate Highway
IL	170	170	CLARK	Interstate Highway
IL	170	170	CUMBERLAND	Interstate Highway
IL	170	170	EFFINGHAM	Interstate Highway
IL	170	170	FAYETTE	Interstate Highway
IL	170	170	MADISON	Interstate Highway
IL	170	170	ST. CLAIR	Interstate Highway
IL	180	180	BUREAU	Interstate Highway
IL	180	180	СООК	Interstate Highway
IL	180	180	GRUNDY	Interstate Highway
IL	180	180	HENRY	Interstate Highway
IL	180	180	LASALLE	Interstate Highway
IL	180	180	ROCK ISLAND	Interstate Highway

State	Road Name	Route Sign	County Name	Description
IL	180	180	WILL	Interstate Highway
IL	188	188	СООК	Interstate Highway
IL	188	188	DUPAGE	Interstate Highway
IL	188	188	KANE	Interstate Highway
IL	190	190	BOONE	Interstate Highway
IL	190	190	СООК	Interstate Highway
IL	KENNEDY EXPY	190	СООК	Interstate Highway
IL	190	190	KANE	Interstate Highway
IL	190	190	MCHENRY	Interstate Highway
IL	KENNEDY EXPY	194	СООК	Interstate Highway
IL	194	194	СООК	Interstate Highway
IL	194	194	LAKE	Interstate Highway
IN	165	165	JASPER	Interstate Highway
IN	165	165	LAKE	Interstate Highway
IN	165	165	NEWTON	Interstate Highway
IN	165	165	TIPPECANOE	Interstate Highway
IN	165	165	WHITE	Interstate Highway
IN	170	170	CLAY	Interstate Highway
IN	170	170	HANCOCK	Interstate Highway
IN	170	170	HENDRICKS	Interstate Highway
IN	170	170	HENRY	Interstate Highway
IN	170	170	MARION	Interstate Highway
IN	170	170	MORGAN	Interstate Highway
IN	170	170	PUTNAM	Interstate Highway
IN	170	170	VIGO	Interstate Highway
IN	170	170	WAYNE	Interstate Highway
IN	180	180	ELKHART	Interstate Highway
IN	180	180	LAGRANGE	Interstate Highway
IN	180	180	LAKE	Interstate Highway
IN	180	180	LAPORTE	Interstate Highway

State	Road Name	Route Sign	County Name	Description
IN	180	180	PORTER	Interstate Highway
IN	180	180	ST. JOSEPH	Interstate Highway
IN	180	180	STEUBEN	Interstate Highway
IN	190	190	LAKE	Interstate Highway
IN	194	194	LAKE	Interstate Highway
IN	194	194	LAPORTE	Interstate Highway
IN	194	194	PORTER	Interstate Highway
KY	175	175	KENTON	Interstate Highway
LA	I 10	I 10	ACADIA	Interstate Highway
LA	I 10	I 10	ASCENSION	Interstate Highway
LA	I 10	I 10	CALCASIEU	Interstate Highway
LA	I 10	I 10	EAST BATON ROUGE	Interstate Highway
LA	I 10	I 10	IBERVILLE	Interstate Highway
LA	I 10	I 10	JEFFERSON	Interstate Highway
LA	I 10	I 10	JEFFERSON DAVIS	Interstate Highway
LA	I 10	I 10	LAFAYETTE	Interstate Highway
LA	I 10	I 10	ORLEANS	Interstate Highway
LA	I 10	I 10	ST. CHARLES	Interstate Highway
LA	I 10	I 10	ST. JAMES	Interstate Highway
LA	I 10	I 10	ST. JOHN THE BAPTIST	Interstate Highway
LA	I 10	I 10	ST. MARTIN	Interstate Highway
LA	I 10	I 10	ST. TAMMANY	Interstate Highway
LA	I 10	I 10	WEST BATON ROUGE	Interstate Highway
MA	1290	1290	MIDDLESEX	Interstate Highway
MA	1290	1290	WORCESTER	Interstate Highway
MA	1291	1291	HAMPDEN	Interstate Highway
MA	1495	1495	ESSEX	Interstate Highway
MA	1495	1495	MIDDLESEX	Interstate Highway
MA	1495	1495	WORCESTER	Interstate Highway
MA	184	184	WORCESTER	Interstate Highway

State	Road Name	Route Sign	County Name	Description
MA	MASSACHUSETTS TPKE	190	MIDDLESEX	Interstate Highway
MA	MASSACHUSETTS TPKE	190	SUFFOLK	Interstate Highway
MA	MASSACHUSETTS TPKE	190	WORCESTER	Interstate Highway
MA	191	191	HAMPDEN	Interstate Highway
MA	193	193	ESSEX	Interstate Highway
MA	193	193	MIDDLESEX	Interstate Highway
MA	193	193	NORFOLK	Interstate Highway
MA	193	193	SUFFOLK	Interstate Highway
MA	I 93 N	193 N	MIDDLESEX	Interstate Highway
MA	I 93 N	193 N	SUFFOLK	Interstate Highway
MA	I 95	195	BRISTOL	Interstate Highway
MA	I 95	195	ESSEX	Interstate Highway
MA	I 95	195	MIDDLESEX	Interstate Highway
MA	I 95	195	NORFOLK	Interstate Highway
MA	MA 1A	MA 1A	SUFFOLK	Other Controlled Access Highway
MA	MA 2	MA 2	MIDDLESEX	Other Controlled Access Highway
MA	HARBORSIDE DR		SUFFOLK	Arterial or Major Collector
MD	I 195	I 195	ANNE ARUNDEL	Interstate Highway
MD	I 195	I 195	BALTIMORE	Interstate Highway
MD	1270	1270	MONTGOMERY	Interstate Highway
MD	I 270 - EXPRESS LANES	1270	MONTGOMERY	Interstate Highway
MD	1270 S	1270 S	MONTGOMERY	Interstate Highway
MD	1295	1295	PRINCE GEORGE'S	Interstate Highway
MD	1370	1370	MONTGOMERY	Interstate Highway
MD	1395	1395	BALTIMORE CITY	Interstate Highway
MD	1495	1495	MONTGOMERY	Interstate Highway
MD	1495	1495	PRINCE GEORGE'S	Interstate Highway
MD	I 695	1695	ANNE ARUNDEL	Interstate Highway
MD	1695	1695	ANNE ARUNDEL	Other Controlled Access Highway

State	Road Name	Route Sign	County Name	Description
MD	1695	I 695	BALTIMORE	Interstate Highway
MD	170	170	BALTIMORE	Interstate Highway
MD	170	170	BALTIMORE CITY	Interstate Highway
MD	170	170	CARROLL	Interstate Highway
MD	170	170	FREDERICK	Interstate Highway
MD	170	170	HOWARD	Interstate Highway
MD	1795	I 795	BALTIMORE	Interstate Highway
MD	181	181	WASHINGTON	Interstate Highway
MD	183	183	BALTIMORE	Interstate Highway
dD	JONES FALLS EXPY	183	BALTIMORE	Interstate Highway
ИD	183	183	BALTIMORE CITY	Interstate Highway
MD	1895	1895	ANNE ARUNDEL	Interstate Highway
4D	1895	1895	BALTIMORE	Interstate Highway
MD	1895	1895	BALTIMORE CITY	Interstate Highway
MD	1895	1895	HOWARD	Interstate Highway
MD	195	195	BALTIMORE	Interstate Highway
MD	195	195	BALTIMORE CITY	Interstate Highway
MD	195	195	CECIL	Interstate Highway
MD	195	195	HARFORD	Interstate Highway
MD	195	195	HOWARD	Interstate Highway
MD	195	195	PRINCE GEORGE'S	Interstate Highway
MD	197	197	ANNE ARUNDEL	Interstate Highway
MD	197	197	ANNE ARUNDEL	Other Controlled Access Highway
MD	MD 100	MD 100	ANNE ARUNDEL	Other Controlled Access Highway
MD	MD 100	MD 100	HOWARD	Other Controlled Access Highway
MD	WATERLOO RD	MD 175	HOWARD	Arterial or Major Collector
MD	BALTIMORE-WASHINGTON PKWY	MD 295	ANNE ARUNDEL	Other Controlled Access Highway
MD	MD 995A	MD 995A	ANNE ARUNDEL	Arterial or Major Collector

State	Road Name	Route Sign	County Name	Description
MD	US 50	US 50	ANNE ARUNDEL	Other Controlled Access Highway
MD	US 50	US 50	ANNE ARUNDEL	Interstate Highway
MD	US 50	US 50	PRINCE GEORGE'S	Interstate Highway
MD	US 50	US 50	PRINCE GEORGE'S	Other Controlled Access Highway
MD	US 50	US 50	QUEEN ANNE'S	Other Controlled Access Highway
MD	AVIATION BLVD		ANNE ARUNDEL	Arterial or Major Collector
MD	HANOVER ST		BALTIMORE CITY	Arterial or Major Collector
MD	1270 - LOCAL LANES		MONTGOMERY	Interstate Highway
ME	1295	1295	CUMBERLAND	Interstate Highway
ME	195	195	CUMBERLAND	Interstate Highway
ME	195	195	YORK	Interstate Highway
MI	l 194	I 194	CALHOUN	Interstate Highway
MI	1275	1275	MONROE	Interstate Highway
MI	1275	1275	WAYNE	Interstate Highway
MI	169	169	CALHOUN	Interstate Highway
MI	1696	1696	МАСОМВ	Interstate Highway
MI	1696	I 696	OAKLAND	Interstate Highway
MI	175	175	MONROE	Interstate Highway
MI	175	175	OAKLAND	Interstate Highway
MI	175	175	WAYNE	Interstate Highway
MI	194	194	BERRIEN	Interstate Highway
MI	194	194	CALHOUN	Interstate Highway
MI	194	194	JACKSON	Interstate Highway
MI	194	194	KALAMAZOO	Interstate Highway
MI	194	194	WASHTENAW	Interstate Highway
MI	194	194	WAYNE	Interstate Highway
MI	196	196	OAKLAND	Interstate Highway
MI	196	196	WAYNE	Interstate Highway
МО	I 170	I 170	ST. LOUIS	Interstate Highway

State	Road Name	Route Sign	County Name	Description
МО	1255	1255	ST. LOUIS	Interstate Highway
МО	1270	1270	ST. LOUIS	Interstate Highway
МО	1270	1270	ST. LOUIS CITY	Interstate Highway
МО	144	144	CRAWFORD	Interstate Highway
МО	144	144	FRANKLIN	Interstate Highway
МО	144	144	PHELPS	Interstate Highway
МО	144	144	ST. LOUIS	Interstate Highway
МО	144	144	ST. LOUIS CITY	Interstate Highway
МО	155	155	JEFFERSON	Interstate Highway
МО	155	I 55	ST. LOUIS	Interstate Highway
МО	155	I 55	ST. LOUIS CITY	Interstate Highway
МО	164	155	ST. LOUIS CITY	Interstate Highway
МО	164	I 64	ST. CHARLES	Interstate Highway
МО	164	I 64	ST. LOUIS	Interstate Highway
МО	164	I 64	ST. LOUIS CITY	Interstate Highway
МО	170	170	CALLAWAY	Interstate Highway
МО	170	170	MONTGOMERY	Interstate Highway
МО	170	170	ST. CHARLES	Interstate Highway
МО	170	170	ST. LOUIS	Interstate Highway
МО	170	170	ST. LOUIS CITY	Interstate Highway
МО	170	170	WARREN	Interstate Highway
MS	110	I 10	HANCOCK	Interstate Highway
MS	110	I 10	HARRISON	Interstate Highway
MS	I 10	I 10	JACKSON	Interstate Highway
NC	1277	1277	MECKLENBURG	Interstate Highway
NC	140	140	ALAMANCE	Interstate Highway
NC	140	140	GUILFORD	Interstate Highway
NC	140	140	ORANGE	Interstate Highway
NC	CHARLOTTE BELTWAY	1485	MECKLENBURG	Interstate Highway
NC	177	177	MECKLENBURG	Interstate Highway

State	Road Name	Route Sign	County Name	Description
NC	185	185	CABARRUS	Interstate Highway
NC	185	185	CLEVELAND	Interstate Highway
NC	185	185	DAVIDSON	Interstate Highway
NC	185	185	DURHAM	Interstate Highway
NC	185	185	GASTON	Interstate Highway
NC	185	185	GRANVILLE	Interstate Highway
NC	185	185	GUILFORD	Interstate Highway
NC	185	185	MECKLENBURG	Interstate Highway
NC	185	185	ORANGE	Interstate Highway
NC	185	185	RANDOLPH	Interstate Highway
NC	185	185	ROWAN	Interstate Highway
NC	185	185	VANCE	Interstate Highway
NC	185	185	WARREN	Interstate Highway
NC	195	195	CUMBERLAND	Interstate Highway
NC	195	195	HALIFAX	Interstate Highway
NC	195	195	HARNETT	Interstate Highway
NC	195	195	JOHNSTON	Interstate Highway
NC	195	195	NASH	Interstate Highway
NC	195	195	NORTHAMPTON	Interstate Highway
NC	195	195	ROBESON	Interstate Highway
NC	195	195	WILSON	Interstate Highway
NE	180	180	BUFFALO	Interstate Highway
NE	180	180	CASS	Interstate Highway
NE	180	180	CHEYENNE	Interstate Highway
NE	180	180	DAWSON	Interstate Highway
NE	180	180	DEUEL	Interstate Highway
NE	180	180	DOUGLAS	Interstate Highway
NE	180	180	HALL	Interstate Highway
NE	180	180	HAMILTON	Interstate Highway
NE	180	180	KEITH	Interstate Highway
		1	1	

State	Road Name	Route Sign	County Name	Description
NE	180	180	KIMBALL	Interstate Highway
NE	180	180	LANCASTER	Interstate Highway
NE	180	180	LINCOLN	Interstate Highway
NE	180	180	SARPY	Interstate Highway
NE	180	180	SEWARD	Interstate Highway
NE	180	180	YORK	Interstate Highway
NH	1293	1293	HILLSBOROUGH	Interstate Highway
NH	F E EVERETT TPKE	1293	HILLSBOROUGH	Interstate Highway
NH	F E EVERETT TPKE	1293	MERRIMACK	Interstate Highway
NH	1393	1393	MERRIMACK	Interstate Highway
NH	189	189	MERRIMACK	Interstate Highway
NH	193	193	HILLSBOROUGH	Interstate Highway
NH	F E EVERETT TPKE	193	MERRIMACK	Interstate Highway
NH	193	193	MERRIMACK	Interstate Highway
NH	193	193	ROCKINGHAM	Interstate Highway
NH	BLUE STAR TPKE	195	ROCKINGHAM	Interstate Highway
NJ	I 195	I 195	MERCER	Interstate Highway
NJ	1278	1278	UNION	Interstate Highway
NJ	1280	1280	ESSEX	Interstate Highway
NJ	1280	1280	HUDSON	Interstate Highway
NJ	1280	1280	MORRIS	Interstate Highway
NJ	1287	1287	BERGEN	Interstate Highway
NJ	1287	1287	MIDDLESEX	Interstate Highway
NJ	1287	1287	MORRIS	Interstate Highway
NJ	1287	1287	PASSAIC	Interstate Highway
NJ	1287	1287	SOMERSET	Interstate Highway
NJ	1295	1295	BURLINGTON	Interstate Highway
NJ	1295	1295	CAMDEN	Interstate Highway
NJ	1295	1295	SALEM	Interstate Highway
NJ	1676	I 676	CAMDEN	Interstate Highway

State	Road Name	Route Sign	County Name	Description
NJ	I 676 - BEN FRANKLIN BRG TOLL PLAZA	1676	CAMDEN	Interstate Highway
NJ	NORTH-SOUTH FWY	176	CAMDEN	Interstate Highway
NJ	176	176	CAMDEN	Interstate Highway
NJ	178	178	ESSEX	Interstate Highway
NJ	NEWARK BAY BRIDGE	178	ESSEX	Interstate Highway
NJ	I 78 - NEWARK EB TOLL PLAZA	178	ESSEX	Interstate Highway
NJ	NEWARK BAY BRIDGE	178	HUDSON	Interstate Highway
NJ	178	178	HUDSON	Interstate Highway
NJ	HOLLAND TUNNEL	178	HUDSON	Interstate Highway
NJ	178	178	HUNTERDON	Interstate Highway
NJ	178	178	SOMERSET	Interstate Highway
NJ	178	178	UNION	Interstate Highway
NJ	178	178	WARREN	Interstate Highway
NJ	180	180	BERGEN	Interstate Highway
NJ	180	180	ESSEX	Interstate Highway
NJ	180	180	MORRIS	Interstate Highway
NJ	I 80 - LOCAL LANES	180	MORRIS	Interstate Highway
NJ	I 80 - EXPRESS LANES	180	MORRIS	Interstate Highway
NJ	180	180	PASSAIC	Interstate Highway
NJ	180	180	SUSSEX	Interstate Highway
NJ	180	180	WARREN	Interstate Highway
NJ	I 95 EXT - LOCAL LANES	195	BERGEN	Interstate Highway
NJ	NEW JERSEY TPKE - EASTERN SPUR	195	BERGEN	Interstate Highway
NJ	I 95 NB APPROACH to I 80	195	BERGEN	Interstate Highway
NJ	NEW JERSEY TPKE - WESTERN SPUR	195	BERGEN	Interstate Highway
NJ	NEW JERSEY TPKE - I 95 EXT	195	BERGEN	Interstate Highway
NJ	195 EXT - EXPRESS LANES	195	BERGEN	Interstate Highway
NJ	GEORGE WASHINGTON BRG - LOWER DECK APPROACH	195	BERGEN	Interstate Highway
NJ	GEORGE WASHINGTON BRG - LOWER DECK	195	BERGEN	Interstate Highway

State	Road Name	Route Sign	County Name	Description
NJ	GEORGE WASHINGTON BRG - UPPER DECK	195	BERGEN	Interstate Highway
NJ	GEORGE WASHINGTON BRG - UPPER DECK APPROACH	195	BERGEN	Interstate Highway
NJ	NEW JERSEY TPKE	195	BURLINGTON	Interstate Highway
NJ	195	195	BURLINGTON	Interstate Highway
NJ	NEW JERSEY TPKE	195	ESSEX	Interstate Highway
NJ	NEW JERSEY TPKE - EASTERN SPUR	195	ESSEX	Interstate Highway
NJ	NEW JERSEY TPKE - WESTERN SPUR	195	ESSEX	Interstate Highway
NJ	NEW JERSEY TPKE - EASTERN SPUR	195	HUDSON	Interstate Highway
NJ	NEW JERSEY TPKE - WESTERN SPUR	I 95	HUDSON	Interstate Highway
NJ	NEW JERSEY TPKE	195	MERCER	Interstate Highway
NJ	NEW JERSEY TPKE	195	MIDDLESEX	Interstate Highway
NJ	NEW JERSEY TPKE	195	UNION	Interstate Highway
NJ	US 1 - LOCAL LANES	US 1	ESSEX	Other Controlled Access Highway
NJ	I 76 CONNECTOR		CAMDEN	Other Controlled Access Highway
NM	I 10	I 10	DOÑA ANA	Interstate Highway
NM	I 10	I 10	GRANT	Interstate Highway
NM	I 10	I 10	HIDALGO	Interstate Highway
NM	I 10	I 10	LUNA	Interstate Highway
NV	I 15	I 15	CLARK	Interstate Highway
NV	1515	I 515	CLARK	Interstate Highway
NV	180	180	CHURCHILL	Interstate Highway
NV	180	180	ELKO	Interstate Highway
NV	180	180	EUREKA	Interstate Highway
NV	180	180	HUMBOLDT	Interstate Highway
NV	180	180	LANDER	Interstate Highway
NV	180	180	LYON	Interstate Highway
NV	180	180	PERSHING	Interstate Highway
NV	180	180	STOREY	Interstate Highway

State	Road Name	Route Sign	County Name	Description
NV	180	180	WASHOE	Interstate Highway
NV	US 95	US 95	CLARK	Other Controlled Access Highway
NY	1278	1278	BRONX	Interstate Highway
NY	RFK TRIBOROUGH BRG	1278	BRONX	Interstate Highway
NY	GOWANUS EXPY	1278	KINGS	Interstate Highway
NY	BROOKLYN-QUEENS EXPY	1278	KINGS	Interstate Highway
NY	VERRAZANO-NARROWS BRG - UPPER DECK APPROACH LANE	1278	KINGS	Interstate Highway
NY	VERRAZANO-NARROWS BRG - UPPER DECK	1278	KINGS	Interstate Highway
NY	RFK TRIBOROUGH BRG	1278	NEW YORK	Interstate Highway
NY	RFK TRIBOROUGH BRG	1278	QUEENS	Interstate Highway
NY	BROOKLYN-QUEENS EXPY	1278	QUEENS	Interstate Highway
NY	GRAND CENTRAL PKWY	1278	QUEENS	Interstate Highway
NY	1278	1278	RICHMOND	Interstate Highway
NY	VERRAZANO-NARROWS BRG - UPPER DECK APPROACH LANE	1278	RICHMOND	Interstate Highway
NY	VERRAZANO-NARROWS BRG - LOWER DECK APPROACH LANE	1278	RICHMOND	Interstate Highway
NY	VERRAZANO-NARROWS BRG - UPPER DECK	1278	RICHMOND	Interstate Highway
NY	1287	1287	ROCKLAND	Interstate Highway
NY	CROSS-WESTCHESTER EXPY	1287	WESTCHESTER	Interstate Highway
NY	1290	1290	ERIE	Interstate Highway
NY	CLEARVIEW EXPY	1295	BRONX	Interstate Highway
NY	THROGS NECK BRG	1295	BRONX	Interstate Highway
NY	CLEARVIEW EXPY	1295	QUEENS	Interstate Highway
NY	THROGS NECK BRG	1295	QUEENS	Interstate Highway
NY	ROCHESTER OUTER LP	1390	MONROE	Interstate Highway
NY	GENESEE EXPY	1390	MONROE	Interstate Highway
NY	BROOKLYN-BATTERY TUNNEL	1478	KINGS	Interstate Highway
NY	BROOKLYN-BATTERY TUNNEL	1478	NEW YORK	Interstate Highway

State	Road Name	Route Sign	County Name	Description
NY	1490	1490	GENESEE	Interstate Highway
NY	1490	1490	MONROE	Interstate Highway
NY	1490	1490	ONTARIO	Interstate Highway
NY	LONG ISLAND EXPY	1 495	NASSAU	Interstate Highway
NY	QUEENS-MIDTOWN TUNNEL	1495	NEW YORK	Interstate Highway
NY	HORACE HARDING EXPY	1495	QUEENS	Interstate Highway
NY	QUEENS-MIDTOWN EXPY	1495	QUEENS	Interstate Highway
NY	QUEENS-MIDTOWN TUNNEL	1495	QUEENS	Interstate Highway
NY	LONG ISLAND EXPY	I 495	SUFFOLK	Interstate Highway
NY	1590	1590	MONROE	Interstate Highway
NY	BRONX-WHITESTONE BRG	1678	BRONX	Interstate Highway
NY	1678	1678	BRONX	Interstate Highway
NY	1678	1678	QUEENS	Interstate Highway
NY	BRONX-WHITESTONE BRG	1678	QUEENS	Interstate Highway
NY	1684	1684	PUTNAM	Interstate Highway
NY	1684	1684	WESTCHESTER	Interstate Highway
NY	1690	1690	ONONDAGA	Interstate Highway
NY	THROGS NECK EXPY	I 695	BRONX	Interstate Highway
NY	HOLLAND TUNNEL	178	NEW YORK	Interstate Highway
NY	1787	1787	ALBANY	Interstate Highway
NY	181	181	ONONDAGA	Interstate Highway
NY	184	184	DUTCHESS	Interstate Highway
NY	184	184	ORANGE	Interstate Highway
NY	184	184	PUTNAM	Interstate Highway
NY	NEW YORK STATE THWY	187	ALBANY	Interstate Highway
NY	ADIRONDACK NORTHWAY	187	ALBANY	Interstate Highway
NY	187/190	187	ALBANY	Interstate Highway
NY	187	187	ALBANY	Interstate Highway
NY	187	187	BRONX	Interstate Highway
NY	MAJOR DEEGAN EXPY	187	BRONX	Interstate Highway

State	Road Name	Route Sign	County Name	Description
NY	NEW YORK STATE THWY	187	GREENE	Interstate Highway
NY	NEW YORK STATE THWY	187	ORANGE	Interstate Highway
NY	NEW YORK STATE THWY	187	ROCKLAND	Interstate Highway
NY	TAPPAN ZEE BRG	187	ROCKLAND	Interstate Highway
NY	ADIRONDACK NORTHWAY	187	SARATOGA	Interstate Highway
NY	NEW YORK STATE THWY	187	ULSTER	Interstate Highway
NY	NEW YORK STATE THWY	187	WESTCHESTER	Interstate Highway
NY	TAPPAN ZEE BRG	187	WESTCHESTER	Interstate Highway
NY	190	190	ALBANY	Interstate Highway
NY	NEW YORK STATE THWY	190	CAYUGA	Interstate Highway
NY	NEW YORK STATE THWY	190	ERIE	Interstate Highway
NY	NEW YORK STATE THWY	190	GENESEE	Interstate Highway
NY	NEW YORK STATE THWY	190	MONROE	Interstate Highway
NY	NEW YORK STATE THWY	190	ONONDAGA	Interstate Highway
NY	NEW YORK STATE THWY	190	ONTARIO	Interstate Highway
NY	190	190	RENSSELAER	Interstate Highway
NY	NEW YORK STATE THWY	190	SENECA	Interstate Highway
NY	NEW ENGLAND THWY	195	BRONX	Interstate Highway
NY	BRUCKNER EXPY	195	BRONX	Interstate Highway
NY	CROSS BRONX EXPY	195	BRONX	Interstate Highway
NY	ALEXANDER HAMILTON BRG	195	BRONX	Interstate Highway
NY	ALEXANDER HAMILTON BRG	195	NEW YORK	Interstate Highway
NY	195	195	NEW YORK	Interstate Highway
NY	GEORGE WASHINGTON BRIDGE - LOWER	195	NEW YORK	Interstate Highway
NY	GEORGE WASHINGTON BRIDGE - UPPER	195	NEW YORK	Interstate Highway
NY	NEW ENGLAND THWY	195	WESTCHESTER	Interstate Highway
NY	1990	1990	ERIE	Interstate Highway
NY	SHERIDAN EXPY	NY 895	BRONX	Other Controlled Access Highway
NY	EAST AVE	SR 96	MONROE	Arterial or Major Collector

State	Road Name	Route Sign	County Name	Description
NY	BRUCKNER EXPY		BRONX	Arterial or Major Collector
NY	39TH ST		KINGS	Arterial or Major Collector
ОН	1270	1270	FRANKLIN	Interstate Highway
ОН	1271	I 271	SUMMIT	Interstate Highway
ОН	1275	1275	HAMILTON	Interstate Highway
ОН	I 471	I 471	HAMILTON	Interstate Highway
ОН	1475	1475	LUCAS	Interstate Highway
ОН	1475	1475	WOOD	Interstate Highway
ОН	1480	1480	LORAIN	Interstate Highway
ОН	1670	1670	FRANKLIN	Interstate Highway
ОН	1675	1675	CLARK	Interstate Highway
ОН	1675	1675	MONTGOMERY	Interstate Highway
ОН	1680	1680	MAHONING	Interstate Highway
ОН	170	170	BELMONT	Interstate Highway
ОН	170	170	CLARK	Interstate Highway
ОН	170	170	FAIRFIELD	Interstate Highway
ОН	170	170	FRANKLIN	Interstate Highway
ОН	170	170	GUERNSEY	Interstate Highway
ОН	170	170	LICKING	Interstate Highway
ОН	170	170	MADISON	Interstate Highway
ОН	170	170	MONTGOMERY	Interstate Highway
ОН	170	170	MUSKINGUM	Interstate Highway
ОН	170	170	PREBLE	Interstate Highway
ОН	171	171	ASHLAND	Interstate Highway
ОН	l 71	171	DELAWARE	Interstate Highway
ОН	171	171	FRANKLIN	Interstate Highway
ОН	l 71	171	HAMILTON	Interstate Highway
ОН	l 71	171	MORROW	Interstate Highway
ОН	l 71	171	PICKAWAY	Interstate Highway
ОН	171	171	RICHLAND	Interstate Highway

State	Road Name	Route Sign	County Name	Description
ОН	171	171	WAYNE	Interstate Highway
ОН	175	175	ALLEN	Interstate Highway
ОН	175	175	AUGLAIZE	Interstate Highway
ОН	175	175	BUTLER	Interstate Highway
ОН	175	175	HAMILTON	Interstate Highway
ОН	175	175	HANCOCK	Interstate Highway
ОН	175	175	LUCAS	Interstate Highway
ОН	175	175	MIAMI	Interstate Highway
ОН	175	175	MONTGOMERY	Interstate Highway
ОН	175	175	SHELBY	Interstate Highway
ОН	175	175	WARREN	Interstate Highway
ОН	175	175	WOOD	Interstate Highway
ОН	176	176	MAHONING	Interstate Highway
ОН	177	177	GUERNSEY	Interstate Highway
ОН	180	180	CUYAHOGA	Interstate Highway
ОН	180	180	ERIE	Interstate Highway
ОН	180	180	FULTON	Interstate Highway
ОН	180	180	LORAIN	Interstate Highway
ОН	180	180	LUCAS	Interstate Highway
ОН	180	180	MAHONING	Interstate Highway
ОН	180	180	OTTAWA	Interstate Highway
ОН	180	180	PORTAGE	Interstate Highway
ОН	180	180	SANDUSKY	Interstate Highway
ОН	180	180	SUMMIT	Interstate Highway
ОН	180	180	TRUMBULL	Interstate Highway
ОН	180	180	WILLIAMS	Interstate Highway
ОН	180	180	WOOD	Interstate Highway
ОН	190	190	CUYAHOGA	Interstate Highway
ОН	190	190	LORAIN	Interstate Highway
OK	135	135	CARTER	Interstate Highway

State	Road Name	Route Sign	County Name	Description
OK	135	135	LOVE	Interstate Highway
OR	1205	1205	CLACKAMAS	Interstate Highway
OR	1205	1205	MULTNOMAH	Interstate Highway
OR	1205	1205	WASHINGTON	Interstate Highway
OR	1405	1405	MULTNOMAH	Interstate Highway
OR	15	15	CLACKAMAS	Interstate Highway
OR	15	15	DOUGLAS	Interstate Highway
OR	15	15	JACKSON	Interstate Highway
OR	15	15	JOSEPHINE	Interstate Highway
OR	15	15	LANE	Interstate Highway
OR	15	15	LINN	Interstate Highway
OR	15	15	MARION	Interstate Highway
OR	15	15	MULTNOMAH	Interstate Highway
OR	15	15	WASHINGTON	Interstate Highway
OR	184	184	MULTNOMAH	Interstate Highway
OR	US 30	US 30	MULTNOMAH	Other Controlled Access Highway
OR	BELMONT ST		MULTNOMAH	Arterial or Major Collector
PA	I 180	I 180	NORTHUMBERLAND	Interstate Highway
PA	1276	1276	BUCKS	Interstate Highway
PA	1283	1283	DAUPHIN	Interstate Highway
PA	1376	1376	MERCER	Interstate Highway
PA	1380	1380	LACKAWANNA	Interstate Highway
PA	1476	1476	DELAWARE	Interstate Highway
PA	1476	I 476	LACKAWANNA	Interstate Highway
PA	1476	1476	LEHIGH	Interstate Highway
PA	1476	1476	LUZERNE	Interstate Highway
PA	1476	1476	MONTGOMERY	Interstate Highway
PA	1676	1676	PHILADELPHIA	Interstate Highway
PA	170	170	BEDFORD	Interstate Highway
PA	170	170	FULTON	Interstate Highway

State	Road Name	Route Sign	County Name	Description
PA	170	170	WASHINGTON	Interstate Highway
PA	170	170	WESTMORELAND	Interstate Highway
PA	PENNSYLVANIA TPKE	176	ALLEGHENY	Interstate Highway
PA	PENNSYLVANIA TPKE	176	BEDFORD	Interstate Highway
PA	PENNSYLVANIA TPKE	176	BUTLER	Interstate Highway
PA	PENNSYLVANIA TPKE	176	CUMBERLAND	Interstate Highway
PA	PENNSYLVANIA TPKE	176	DAUPHIN	Interstate Highway
PA	PENNSYLVANIA TPKE	176	FRANKLIN	Interstate Highway
PA	PENNSYLVANIA TPKE	176	FULTON	Interstate Highway
PA	PENNSYLVANIA TPKE	176	HUNTINGDON	Interstate Highway
PA	SCHUYKILL EXPY	176	MONTGOMERY	Interstate Highway
PA	SCHUYKILL EXPY	176	PHILADELPHIA	Interstate Highway
PA	WALT WHITMAN BRG	176	PHILADELPHIA	Interstate Highway
PA	PENNSYLVANIA TPKE	176	SOMERSET	Interstate Highway
PA	PENNSYLVANIA TPKE	176	WESTMORELAND	Interstate Highway
PA	PENNSYLVANIA TPKE	176	YORK	Interstate Highway
PA	178	178	BERKS	Interstate Highway
PA	178	178	LEBANON	Interstate Highway
PA	178	178	LEHIGH	Interstate Highway
PA	178	178	NORTHAMPTON	Interstate Highway
PA	179	179	ALLEGHENY	Interstate Highway
PA	180	180	BUTLER	Interstate Highway
PA	180	180	CARBON	Interstate Highway
PA	180	180	CENTRE	Interstate Highway
PA	180	180	CLARION	Interstate Highway
PA	180	180	CLEARFIELD	Interstate Highway
PA	180	180	CLINTON	Interstate Highway
PA	180	180	COLUMBIA	Interstate Highway
PA	180	180	JEFFERSON	Interstate Highway
PA	180	180	LUZERNE	Interstate Highway

State	Road Name	Route Sign	County Name	Description
PA	180	180	MERCER	Interstate Highway
PA	180	180	MONROE	Interstate Highway
PA	180	180	MONTOUR	Interstate Highway
PA	180	180	NORTHUMBERLAND	Interstate Highway
PA	180	180	UNION	Interstate Highway
PA	180	180	VENANGO	Interstate Highway
PA	181	181	CUMBERLAND	Interstate Highway
PA	181	181	DAUPHIN	Interstate Highway
PA	181	181	FRANKLIN	Interstate Highway
PA	181	181	LACKAWANNA	Interstate Highway
PA	181	181	LEBANON	Interstate Highway
PA	181	181	LUZERNE	Interstate Highway
PA	181	181	SCHUYLKILL	Interstate Highway
PA	183	183	CUMBERLAND	Interstate Highway
PA	183	183	DAUPHIN	Interstate Highway
PA	183	183	YORK	Interstate Highway
PA	184	184	LACKAWANNA	Interstate Highway
PA	195	195	BUCKS	Interstate Highway
PA	195	195	DELAWARE	Interstate Highway
PA	195	195	PHILADELPHIA	Interstate Highway
PA	MARKET ST	SR 114	CUMBERLAND	Arterial or Major Collector
PA	US 1	US 1	BUCKS	Other Controlled Access Highway
PA	US 22	US 22	DAUPHIN	Other Controlled Access Highway
PA	US 30	US 30	YORK	Other Controlled Access Highway
PA	US 322	US 322	DAUPHIN	Other Controlled Access Highway
PA	BATH ST		PHILADELPHIA	Arterial or Major Collector
PA	VARE ST		PHILADELPHIA	Frontage/Service Road

PA LANI RI 1195 RI 1295 RI 195 RI 195 RI 195 RI 195 RI 195 RI 195 SC 126 SC 126 SC 126 SC 126 SC 126 SC 126	5	I 195	PHILADELPHIA	Collector/Distributor Lane
RI 195 RI 26 SC 126 SC 126 SC 126 SC 126 SC 126	5			Collector/Distributor Lane
RI 1295 RI 195 RI 195 RI 195 RI 195 RI 126 SC 126 SC 126 SC 126 SC 126 SC 126			DD01//DE:::2=	
RI 195 RI 195 RI 195 RI 195 RI 195 RI 26 SC 126 SC 126 SC 126 SC 126 SC 126	5	1295	PROVIDENCE	Interstate Highway
RI 195 RI 195 RI RI 4 SC 126 SC 126 SC 126 SC 126 SC 126		1 200	KENT	Interstate Highway
RI 195 RI RI 4 SC 126 SC 126 SC 126 SC 126 SC 126		195	KENT	Interstate Highway
RI RI 4 SC 126 SC 126 SC 126 SC 126 SC 126 SC 126		195	PROVIDENCE	Interstate Highway
SC 126 SC 126 SC 126 SC 126 SC 126		195	WASHINGTON	Interstate Highway
SC 126 SC 126 SC 126 SC 126		RI 4	KENT	Other Controlled Access Highway
SC 126 SC 126 SC 126		126	BERKELEY	Interstate Highway
SC 126 SC 126		126	CALHOUN	Interstate Highway
SC 126		126	CHARLESTON	Interstate Highway
		126	DORCHESTER	Interstate Highway
SC 126		126	LAURENS	Interstate Highway
		126	LEXINGTON	Interstate Highway
SC 126		126	NEWBERRY	Interstate Highway
SC 126		126	ORANGEBURG	Interstate Highway
SC 126		126	RICHLAND	Interstate Highway
SC 126		126	SPARTANBURG	Interstate Highway
SC 1526	;	I 526	BERKELEY	Interstate Highway
SC 1526	3	I 526	CHARLESTON	Interstate Highway
SC 177		177	YORK	Interstate Highway
SC 185		185	ANDERSON	Interstate Highway
SC 185		185	CHEROKEE	Interstate Highway
SC 185		185	GREENVILLE	Interstate Highway
SC 185		185	OCONEE	Interstate Highway
SC 185		185	SPARTANBURG	Interstate Highway
SC 195		195	CLARENDON	Interstate Highway
SC 195		195	COLLETON	Interstate Highway
SC 195		195	DARLINGTON	Interstate Highway
SC 195		195	DILLON	Interstate Highway

State	Road Name	Route Sign	County Name	Description
SC	195	195	DORCHESTER	Interstate Highway
SC	195	195	FLORENCE	Interstate Highway
SC	195	195	HAMPTON	Interstate Highway
SC	195	195	JASPER	Interstate Highway
SC	195	195	MARLBORO	Interstate Highway
SC	195	195	ORANGEBURG	Interstate Highway
SC	195	195	SUMTER	Interstate Highway
SC	SR 327	SR 327	FLORENCE	Arterial or Major Collector
TN	124	124	HAMILTON	Interstate Highway
TN	175	175	BRADLEY	Interstate Highway
TN	175	175	HAMILTON	Interstate Highway
TX	I 10	I 10	AUSTIN	Interstate Highway
TX	I 10	I 10	BEXAR	Interstate Highway
TX	I 10	I 10	CALDWELL	Interstate Highway
TX	I 10	I 10	CHAMBERS	Interstate Highway
TX	I 10	I 10	COLORADO	Interstate Highway
TX	I 10	I 10	CROCKETT	Interstate Highway
TX	I 10	I 10	CULBERSON	Interstate Highway
TX	I 10	I 10	EL PASO	Interstate Highway
TX	I 10	I 10	FAYETTE	Interstate Highway
TX	I 10	I 10	FORT BEND	Interstate Highway
TX	I 10	I 10	GILLESPIE	Interstate Highway
TX	I 10	I 10	GONZALES	Interstate Highway
TX	I 10	I 10	GUADALUPE	Interstate Highway
TX	I 10	I 10	HARRIS	Interstate Highway
TX	I 10	I 10	HUDSPETH	Interstate Highway
TX	110	I 10	JEFF DAVIS	Interstate Highway
TX	I 10	I 10	JEFFERSON	Interstate Highway
TX	I 10	I 10	KENDALL	Interstate Highway
TX	I 10	I 10	KERR	Interstate Highway
			1	

State	Road Name	Route Sign	County Name	Description
TX	I 10	I 10	KIMBLE	Interstate Highway
TX	I 10	I 10	ORANGE	Interstate Highway
TX	I 10	I 10	PECOS	Interstate Highway
TX	I 10	I 10	REEVES	Interstate Highway
TX	I 10	I 10	SUTTON	Interstate Highway
TX	I 10	I 10	WALLER	Interstate Highway
TX	I 110	I 110	EL PASO	Interstate Highway
TX	l 14	l 14	BELL	Interstate Highway
TX	120	120	DALLAS	Interstate Highway
TX	120	120	EASTLAND	Interstate Highway
TX	120	120	ERATH	Interstate Highway
TX	120	120	KAUFMAN	Interstate Highway
TX	120	120	PALO PINTO	Interstate Highway
TX	120	120	PARKER	Interstate Highway
TX	120	120	SMITH	Interstate Highway
TX	120	120	TARRANT	Interstate Highway
TX	120	120	VAN ZANDT	Interstate Highway
TX	130	130	DALLAS	Interstate Highway
TX	TOM LANDRY FWY	130	DALLAS	Interstate Highway
TX	130	130	FRANKLIN	Interstate Highway
TX	130	130	HOPKINS	Interstate Highway
TX	130	130	HUNT	Interstate Highway
TX	130	130	PARKER	Interstate Highway
TX	130	130	ROCKWALL	Interstate Highway
TX	130	130	TARRANT	Interstate Highway
TX	TOM LANDRY FWY	130	TARRANT	Interstate Highway
TX	130	130	TITUS	Interstate Highway
TX	1345	1345	DALLAS	Other Controlled Access Highway
TX	1345	1345	DALLAS	Interstate Highway
TX	135	135	ATASCOSA	Interstate Highway

State	Road Name	Route Sign	County Name	Description
TX	135	135	BELL	Interstate Highway
TX	135	135	BEXAR	Interstate Highway
TX	I 35 LOWER LEVEL	135	BEXAR	Interstate Highway
TX	I 35 UPPER LEVEL	135	BEXAR	Interstate Highway
TX	135	135	COMAL	Interstate Highway
TX	135	135	COOKE	Interstate Highway
TX	135	135	DENTON	Interstate Highway
TX	135	135	FALLS	Interstate Highway
TX	135	135	FRIO	Interstate Highway
TX	135	135	GUADALUPE	Interstate Highway
TX	135	135	HAYS	Interstate Highway
TX	135	135	HILL	Interstate Highway
TX	135	135	LA SALLE	Interstate Highway
TX	135	135	MCLENNAN	Interstate Highway
TX	135	135	MEDINA	Interstate Highway
TX	135	135	TRAVIS	Interstate Highway
TX	135	135	WEBB	Interstate Highway
TX	135	135	WILLIAMSON	Interstate Highway
TX	135E	135E	DALLAS	Interstate Highway
TX	135E	135E	DENTON	Interstate Highway
TX	135E	135E	ELLIS	Interstate Highway
TX	135E	135E	HILL	Interstate Highway
TX	135W	135W	DENTON	Interstate Highway
TX	135W	135W	HILL	Interstate Highway
TX	135W	135W	JOHNSON	Interstate Highway
TX	135W	135W	TARRANT	Interstate Highway
TX	137	137	BEXAR	Interstate Highway
TX	1410	I 410	BEXAR	Interstate Highway
TX	145	145	DALLAS	Interstate Highway
TX	145	145	ELLIS	Interstate Highway

State	Road Name	Route Sign	County Name	Description
TX	145	145	FREESTONE	Interstate Highway
TX	145	145	GALVESTON	Interstate Highway
ГΧ	145	145	HARRIS	Interstate Highway
TX	145	145	LEON	Interstate Highway
TX	145	145	MADISON	Interstate Highway
TX	145	145	MONTGOMERY	Interstate Highway
TX	145	145	NAVARRO	Interstate Highway
TX	145	145	WALKER	Interstate Highway
TX	1610	I 610	HARRIS	Interstate Highway
TX	1635	1635	DALLAS	Interstate Highway
TX	169	169	FORT BEND	Interstate Highway
TX	169	169	HARRIS	Interstate Highway
TX	169	169	MONTGOMERY	Interstate Highway
TX	I 69W	I 69W	WEBB	Interstate Highway
TX	1820	1820	TARRANT	Interstate Highway
TX	TX 146	TX 146	HARRIS	Other Controlled Access Highway
TX	TX 183	TX 183	DALLAS	Other Controlled Access Highway
TX	AIRPORT FWY	TX 183	TARRANT	Other Controlled Access Highway
TX	TX 225	TX 225	HARRIS	Other Controlled Access Highway
TX	TX 288	TX 288	HARRIS	Other Controlled Access Highway
TX	GULF ST	TX 380	JEFFERSON	Arterial or Major Collector
TX	US 290	US 290	HARRIS	Other Controlled Access Highway
TX	US 57	US 57	FRIO	Arterial or Major Collector
TX	SAUNDERS ST	US 59	WEBB	Arterial or Major Collector
TX	US 67	US 67	DALLAS	Other Controlled Access Highway
TX	US 75	US 75	COLLIN	Other Controlled Access Highway

State	Road Name	Route Sign	County Name	Description
TX	US 75	US 75	DALLAS	Other Controlled Access Highway
TX	US 80	US 80	DALLAS	Other Controlled Access Highway
TX	PRESIDENT GEORGE BUSH TPKE		DALLAS	Other Controlled Access Highway
TX	DALLAS NORTH TOLLWAY		DALLAS	Other Controlled Access Highway
TX	AIRWAY BLVD		EL PASO	Arterial or Major Collector
TX	TROWBRIDGE DR		EL PASO	Arterial or Major Collector
TX	HARDY TOLL RD		HARRIS	Other Controlled Access Highway
TX	LOCKWOOD DR		HARRIS	Arterial or Major Collector
TX	WILL CLAYTON PKWY		HARRIS	Arterial or Major Collector
UT	l 15	I 15	BEAVER	Interstate Highway
UT	l 15	I 15	BOX ELDER	Interstate Highway
UT	l 15	I 15	DAVIS	Interstate Highway
UT	l 15	l 15	IRON	Interstate Highway
UT	l 15	I 15	JUAB	Interstate Highway
UT	l 15	l 15	MILLARD	Interstate Highway
UT	l 15	I 15	SALT LAKE	Interstate Highway
UT	l 15	l 15	UTAH	Interstate Highway
UT	I 15	l 15	WASHINGTON	Interstate Highway
UT	I 15	l 15	WEBER	Interstate Highway
UT	1215	1215	DAVIS	Interstate Highway
UT	1215	1215	SALT LAKE	Interstate Highway
UT	180	180	SALT LAKE	Interstate Highway
UT	180	180	SUMMIT	Interstate Highway
UT	180	180	TOOELE	Interstate Highway
UT	184	184	BOX ELDER	Interstate Highway
UT	184	184	WEBER	Interstate Highway
UT	SR 36	SR 36	TOOELE	Arterial or Major Collector

State	Road Name	Route Sign	County Name	Description
UT	E 6200 S		SALT LAKE	Arterial or Major Collector
VA	BELTLINE EXPY	I 195	RICHMOND CITY	Interstate Highway
VA	1295	1295	HENRICO	Interstate Highway
VA	1295	1295	PRINCE GEORGE	Interstate Highway
VA	1395	1395	ALEXANDRIA	Interstate Highway
VA	1395	1395	ARLINGTON	Interstate Highway
VA	1395	1395	FAIRFAX	Interstate Highway
VA	1495	1495	FAIRFAX	Interstate Highway
VA	164	164	RICHMOND CITY	Interstate Highway
VA	I 66	166	ARLINGTON	Interstate Highway
VA	166	I 66	FAIRFAX	Interstate Highway
VA	185	185	BRUNSWICK	Interstate Highway
VA	185	185	DINWIDDIE	Interstate Highway
VA	185	185	MECKLENBURG	Interstate Highway
VA	185	185	PETERSBURG	Interstate Highway
VA	195	195	ALEXANDRIA	Interstate Highway
VA	195	195	CAROLINE	Interstate Highway
VA	195	195	CHESTERFIELD	Interstate Highway
VA	195	195	COLONIAL HEIGHTS	Interstate Highway
VA	195	195	EMPORIA	Interstate Highway
VA	195	195	FAIRFAX	Interstate Highway
VA	195	195	FREDERICKSBURG	Interstate Highway
VA	195	195	GREENSVILLE	Interstate Highway
VA	195	195	HANOVER	Interstate Highway
VA	195	195	HENRICO	Interstate Highway
VA	195	195	PETERSBURG	Interstate Highway
VA	195	195	PRINCE GEORGE	Interstate Highway
VA	195	195	PRINCE WILLIAM	Interstate Highway
VA	195	195	RICHMOND CITY	Interstate Highway
VA	195	195	SPOTSYLVANIA	Interstate Highway

State	Road Name	Route Sign	County Name	Description
VA	195	195	STAFFORD	Interstate Highway
VA	195	195	SUSSEX	Interstate Highway
WA	1205	1205	CLARK	Interstate Highway
WA	1405	1405	KING	Interstate Highway
WA	1405	1405	SNOHOMISH	Interstate Highway
WA	15	15	CLARK	Interstate Highway
WA	15	15	COWLITZ	Interstate Highway
WA	15	15	KING	Interstate Highway
WA	15	15	LEWIS	Interstate Highway
WA	15	15	PIERCE	Interstate Highway
WA	15	15	SKAGIT	Interstate Highway
WA	15	15	SNOHOMISH	Interstate Highway
WA	15	15	THURSTON	Interstate Highway
WA	15	15	WHATCOM	Interstate Highway
WA	1705	1705	PIERCE	Interstate Highway
WA	190	190	KING	Interstate Highway
WA	190	190	SPOKANE	Interstate Highway
WA	SR 167	SR 167	KING	Other Controlled Access Highway
WA	SR 18	SR 18	KING	Other Controlled Access Highway
WA	SR 518	SR 518	KING	Other Controlled Access Highway
WA	US 2	US 2	SPOKANE	Other Controlled Access Highway
WI	I 41	I 41	KENOSHA	Interstate Highway
WI	I 41	I 41	MILWAUKEE	Interstate Highway
WI	I 41	I 41	RACINE	Interstate Highway
WI		141	WASHINGTON	Interstate Highway
WI	I 41	I 41	WAUKESHA	Interstate Highway
WI	143	143	MILWAUKEE	Interstate Highway
WI	143	143	WAUKESHA	Interstate Highway

State	Road Name	Route Sign	County Name	Description
WI	194	194	MILWAUKEE	Interstate Highway
WI	194	194	WAUKESHA	Interstate Highway
WV	170	170	ОНЮ	Interstate Highway
WY	125	125	LARAMIE	Interstate Highway
WY	180	180	ALBANY	Interstate Highway
WY	180	180	CARBON	Interstate Highway
WY	180	180	LARAMIE	Interstate Highway
WY	180	180	SWEETWATER	Interstate Highway
WY	180	180	UINTA	Interstate Highway

Appendix F: List of Zero-Emission Freight Corridors in Phase 3

State	Road Name	Route Sign	County Name	Description
AK	GLENN HWY	I A1	ANCHORAGE	Interstate Highway
AK	E 6TH AVE	I A1	ANCHORAGE	Arterial or Major Collector
AK	E 5TH AVE	I A1	ANCHORAGE	Arterial or Major Collector
AK	GLENN HWY	I A1	MATANUSKA-SUSITNA	Interstate Highway
AK	GLENN HWY	I A1	VALDEZ-CORDOVA	Non-Freeway Interstate (Alaska)
AK	RICHARDSON HWY	IA1	VALDEZ-CORDOVA	Non-Freeway Interstate (Alaska)
AK	TOK CUT-OFF HWY	I A1	VALDEZ-CORDOVA	Non-Freeway Interstate (Alaska)
AK	SEWARD HWY	I A3	ANCHORAGE	Non-Freeway Interstate (Alaska)
AK	SEWARD HWY	I A3	KENAI PENINSULA	Non-Freeway Interstate (Alaska)
AK	PARKS HWY	I A4	MATANUSKA-SUSITNA	Interstate Highway
AL	I 10	I 10	BALDWIN	Interstate Highway
AL	I 10	I 10	MOBILE	Interstate Highway
AL	I 165	I 165	MOBILE	Interstate Highway
AL	120	120	CALHOUN	Interstate Highway
AL	120	120	CLEBURNE	Interstate Highway
AL	120	120	GREENE	Interstate Highway
AL	120	120	JEFFERSON	Interstate Highway
AL	120	120	ST. CLAIR	Interstate Highway
AL	120	120	SUMTER	Interstate Highway
AL	120	120	TALLADEGA	Interstate Highway
AL	120	120	TUSCALOOSA	Interstate Highway
AL	122	122	JEFFERSON	Interstate Highway
AL	122	122	MARION	Interstate Highway
AL	122	122	WALKER	Interstate Highway

State	Road Name	Route Sign	County Name	Description
AL	1359	1359	TUSCALOOSA	Interstate Highway
AL	1459	1459	JEFFERSON	Interstate Highway
AL	1565	1565	LIMESTONE	Interstate Highway
AL	1565	I 565	MADISON	Interstate Highway
AL	159	159	DEKALB	Interstate Highway
AL	159	159	ETOWAH	Interstate Highway
AL	159	159	JEFFERSON	Interstate Highway
AL	159	159	ST. CLAIR	Interstate Highway
AL	165	165	AUTAUGA	Interstate Highway
AL	165	165	BALDWIN	Interstate Highway
AL	165	165	BLOUNT	Interstate Highway
AL	165	165	BUTLER	Interstate Highway
AL	165	165	CHILTON	Interstate Highway
AL	165	165	CONECUH	Interstate Highway
AL	165	165	CULLMAN	Interstate Highway
AL	165	165	ELMORE	Interstate Highway
AL	165	165	ESCAMBIA	Interstate Highway
AL	165	165	JEFFERSON	Interstate Highway
AL	165	165	LIMESTONE	Interstate Highway
AL	165	165	LOWNDES	Interstate Highway
AL	165	165	MOBILE	Interstate Highway
AL	165	165	MONTGOMERY	Interstate Highway
AL	165	165	MORGAN	Interstate Highway
AL	165	165	SHELBY	Interstate Highway
AL	1759	1759	ETOWAH	Interstate Highway
AL	185	185	CHAMBERS	Interstate Highway
AL	185	185	LEE	Interstate Highway
AL	185	185	MACON	Interstate Highway
AL	185	185	MONTGOMERY	Interstate Highway
AL	ANDREW JACKSON WY	US 72	MADISON	Arterial or Major Collector

State	Road Name	Route Sign	County Name	Description
AL	CRESTWOOD BLVD	US 78	JEFFERSON	Arterial or Major Collector
AR	130	130	CLARK	Interstate Highway
AR	130	130	HEMPSTEAD	Interstate Highway
AR	130	130	HOT SPRING	Interstate Highway
AR	130	130	MILLER	Interstate Highway
AR	130	130	NEVADA	Interstate Highway
AR	130	130	PULASKI	Interstate Highway
AR	130	130	SALINE	Interstate Highway
AR	140	140	CRITTENDEN	Interstate Highway
AR	140	140	LONOKE	Interstate Highway
AR	140	140	MONROE	Interstate Highway
AR	140	140	PRAIRIE	Interstate Highway
AR	140	140	PULASKI	Interstate Highway
AR	140	140	ST. FRANCIS	Interstate Highway
AR	1440	1440	PULASKI	Interstate Highway
AR	155	155	CRITTENDEN	Interstate Highway
AR	155	155	MISSISSIPPI	Interstate Highway
AR	1555	1555	CRAIGHEAD	Interstate Highway
AR	1555	1555	CRITTENDEN	Interstate Highway
AR	1555	1555	POINSETT	Interstate Highway
AZ	l 10	I 10	COCHISE	Interstate Highway
AZ	l 10	I 10	LA PAZ	Interstate Highway
AZ	l 10	I 10	MARICOPA	Interstate Highway
AZ	110	I 10	PIMA	Interstate Highway
AZ	110	I 10	PINAL	Interstate Highway
AZ	l 15	l 15	MOHAVE	Interstate Highway
AZ	117	I 17	COCONINO	Interstate Highway
AZ	117	I 17	MARICOPA	Interstate Highway
AZ	117	I 17	YAVAPAI	Interstate Highway
AZ	l 19	l 19	PIMA	Interstate Highway

State	Road Name	Route Sign	County Name	Description
AZ	I 19	I 19	SANTA CRUZ	Interstate Highway
AZ	140	140	MOHAVE	Interstate Highway
AZ	I 40 BUSINESS	I 40 B	MOHAVE	Arterial or Major Collector
AZ	18	18	MARICOPA	Interstate Highway
AZ	18	18	PINAL	Interstate Highway
AZ	18	18	YUMA	Interstate Highway
AZ	LOOP 101	SR 101	MARICOPA	Other Controlled Access Highway
AZ	LOOP 202	SR 202	MARICOPA	Other Controlled Access Highway
AZ	SR 51	SR 51	MARICOPA	Other Controlled Access Highway
ΑZ	US 60	US 60	MARICOPA	Other Controlled Access Highway
AZ	US 93	US 93	MOHAVE	Arterial or Major Collector
CA	SANTA MONICA FWY	I 10	LOS ANGELES	Interstate Highway
CA	I 10	I 10	LOS ANGELES	Interstate Highway
CA	I 10	I 10	RIVERSIDE	Interstate Highway
CA	I 10	I 10	SAN BERNARDINO	Interstate Highway
CA	I 105	I 105	LOS ANGELES	Interstate Highway
CA	HARBOR FREEWAY	I 110	LOS ANGELES	Interstate Highway
CA	I 15	I 15	RIVERSIDE	Interstate Highway
CA	I 15	I 15	SAN BERNARDINO	Interstate Highway
CA	I 15	I 15	SAN DIEGO	Interstate Highway
CA	1205	1205	ALAMEDA	Interstate Highway
CA	1205	1205	SAN JOAQUIN	Interstate Highway
CA	1210	1210	LOS ANGELES	Interstate Highway
CA	1215	1215	RIVERSIDE	Interstate Highway
CA	1215	1215	SAN BERNARDINO	Interstate Highway
CA	1238	1238	ALAMEDA	Interstate Highway
CA	1280	1280	SAN FRANCISCO	Interstate Highway
CA	1280	1280	SAN MATEO	Interstate Highway

State	Road Name	Route Sign	County Name	Description
CA	1280	1280	SANTA CLARA	Interstate Highway
CA	1380	1380	SAN MATEO	Interstate Highway
CA	140	140	SAN BERNARDINO	Interstate Highway
CA	SAN DIEGO FWY	I 405	LOS ANGELES	Interstate Highway
CA	SAN DIEGO FWY	1405	ORANGE	Interstate Highway
CA	15	15	COLUSA	Interstate Highway
CA	15	15	FRESNO	Interstate Highway
CA	15	15	GLENN	Interstate Highway
CA	15	15	KERN	Interstate Highway
CA	15	15	KINGS	Interstate Highway
CA	15	15	LOS ANGELES	Interstate Highway
CA	15	15	MERCED	Interstate Highway
CA	SAN DIEGO FWY	15	ORANGE	Interstate Highway
CA	15	15	ORANGE	Interstate Highway
CA	15	15	SACRAMENTO	Interstate Highway
CA	SAN DIEGO FWY	15	SAN DIEGO	Interstate Highway
CA	15 LOCAL BYPASS LANES	15	SAN DIEGO	Interstate Highway
CA	15	15	SAN DIEGO	Interstate Highway
CA	15	15	SAN JOAQUIN	Interstate Highway
CA	15	15	SHASTA	Interstate Highway
CA	15	15	SISKIYOU	Interstate Highway
CA	15	15	STANISLAUS	Interstate Highway
CA	15	15	TEHAMA	Interstate Highway
CA	15	15	YOLO	Interstate Highway
CA	1505	1505	SOLANO	Interstate Highway
CA	1505	1505	YOLO	Interstate Highway
CA	1580	1580	ALAMEDA	Interstate Highway
CA	1580	1580	CONTRA COSTA	Interstate Highway
CA	1580	1580	MARIN	Interstate Highway
CA	1580	1580	SAN JOAQUIN	Interstate Highway

State	Road Name	Route Sign	County Name	Description
CA	1605	1605	LOS ANGELES	Interstate Highway
CA	1605	1605	ORANGE	Interstate Highway
CA	1680	1680	ALAMEDA	Interstate Highway
CA	1680	1680	CONTRA COSTA	Interstate Highway
CA	1680	1680	SANTA CLARA	Interstate Highway
CA	1680	1680	SOLANO	Interstate Highway
CA	1710	1710	LOS ANGELES	Interstate Highway
CA	1780	1780	SOLANO	Interstate Highway
CA	18	18	IMPERIAL	Interstate Highway
CA	18	18	SAN DIEGO	Interstate Highway
CA	180	180	ALAMEDA	Interstate Highway
CA	180	180	CONTRA COSTA	Interstate Highway
CA	180	180	NAPA	Interstate Highway
CA	180	180	NEVADA	Interstate Highway
CA	180	180	PLACER	Interstate Highway
CA	180	180	SACRAMENTO	Interstate Highway
CA	180	180	SAN FRANCISCO	Interstate Highway
CA	180	180	SIERRA	Interstate Highway
CA	180	180	SOLANO	Interstate Highway
CA	180	180	YOLO	Interstate Highway
CA	1805	1805	SAN DIEGO	Interstate Highway
CA	I 5 LOCAL BYPASS LANES	1805	SAN DIEGO	Interstate Highway
CA	1880	1880	ALAMEDA	Interstate Highway
CA	1880	1880	SANTA CLARA	Interstate Highway
CA	1980	1980	ALAMEDA	Interstate Highway
CA	SR 120	SR 120	SAN JOAQUIN	Other Controlled Access Highway
CA	SR 134	SR 134	LOS ANGELES	Other Controlled Access Highway
CA	SR 14	SR 14	LOS ANGELES	Other Controlled Access Highway

State	Road Name	Route Sign	County Name	Description
CA	SR 170	SR 170	LOS ANGELES	Other Controlled Access Highway
CA	SR 198	SR 198	FRESNO	Arterial or Major Collector
CA	SR 22	SR 22	ORANGE	Other Controlled Access Highway
CA	SR 23	SR 23	VENTURA	Other Controlled Access Highway
CA	SR 4	SR4	SAN JOAQUIN	Other Controlled Access Highway
CA	SR 47	SR 47	LOS ANGELES	Other Controlled Access Highway
CA	COSTA MESA FWY	SR 55	ORANGE	Other Controlled Access Highway
CA	SR 57	SR 57	LOS ANGELES	Other Controlled Access Highway
CA	SR 57	SR 57	ORANGE	Other Controlled Access Highway
CA	SR 58	SR 58	KERN	Other Controlled Access Highway
CA	SR 58	SR 58	SAN BERNARDINO	Other Controlled Access Highway
CA	POMONA FWY	SR 60	LOS ANGELES	Other Controlled Access Highway
CA	SR 60	SR 60	LOS ANGELES	Other Controlled Access Highway
CA	SR 60	SR 60	RIVERSIDE	Other Controlled Access Highway
CA	POMONA FWY	SR 60	RIVERSIDE	Other Controlled Access Highway
CA	POMONA FWY	SR 60	SAN BERNARDINO	Other Controlled Access Highway
CA	SR 71	SR 71	LOS ANGELES	Other Controlled Access Highway
CA	LONG BEACH FWY	SR 710	LOS ANGELES	Other Controlled Access Highway
CA	SR 91	SR 91	LOS ANGELES	Other Controlled Access Highway

State	Road Name	Route Sign	County Name	Description
CA	SR 91	SR 91	ORANGE	Other Controlled Access Highway
CA	SR 91	SR 91	RIVERSIDE	Other Controlled Access Highway
CA	SR 99	SR 99	FRESNO	Other Controlled Access Highway
CA	SR 99	SR 99	KERN	Other Controlled Access Highway
CA	SR 99	SR 99	MADERA	Other Controlled Access Highway
CA	SR 99	SR 99	MERCED	Other Controlled Access Highway
CA	SR 99	SR 99	SACRAMENTO	Other Controlled Access Highway
CA	SR 99	SR 99	SAN JOAQUIN	Other Controlled Access Highway
CA	SR 99	SR 99	STANISLAUS	Other Controlled Access Highway
CA	SR 99	SR 99	TULARE	Other Controlled Access Highway
CA	US 101	US 101	LOS ANGELES	Other Controlled Access Highway
CA	US 101	US 101	SAN FRANCISCO	Other Controlled Access Highway
CA	US 101	US 101	SAN MATEO	Other Controlled Access Highway
CA	US 101	US 101	SANTA CLARA	Other Controlled Access Highway
CA	US 101	US 101	VENTURA	Other Controlled Access Highway
CA	US 50	US 50	SACRAMENTO	Other Controlled Access Highway
CA	US 50	US 50	YOLO	Other Controlled Access Highway
CA	I 580 TRUCK LANE		ALAMEDA	Express Lane (Truck Only)
CA	I 5 - TRUCK ROUTE S		LOS ANGELES	Express Lane (Truck Route)
CA	I 5 - TRUCK ROUTE N		LOS ANGELES	Express Lane (Truck Route)

	Road Name	Route Sign	County Name	Description
CA	I 215 / SR 60 TRUCK LANE		RIVERSIDE	Express Lane (Truck Route)
CA	OLD BAKERSFIELD HWY		SAN BERNARDINO	Arterial or Major Collector
CA	POMERADO RD		SAN DIEGO	Arterial or Major Collector
CA	LAUREL ST		SAN DIEGO	Arterial or Major Collector
CA	GRAPE ST		SAN DIEGO	Arterial or Major Collector
CA	HAWTHORNE ST		SAN DIEGO	Arterial or Major Collector
CA	CESAR CHAVEZ ST		SAN FRANCISCO	Arterial or Major Collector
CA	ROTH RD		SAN JOAQUIN	Arterial or Major Collector
CA	LAS POSAS RD		VENTURA	Arterial or Major Collector
СО	1225	1225	ADAMS	Interstate Highway
CO	1225	1225	ARAPAHOE	Interstate Highway
СО	1225	1225	DENVER	Interstate Highway
СО	125	125	ADAMS	Interstate Highway
СО	125	125	ARAPAHOE	Interstate Highway
CO	125	125	BROOMFIELD	Interstate Highway
СО	125	125	DENVER	Interstate Highway
CO	125	125	DOUGLAS	Interstate Highway
CO	125	125	EL PASO	Interstate Highway
CO	125	125	LARIMER	Interstate Highway
CO	125	125	PUEBLO	Interstate Highway
CO	125	125	WELD	Interstate Highway
CO	1270	1270	ADAMS	Interstate Highway
CO	1270	1270	DENVER	Interstate Highway
СО	170	170	ADAMS	Interstate Highway
СО	170	170	ARAPAHOE	Interstate Highway
СО	170	170	CLEAR CREEK	Interstate Highway
СО	170	170	DENVER	Interstate Highway
СО	170	170	EAGLE	Interstate Highway
СО	170	170	ELBERT	Interstate Highway
CO	170	170	GARFIELD	Interstate Highway

State	Road Name	Route Sign	County Name	Description
CO	170	170	JEFFERSON	Interstate Highway
CO	170	170	KIT CARSON	Interstate Highway
CO	170	170	LINCOLN	Interstate Highway
CO	170	170	MESA	Interstate Highway
CO	170	170	SUMMIT	Interstate Highway
CO	176	176	ADAMS	Interstate Highway
СО	176	176	DENVER	Interstate Highway
СО	176	176	JEFFERSON	Interstate Highway
СО	176	176	LOGAN	Interstate Highway
СО	176	176	MORGAN	Interstate Highway
СО	176	176	SEDGWICK	Interstate Highway
СО	176	176	WASHINGTON	Interstate Highway
СО	176	176	WELD	Interstate Highway
СО	E 470	SR 470	ADAMS	Other Controlled Access Highway
СО	E 470	SR 470	DENVER	Other Controlled Access Highway
СО	US 24	US 24	LINCOLN	Arterial or Major Collector
СО	BRIGHTON RD		ADAMS	Arterial or Major Collector
CO	PENA BLVD		DENVER	Other Controlled Access Highway
СТ	CT 32	CT 32	NEW LONDON	Arterial or Major Collector
CT	1291	I 291	HARTFORD	Interstate Highway
СТ	1384	1384	HARTFORD	Interstate Highway
CT	1384	1384	TOLLAND	Interstate Highway
CT	1395	1395	NEW LONDON	Interstate Highway
СТ	I 395	1395	WINDHAM	Interstate Highway
CT	1684	1684	FAIRFIELD	Interstate Highway
CT	I 691	1691	HARTFORD	Interstate Highway
CT	I 691	I 691	NEW HAVEN	Interstate Highway
CT	184	184	FAIRFIELD	Interstate Highway
СТ	184	184	HARTFORD	Interstate Highway

State	Road Name	Route Sign	County Name	Description
CT	184	184	NEW HAVEN	Interstate Highway
CT	184	184	TOLLAND	Interstate Highway
CT	184	184	WINDHAM	Interstate Highway
CT	190	190	TOLLAND	Interstate Highway
CT	191	191	HARTFORD	Interstate Highway
CT	191	191	MIDDLESEX	Interstate Highway
CT	191	191	NEW HAVEN	Interstate Highway
CT	195	195	FAIRFIELD	Interstate Highway
CT	195	195	MIDDLESEX	Interstate Highway
CT	195	195	NEW HAVEN	Interstate Highway
CT	195	195	NEW LONDON	Interstate Highway
CT	SR 159	SR 159	HARTFORD	Arterial or Major Collector
DC	1295	1295	DISTRICT OF COLUMBIA	Interstate Highway
DC	1395	1395	DISTRICT OF COLUMBIA	Interstate Highway
DC	166	166	DISTRICT OF COLUMBIA	Interstate Highway
DC	1695	1695	DISTRICT OF COLUMBIA	Interstate Highway
DE	1295	1295	NEW CASTLE	Interstate Highway
DE	1495	I 495	NEW CASTLE	Interstate Highway
DE	195	195	NEW CASTLE	Interstate Highway
FL	I 10	I 10	BAKER	Interstate Highway
FL	110	I 10	COLUMBIA	Interstate Highway
FL	110	I 10	DUVAL	Interstate Highway
FL	I 10	I 10	ESCAMBIA	Interstate Highway
FL	I 10	I 10	GADSDEN	Interstate Highway
FL	I 10	I 10	HOLMES	Interstate Highway
FL	I 10	I 10	JACKSON	Interstate Highway
FL	I 10	I 10	JEFFERSON	Interstate Highway
FL	I 10	I 10	LEON	Interstate Highway

State	Road Name	Route Sign	County Name	Description
FL	I 10	I 10	MADISON	Interstate Highway
FL	110	I 10	NASSAU	Interstate Highway
FL	I 10	I 10	OKALOOSA	Interstate Highway
FL	I 10	I 10	SANTA ROSA	Interstate Highway
FL	I 10	I 10	SUWANNEE	Interstate Highway
FL	I 10	I 10	WALTON	Interstate Highway
FL	I 10	I 10	WASHINGTON	Interstate Highway
FL	I 110	I 110	ESCAMBIA	Interstate Highway
FL	I 175	I 175	PINELLAS	Interstate Highway
FL	I 195	I 195	MIAMI-DADE	Interstate Highway
FL	1275	1275	HILLSBOROUGH	Interstate Highway
FL	1275	1275	MANATEE	Interstate Highway
FL	1275	1275	PASCO	Interstate Highway
FL	1275	1275	PINELLAS	Interstate Highway
FL	1295	1295	DUVAL	Interstate Highway
FL	1375	1375	PINELLAS	Interstate Highway
FL	DOLPHIN EXPY	1395	MIAMI-DADE	Interstate Highway
FL	14	14	HILLSBOROUGH	Interstate Highway
FL	14	14	ORANGE	Interstate Highway
FL	14	14	OSCEOLA	Interstate Highway
FL	14	14	POLK	Interstate Highway
FL	14	14	SEMINOLE	Interstate Highway
FL	14	14	VOLUSIA	Interstate Highway
FL	1595	1595	BROWARD	Interstate Highway
FL	175	175	ALACHUA	Interstate Highway
FL	175	175	BROWARD	Interstate Highway
FL	175	175	CHARLOTTE	Interstate Highway
FL	175	175	COLLIER	Interstate Highway
FL	175	175	COLUMBIA	Interstate Highway
FL	175	175	DESOTO	Interstate Highway

State	Road Name	Route Sign	County Name	Description
FL	175	175	HAMILTON	Interstate Highway
FL	175	175	HERNANDO	Interstate Highway
FL	175	175	HILLSBOROUGH	Interstate Highway
FL	175	175	LEE	Interstate Highway
FL	175	175	MANATEE	Interstate Highway
FL	175	175	MARION	Interstate Highway
FL	175	175	MIAMI-DADE	Interstate Highway
FL	175	175	PASCO	Interstate Highway
FL	175	175	SARASOTA	Interstate Highway
FL	175	175	SUMTER	Interstate Highway
FL	175	175	SUWANNEE	Interstate Highway
FL	195	195	BREVARD	Interstate Highway
FL	195	195	BROWARD	Interstate Highway
FL	195	195	DUVAL	Interstate Highway
FL	195	195	FLAGLER	Interstate Highway
FL	195	195	INDIAN RIVER	Interstate Highway
FL	195	195	MARTIN	Interstate Highway
FL	195	195	MIAMI-DADE	Interstate Highway
FL	195	195	NASSAU	Interstate Highway
FL	195	195	PALM BEACH	Interstate Highway
FL	195	195	ST. JOHNS	Interstate Highway
FL	195	195	ST. LUCIE	Interstate Highway
FL	195	195	VOLUSIA	Interstate Highway
FL	NE 1ST AVE		MIAMI-DADE	Arterial or Major Collector
FL	NE 2ND AVE		MIAMI-DADE	Arterial or Major Collector
FL	NW 3RD AVE		MIAMI-DADE	Arterial or Major Collector
GA	I 16	116	BIBB	Interstate Highway
GA	I 16	116	BLECKLEY	Interstate Highway
GA	I 16	116	BRYAN	Interstate Highway
GA	116	116	BULLOCH	Interstate Highway

State	Road Name	Route Sign	County Name	Description
GA	I 16	I 16	CANDLER	Interstate Highway
GA	116	I 16	СНАТНАМ	Interstate Highway
GA	I 16	I 16	EFFINGHAM	Interstate Highway
GA	116	I 16	EMANUEL	Interstate Highway
GA	116	I 16	LAURENS	Interstate Highway
GA	116	I 16	TREUTLEN	Interstate Highway
GA	I 16	I 16	TWIGGS	Interstate Highway
GA	I 185	I 185	HARRIS	Interstate Highway
GA	I 185	I 185	MUSCOGEE	Interstate Highway
GA	I 185	I 185	TROUP	Interstate Highway
GA	120	120	CARROLL	Interstate Highway
GA	120	120	СОВВ	Interstate Highway
GA	120	120	COLUMBIA	Interstate Highway
GA	120	120	DEKALB	Interstate Highway
GA	120	120	DOUGLAS	Interstate Highway
GA	120	120	FULTON	Interstate Highway
GA	120	120	GREENE	Interstate Highway
GA	120	120	HARALSON	Interstate Highway
GA	120	120	MCDUFFIE	Interstate Highway
GA	120	120	MORGAN	Interstate Highway
GA	120	120	NEWTON	Interstate Highway
GA	120	120	RICHMOND	Interstate Highway
GA	120	120	ROCKDALE	Interstate Highway
GA	120	120	TALIAFERRO	Interstate Highway
GA	120	120	WALTON	Interstate Highway
GA	120	120	WARREN	Interstate Highway
GA	124	124	DADE	Interstate Highway
GA	1285	1285	CLAYTON	Interstate Highway
GA	1285	1285	СОВВ	Interstate Highway
GA	1285	1285	DEKALB	Interstate Highway

State	Road Name	Route Sign	County Name	Description
GA	1285	1285	FULTON	Interstate Highway
GA	1475	1475	BIBB	Interstate Highway
GA	1475	1475	MONROE	Interstate Highway
GA	1516	I 516	CHATHAM	Interstate Highway
GA	1520	1520	RICHMOND	Interstate Highway
GA	1575	1575	CHEROKEE	Interstate Highway
GA	1575	1575	СОВВ	Interstate Highway
GA	1575	1575	PICKENS	Interstate Highway
GA	159	159	DADE	Interstate Highway
GA	1675	1675	CLAYTON	Interstate Highway
GA	1675	1675	DEKALB	Interstate Highway
GA	1675	1675	HENRY	Interstate Highway
GA	175	175	BARTOW	Interstate Highway
GA	175	175	BIBB	Interstate Highway
GA	175	175	BUTTS	Interstate Highway
GA	175	175	CATOOSA	Interstate Highway
GA	175	175	CHEROKEE	Interstate Highway
GA	175	175	CLAYTON	Interstate Highway
GA	175	175	СОВВ	Interstate Highway
GA	175	175	СООК	Interstate Highway
GA	175	175	CRAWFORD	Interstate Highway
GA	175	175	CRISP	Interstate Highway
GA	175	175	DOOLY	Interstate Highway
GA	175	175	FULTON	Interstate Highway
GA	175	175	GORDON	Interstate Highway
GA	175	175	HENRY	Interstate Highway
GA	175	175	HOUSTON	Interstate Highway
GA	175	175	LAMAR	Interstate Highway
GA	175	175	LOWNDES	Interstate Highway
GA	175	175	MONROE	Interstate Highway

State	Road Name	Route Sign	County Name	Description
GA	175	175	PEACH	Interstate Highway
GA	175	175	SPALDING	Interstate Highway
GA	175	175	TIFT	Interstate Highway
GA	175	175	TURNER	Interstate Highway
GA	175	175	WHITFIELD	Interstate Highway
GA	185	185	BANKS	Interstate Highway
GA	185	185	BARROW	Interstate Highway
GA	185	185	CLAYTON	Interstate Highway
GA	185	185	COWETA	Interstate Highway
GA	185	185	DEKALB	Interstate Highway
GA	185	185	FRANKLIN	Interstate Highway
GA	185	185	FULTON	Interstate Highway
GA	185	185	GWINNETT	Interstate Highway
GA	185	185	HARRIS	Interstate Highway
GA	185	185	HART	Interstate Highway
GA	185	185	JACKSON	Interstate Highway
GA	185	185	MERIWETHER	Interstate Highway
GA	185	185	TROUP	Interstate Highway
GA	195	195	BRYAN	Interstate Highway
GA	195	195	CAMDEN	Interstate Highway
GA	195	195	СНАТНАМ	Interstate Highway
GA	195	195	EFFINGHAM	Interstate Highway
GA	195	195	GLYNN	Interstate Highway
GA	195	195	LIBERTY	Interstate Highway
GA	195	195	MCINTOSH	Interstate Highway
GA	1985	1985	GWINNETT	Interstate Highway
GA	1985	1985	HALL	Interstate Highway
GA	SR 16	SR 16	BUTTS	Arterial or Major Collector
GA	US 82	US 82	TIFT	Arterial or Major Collector
HI	IH1	I H1	HONOLULU	Interstate Highway

HI QUEEN LILLUOKALANI FWY I H1 HONOLULU Interstate Highway HI I H2 HONOLULU Interstate Highway HI I H201 HONOLULU Interstate Highway HI I H3 HONOLULU Interstate Highway HI ATKINSON DR HONOLULU Arterial or Major Collector HI AHUA ST HONOLULU Arterial or Major Collector IA 1280 SCOTT Interstate Highway IA 1380 BENTON Interstate Highway IA 1380 BUCHANAN Interstate Highway IA 1380 JOHNSON Interstate Highway IA 1380 JOHNSON Interstate Highway IA 1380 JOHNSON Interstate Highway IA 1880 1880 ADAIR Interstate Highway IA 1880 1880 CASS Interstate Highway IA 1880 1880 JASPER Interstate Highway IA 1880 1880	State	Road Name	Route Sign	County Name	Description
HI	HI	QUEEN LILIUOKALANI FWY	IH1	HONOLULU	Interstate Highway
H	HI	TH2	IH2	HONOLULU	Interstate Highway
HI	HI	IH201	I H201	HONOLULU	Interstate Highway
HI	HI	TH3	IH3	HONOLULU	Interstate Highway
IA	HI	ATKINSON DR		HONOLULU	Arterial or Major Collector
IA	НІ	AHUA ST		HONOLULU	Arterial or Major Collector
IA	IA	1280	1280	SCOTT	Interstate Highway
IA	IA	1380	1380	BENTON	Interstate Highway
IA	IA	1380	1380	BUCHANAN	Interstate Highway
IA	IA	1380	1380	JOHNSON	Interstate Highway
IA	IA	1380	1380	LINN	Interstate Highway
IA	IA	174	174	SCOTT	Interstate Highway
IA 180 180 CEDAR Interstate Highway IA 180 180 DALLAS Interstate Highway IA 180 180 IOWA Interstate Highway IA 180 180 JASPER Interstate Highway IA 180 180 JOHNSON Interstate Highway IA 180 180 MADISON Interstate Highway IA 180 180 POLK Interstate Highway IA 180 POTTAWATTAMIE Interstate Highway IA 180 POWESHIEK Interstate Highway IA 180 SCOTT Interstate Highway ID 115 115 ONEIDA Interstate Highway ID 184 ONEIDA Interstate Highway ID 190 190 KOOTENAI Interstate Highway ID 190 190 SHOSHONE Interstate Highway	IA	180	180	ADAIR	Interstate Highway
IA 180 180 180 IOWA Interstate Highway IA 180 180 JASPER Interstate Highway IA 180 180 JOHNSON Interstate Highway IA 180 180 MADISON Interstate Highway IA 180 180 POLK Interstate Highway IA 180 180 POTTAWATTAMIE Interstate Highway IA 180 180 POWESHIEK Interstate Highway IA 180 180 POWESHIEK Interstate Highway IA 180 180 POWESHIEK Interstate Highway IA 180 180 ONEIDA Interstate Highway ID 184 184 ONEIDA Interstate Highway ID 190 SHOSHONE Interstate Highway	IA	180	180	CASS	Interstate Highway
IA I 80 I 80 I OWA Interstate Highway IA I 80 I 80 JASPER Interstate Highway IA I 80 I 80 JOHNSON Interstate Highway IA I 80 I 80 MADISON Interstate Highway IA I 80 I 80 POLK Interstate Highway IA I 80 I 80 POTTAWATTAMIE Interstate Highway IA I 80 I 80 POWESHIEK Interstate Highway IA I 80 I 80 SCOTT Interstate Highway ID I 15 ONEIDA Interstate Highway ID I 84 I 84 ONEIDA Interstate Highway ID I 90 KOOTENAI Interstate Highway ID I 90 SHOSHONE Interstate Highway IL I 155 LOGAN Interstate Highway	IA	180	180	CEDAR	Interstate Highway
IA 180	IA	180	180	DALLAS	Interstate Highway
IA I80 I80 JOHNSON Interstate Highway IA I80 I80 POLK Interstate Highway IA I80 POLK Interstate Highway IA I80 POWESHIEK Interstate Highway IA I80 SCOTT Interstate Highway ID I15 I15 ONEIDA Interstate Highway ID I90 SHOSHONE Interstate Highway ID I90 SHOSHONE Interstate Highway III IIII Interstate Highway III IIII IIII Interstate Highway III IIII IIII Interstate Highway III IIII IIII INTERSTATE HIGHWAY	IA	180	180	IOWA	Interstate Highway
IA 180 180 POLK Interstate Highway IA 180 POLK Interstate Highway IA 180 POTTAWATTAMIE Interstate Highway IA 180 POWESHIEK Interstate Highway IA 180 SCOTT Interstate Highway ID 115 I15 ONEIDA Interstate Highway ID 190 I90 KOOTENAI Interstate Highway ID 190 SHOSHONE Interstate Highway ID 190 SHOSHONE Interstate Highway	IA	180	180	JASPER	Interstate Highway
IA I80 I80 POLK Interstate Highway IA I80 POTTAWATTAMIE Interstate Highway IA I80 POWESHIEK Interstate Highway IA I80 SCOTT Interstate Highway ID I15 I15 ONEIDA Interstate Highway ID I84 I84 ONEIDA Interstate Highway ID I90 KOOTENAI Interstate Highway ID I90 SHOSHONE Interstate Highway IL I155 LOGAN Interstate Highway	IA	180	180	JOHNSON	Interstate Highway
IA I80 I80 POTTAWATTAMIE Interstate Highway IA I80 I80 POWESHIEK Interstate Highway IA I80 I80 SCOTT Interstate Highway ID I15 I15 ONEIDA Interstate Highway ID I84 ONEIDA Interstate Highway ID I90 SHOSHONE Interstate Highway IL I155 LOGAN Interstate Highway	IA	180	180	MADISON	Interstate Highway
IA I80 I80 POWESHIEK Interstate Highway IA I80 SCOTT Interstate Highway ID I15 ONEIDA Interstate Highway ID I84 ONEIDA Interstate Highway ID I90 FOOTENAI Interstate Highway ID I90 SHOSHONE Interstate Highway IL I155 LOGAN Interstate Highway	IA	180	180	POLK	Interstate Highway
IA I80 I80 SCOTT Interstate Highway ID I15 ONEIDA Interstate Highway ID I84 ONEIDA Interstate Highway ID I90 KOOTENAI Interstate Highway ID I90 SHOSHONE Interstate Highway IL I155 LOGAN Interstate Highway	IA	180	180	POTTAWATTAMIE	Interstate Highway
ID I 15 I 15 ONEIDA Interstate Highway ID I 84 ONEIDA Interstate Highway ID I 90 I 90 KOOTENAI Interstate Highway ID I 90 SHOSHONE Interstate Highway IL I 155 LOGAN Interstate Highway	IA	180	180	POWESHIEK	Interstate Highway
ID 184 I 84 ONEIDA Interstate Highway ID 190 I 90 KOOTENAI Interstate Highway ID 190 SHOSHONE Interstate Highway IL 1155 LOGAN Interstate Highway	IA	180	180	SCOTT	Interstate Highway
ID 190 I 190 KOOTENAI Interstate Highway ID 190 SHOSHONE Interstate Highway IL 1155 LOGAN Interstate Highway	ID	I 15	I 15	ONEIDA	Interstate Highway
ID 190 I 190 SHOSHONE Interstate Highway IL I 155 LOGAN Interstate Highway	ID	184	184	ONEIDA	Interstate Highway
IL I 155 LOGAN Interstate Highway	ID	190	190	KOOTENAI	Interstate Highway
	ID	190	190	SHOSHONE	Interstate Highway
IL I 155 TAZEWELL Interstate Highway	IL	I 155	I 155	LOGAN	Interstate Highway
	IL	I 155	I 155	TAZEWELL	Interstate Highway

State	Road Name	Route Sign	County Name	Description
IL	I 172	I 172	ADAMS	Interstate Highway
IL	I 172	I 172	PIKE	Interstate Highway
IL	I 180	I 180	BUREAU	Interstate Highway
IL	I 180	I 180	PUTNAM	Interstate Highway
IL	KENNEDY EXPY	I 190	СООК	Interstate Highway
IL	124	124	JOHNSON	Interstate Highway
IL	124	124	MASSAC	Interstate Highway
IL	124	124	WILLIAMSON	Interstate Highway
IL	1255	1255	MADISON	Interstate Highway
IL	1255	1255	MONROE	Interstate Highway
IL	1255	1255	ST. CLAIR	Interstate Highway
IL	1270	1270	MADISON	Interstate Highway
IL	1280	1280	ROCK ISLAND	Interstate Highway
IL	1290	1290	СООК	Interstate Highway
IL	1290	1290	DUPAGE	Interstate Highway
IL	1294	1294	СООК	Interstate Highway
IL	1294	1294	DUPAGE	Interstate Highway
IL	1294	1294	LAKE	Interstate Highway
IL	1355	1355	СООК	Interstate Highway
IL	1355	1355	DUPAGE	Interstate Highway
IL	1355	1355	WILL	Interstate Highway
IL	139	139	LASALLE	Interstate Highway
IL	139	139	LEE	Interstate Highway
IL	139	139	MARSHALL	Interstate Highway
IL	139	139	MCLEAN	Interstate Highway
IL	139	139	OGLE	Interstate Highway
IL	139	139	WINNEBAGO	Interstate Highway
IL	139	139	WOODFORD	Interstate Highway
IL	1474	1474	PEORIA	Interstate Highway
IL	1474	1474	TAZEWELL	Interstate Highway

State	Road Name	Route Sign	County Name	Description
IL	155	155	СООК	Interstate Highway
IL	155	155	DUPAGE	Interstate Highway
IL	155	155	GRUNDY	Interstate Highway
IL	155	155	LIVINGSTON	Interstate Highway
IL	155	155	LOGAN	Interstate Highway
IL	155	155	MACOUPIN	Interstate Highway
IL	155	155	MADISON	Interstate Highway
IL	155	155	MCLEAN	Interstate Highway
IL	155	155	MONTGOMERY	Interstate Highway
IL	155	155	SANGAMON	Interstate Highway
IL	155	155	ST. CLAIR	Interstate Highway
IL	155	155	WILL	Interstate Highway
IL	157	157	ALEXANDER	Interstate Highway
IL	157	157	CHAMPAIGN	Interstate Highway
IL	157	157	CLAY	Interstate Highway
IL	157	157	COLES	Interstate Highway
IL	157	157	СООК	Interstate Highway
IL	157	157	CUMBERLAND	Interstate Highway
IL	157	157	DOUGLAS	Interstate Highway
IL	157	157	EFFINGHAM	Interstate Highway
IL	157	157	FAYETTE	Interstate Highway
IL	157	157	FORD	Interstate Highway
IL	157	157	FRANKLIN	Interstate Highway
IL	157	157	IROQUOIS	Interstate Highway
IL	157	157	JEFFERSON	Interstate Highway
IL	157	157	JOHNSON	Interstate Highway
IL	157	157	KANKAKEE	Interstate Highway
IL	157	157	MARION	Interstate Highway
IL	157	157	PULASKI	Interstate Highway
IL	157	157	UNION	Interstate Highway

State	Road Name	Route Sign	County Name	Description
IL	157	157	WILL	Interstate Highway
IL	157	157	WILLIAMSON	Interstate Highway
IL	164	164	CLINTON	Interstate Highway
IL	164	164	JEFFERSON	Interstate Highway
IL	164	164	ST. CLAIR	Interstate Highway
IL	164	164	WASHINGTON	Interstate Highway
IL	164	164	WAYNE	Interstate Highway
IL	164	164	WHITE	Interstate Highway
IL	170	170	BOND	Interstate Highway
IL	170	170	CLARK	Interstate Highway
IL	170	170	CUMBERLAND	Interstate Highway
IL	170	170	EFFINGHAM	Interstate Highway
IL	170	170	FAYETTE	Interstate Highway
IL	170	170	MADISON	Interstate Highway
IL	170	170	ST. CLAIR	Interstate Highway
IL	172	172	CHAMPAIGN	Interstate Highway
IL	172	172	MACON	Interstate Highway
IL	172	172	MORGAN	Interstate Highway
IL	172	172	PIATT	Interstate Highway
IL	172	172	PIKE	Interstate Highway
IL	172	172	SANGAMON	Interstate Highway
IL	172	172	SCOTT	Interstate Highway
IL	174	174	CHAMPAIGN	Interstate Highway
IL	174	174	DEWITT	Interstate Highway
IL	174	174	HENRY	Interstate Highway
IL	174	174	KNOX	Interstate Highway
IL	174	174	MCLEAN	Interstate Highway
IL	174	174	PEORIA	Interstate Highway
IL	174	174	PIATT	Interstate Highway
IL	174	174	ROCK ISLAND	Interstate Highway

State	Road Name	Route Sign	County Name	Description
IL	174	174	TAZEWELL	Interstate Highway
IL	174	174	VERMILION	Interstate Highway
IL	174	174	WOODFORD	Interstate Highway
IL	180	180	BUREAU	Interstate Highway
IL	180	180	СООК	Interstate Highway
IL	180	180	GRUNDY	Interstate Highway
IL	180	180	HENRY	Interstate Highway
IL	180	180	LASALLE	Interstate Highway
IL	180	180	ROCK ISLAND	Interstate Highway
IL	180	180	WILL	Interstate Highway
IL	188	188	СООК	Interstate Highway
IL	188	188	DEKALB	Interstate Highway
IL	188	188	DUPAGE	Interstate Highway
IL	188	188	KANE	Interstate Highway
IL	188	188	LEE	Interstate Highway
IL	188	188	OGLE	Interstate Highway
IL	188	188	ROCK ISLAND	Interstate Highway
IL	188	188	WHITESIDE	Interstate Highway
IL	190	190	BOONE	Interstate Highway
IL	190	190	СООК	Interstate Highway
IL	KENNEDY EXPY	190	СООК	Interstate Highway
IL	190	190	KANE	Interstate Highway
IL	190	190	MCHENRY	Interstate Highway
IL	190	190	WINNEBAGO	Interstate Highway
IL	KENNEDY EXPY	194	СООК	Interstate Highway
IL	194	194	СООК	Interstate Highway
IL	194	194	LAKE	Interstate Highway
IN	1265	1265	CLARK	Interstate Highway
IN	1265	1265	FLOYD	Interstate Highway
IN	1275	1275	DEARBORN	Interstate Highway

State	Road Name	Route Sign	County Name	Description
IN	1465	I 465	BOONE	Interstate Highway
IN	1 465	I 465	HAMILTON	Interstate Highway
IN	1465	I 465	MARION	Interstate Highway
IN	1469	I 469	ALLEN	Interstate Highway
IN	164	164	CRAWFORD	Interstate Highway
IN	164	164	DUBOIS	Interstate Highway
IN	164	164	FLOYD	Interstate Highway
IN	164	164	GIBSON	Interstate Highway
IN	164	164	HARRISON	Interstate Highway
IN	164	164	PERRY	Interstate Highway
IN	164	164	POSEY	Interstate Highway
IN	164	164	SPENCER	Interstate Highway
IN	164	164	VANDERBURGH	Interstate Highway
IN	164	164	WARRICK	Interstate Highway
IN	165	I 65	BARTHOLOMEW	Interstate Highway
IN	165	I 65	BOONE	Interstate Highway
IN	165	165	CLARK	Interstate Highway
IN	165	165	CLINTON	Interstate Highway
IN	165	I 65	HENDRICKS	Interstate Highway
IN	165	I 65	JACKSON	Interstate Highway
IN	165	I 65	JASPER	Interstate Highway
IN	165	I 65	JOHNSON	Interstate Highway
IN	165	I 65	LAKE	Interstate Highway
IN	165	165	MARION	Interstate Highway
IN	165	165	NEWTON	Interstate Highway
IN	165	165	SCOTT	Interstate Highway
IN	165	165	SHELBY	Interstate Highway
IN	165	165	TIPPECANOE	Interstate Highway
IN	165	165	WHITE	Interstate Highway
IN	169	169	ALLEN	Interstate Highway

State	Road Name	Route Sign	County Name	Description
IN	169	169	DAVIESS	Interstate Highway
IN	169	169	DEKALB	Interstate Highway
IN	169	169	DELAWARE	Interstate Highway
IN	169	169	GIBSON	Interstate Highway
IN	169	169	GRANT	Interstate Highway
IN	169	169	GREENE	Interstate Highway
IN	169	169	HAMILTON	Interstate Highway
IN	169	169	HUNTINGTON	Interstate Highway
IN	169	169	MADISON	Interstate Highway
IN	169	169	MARION	Interstate Highway
IN	169	169	MONROE	Interstate Highway
IN	169	169	PIKE	Interstate Highway
IN	169	169	STEUBEN	Interstate Highway
IN	169	169	VANDERBURGH	Interstate Highway
IN	169	169	WARRICK	Interstate Highway
IN	169	169	WELLS	Interstate Highway
IN	170	170	CLAY	Interstate Highway
IN	170	170	HANCOCK	Interstate Highway
IN	170	170	HENDRICKS	Interstate Highway
IN	170	170	HENRY	Interstate Highway
IN	170	170	MARION	Interstate Highway
IN	170	170	MORGAN	Interstate Highway
IN	170	170	PUTNAM	Interstate Highway
IN	170	170	VIGO	Interstate Highway
IN	170	170	WAYNE	Interstate Highway
IN	174	174	BOONE	Interstate Highway
IN	174	174	DEARBORN	Interstate Highway
IN	174	174	DECATUR	Interstate Highway
IN	174	174	FOUNTAIN	Interstate Highway
IN	174	174	FRANKLIN	Interstate Highway

State	Road Name	Route Sign	County Name	Description
IN	174	174	HENDRICKS	Interstate Highway
IN	174	174	MARION	Interstate Highway
IN	174	174	MONTGOMERY	Interstate Highway
IN	174	174	RIPLEY	Interstate Highway
IN	174	174	RUSH	Interstate Highway
IN	174	174	SHELBY	Interstate Highway
IN	174	174	VERMILLION	Interstate Highway
IN	180	180	ELKHART	Interstate Highway
IN	180	180	LAGRANGE	Interstate Highway
IN	180	180	LAKE	Interstate Highway
IN	180	180	LAPORTE	Interstate Highway
IN	180	180	PORTER	Interstate Highway
IN	180	180	ST. JOSEPH	Interstate Highway
IN	180	180	STEUBEN	Interstate Highway
IN	I 865	1865	BOONE	Interstate Highway
IN	190	190	LAKE	Interstate Highway
IN	194	194	LAKE	Interstate Highway
IN	194	194	LAPORTE	Interstate Highway
IN	194	194	PORTER	Interstate Highway
IN	BINFORD BLVD		MARION	Interstate Highway
KS	170	170	DICKINSON	Interstate Highway
KS	170	170	DOUGLAS	Interstate Highway
KS	170	170	ELLIS	Interstate Highway
KS	170	170	ELLSWORTH	Interstate Highway
KS	170	170	GEARY	Interstate Highway
KS	170	170	GOVE	Interstate Highway
KS	170	170	LEAVENWORTH	Interstate Highway
KS	170	170	LINCOLN	Interstate Highway
KS	170	170	LOGAN	Interstate Highway
KS	170	170	RILEY	Interstate Highway

State	Road Name	Route Sign	County Name	Description
KS	170	170	RUSSELL	Interstate Highway
KS	170	170	SALINE	Interstate Highway
KS	170	170	SHAWNEE	Interstate Highway
KS	170	170	SHERMAN	Interstate Highway
KS	170	170	THOMAS	Interstate Highway
KS	170	170	TREGO	Interstate Highway
KS	170	170	WABAUNSEE	Interstate Highway
KS	170	170	WYANDOTTE	Interstate Highway
KY	I 165	I 165	BUTLER	Interstate Highway
KY	I 165	I 165	DAVIESS	Interstate Highway
KY	I 165	I 165	OHIO	Interstate Highway
KY	I 165	I 165	WARREN	Interstate Highway
KY	I 169	I 169	CHRISTIAN	Interstate Highway
KY	I 169	I 169	HOPKINS	Interstate Highway
KY	124	124	CALDWELL	Interstate Highway
KY	124	124	CHRISTIAN	Interstate Highway
KY	124	124	LIVINGSTON	Interstate Highway
KY	124	124	LYON	Interstate Highway
KY	124	124	MARSHALL	Interstate Highway
KY	124	124	MCCRACKEN	Interstate Highway
KY	124	124	TRIGG	Interstate Highway
KY	1264	1264	JEFFERSON	Interstate Highway
KY	1265	1265	JEFFERSON	Interstate Highway
KY	1275	1275	BOONE	Interstate Highway
KY	1275	1275	CAMPBELL	Interstate Highway
KY	1275	1275	KENTON	Interstate Highway
KY	1471	I 471	CAMPBELL	Interstate Highway
KY	164	164	BATH	Interstate Highway
KY	164	164	BOYD	Interstate Highway
KY	164	164	CARTER	Interstate Highway

State	Road Name	Route Sign	County Name	Description
KY	164	164	CLARK	Interstate Highway
KY	164	164	FAYETTE	Interstate Highway
KY	164	164	FRANKLIN	Interstate Highway
KY	164	164	JEFFERSON	Interstate Highway
KY	164	164	MONTGOMERY	Interstate Highway
KY	164	164	ROWAN	Interstate Highway
KY	164	164	SCOTT	Interstate Highway
KY	164	164	SHELBY	Interstate Highway
KY	164	164	WOODFORD	Interstate Highway
KY	165	165	BARREN	Interstate Highway
KY	165	165	BULLITT	Interstate Highway
KY	165	165	EDMONSON	Interstate Highway
KY	165	165	HARDIN	Interstate Highway
KY	165	165	HART	Interstate Highway
KY	165	165	JEFFERSON	Interstate Highway
KY	165	165	LARUE	Interstate Highway
KY	165	165	SIMPSON	Interstate Highway
KY	165	165	WARREN	Interstate Highway
KY	169	I 69	CALDWELL	Interstate Highway
KY	PENNYRILE PKWY	169	HENDERSON	Other Controlled Access Highway
KY	PENNYRILE PKWY	169	HOPKINS	Interstate Highway
KY	169	169	HOPKINS	Interstate Highway
KY	I 69 NB	169	LYON	Interstate Highway
KY	169	169	LYON	Interstate Highway
KY	JULIAN M CARROLL PURCHASE PKWY	169	MARSHALL	Other Controlled Access Highway
KY	PENNYRILE PKWY	169	WEBSTER	Interstate Highway
KY	171	I 71	BOONE	Interstate Highway
KY	171	I 71	CARROLL	Interstate Highway
KY	171	I 71	GALLATIN	Interstate Highway

KY 171 HENRY Interstate Highway KY 171 171 JEFFERSON Interstate Highway KY 171 171 JEFFERSON Interstate Highway KY 171 171 DLDHAM Interstate Highway KY 175 175 BOONE Interstate Highway KY 175 FAYETTE Interstate Highway KY 175 FAYETTE Interstate Highway KY 175 GRANT Interstate Highway KY 175 KENTON Interstate Highway KY 175 ROCKCASILE Interstate Highway KY 175 ROCKCASILE Interstate Highway KY 175 ROCKCASILE Interstate Highway KY 175 SCOTT Interstate Highway KY 170 ACADIA Interstate Highway LA 110 110 ACACISEU Interstate Highway LA 110 110 ASCENSION Interstate	State	Road Name	Route Sign	County Name	Description
	KY	171	171	HENRY	Interstate Highway
KY 171 TRIMBLE Interstate Highway KY 175 BOONE Interstate Highway KY 175 BOONE Interstate Highway KY 175 FAYETTE Interstate Highway KY 175 GRANT Interstate Highway KY 175 KENTON Interstate Highway KY 175 MADISON Interstate Highway KY 175 ROCKCASTLE Interstate Highway KY 175 ROCKCASTLE Interstate Highway KY 175 SCOTT Interstate Highway KY SR 53 OLDHAM Arteriat or Major Collector LA 110 110 ASCENSION Interstate Highway LA 110 110 ASCENSION Interstate Highway LA 110 110 EAST BATON ROUGE Interstate Highway LA 110 110 JEFFERSON Interstate Highway LA 110 110 JEFFERSON DAVIS Interst	KY	171	171	JEFFERSON	Interstate Highway
	KY	171	171	OLDHAM	Interstate Highway
KY 175 FAYETTE Interstate Highway KY 175 175 GRANT Interstate Highway KY 175 175 KENTON Interstate Highway KY 175 175 MADISON Interstate Highway KY 175 175 ROCKCASTLE Interstate Highway KY 175 175 SCOIT Interstate Highway KY 175 SCOIT Interstate Highway KY 175 SCOIT Interstate Highway LA 110 110 ACADIA Interstate Highway LA 110 110 ASCENSION Interstate Highway LA 110 110 EAST BATON ROUGE Interstate Highway LA 110 110 IBERVILLE Interstate Highway LA 110 110 JEFFERSON Interstate Highway LA 110 110 LAFAYETTE Interstate Highway LA 110 110 ST. CHARLES <	KY	171	171	TRIMBLE	Interstate Highway
KY 175 175 GRANT Interstate Highway KY 175 175 KENTON Interstate Highway KY 175 175 MADISON Interstate Highway KY 175 175 ROCKCASTLE Interstate Highway KY 175 175 SCOTT Interstate Highway KY 175 SR 53 OLDHAM Arterial or Major Collector LA 110 110 ACADIA Interstate Highway LA 110 110 ASCENSION Interstate Highway LA 110 110 EAST BATON ROUGE Interstate Highway LA 110 110 IBERVILLE Interstate Highway LA 110 110 JEFFERSON Interstate Highway LA 110 110 JEFFERSON DAVIS Interstate Highway LA 110 110 JEFFERSON DAVIS Interstate Highway LA 110 110 ST.CHARLES Interstate Highway	KY	175	175	BOONE	Interstate Highway
KY 175 KENTON Interstate Highway KY 175 175 MADISON Interstate Highway KY 175 175 ROCKCASTLE Interstate Highway KY 175 175 SCOTT Interstate Highway KY SR53 OLDHAM Arterial or Major Collector LA 110 110 ACADIA Interstate Highway LA 110 110 ASCENSION Interstate Highway LA 110 110 CALCASIEU Interstate Highway LA 110 110 EAST BATON ROUGE Interstate Highway LA 110 110 JEFFERSON Interstate Highway LA 110 110 JEFFERSON DAVIS Interstate Highway LA 110 110 JEFFERSON DAVIS Interstate Highway LA 110 110 DARLEANS Interstate Highway LA 110 110 ST. CHARLES Interstate Highway LA 110	KY	175	175	FAYETTE	Interstate Highway
KY 175 MADISON Interstate Highway KY 175 175 ROCKCASTLE Interstate Highway KY 175 175 SCOTT Interstate Highway KY SR 53 OLDHAM Arteriat or Major Collector LA 110 110 ACADIA Interstate Highway LA 110 110 ASCENSION Interstate Highway LA 110 110 CALCASIEU Interstate Highway LA 110 110 EAST BATON ROUGE Interstate Highway LA 110 110 JEFFERSON Interstate Highway LA 110 110 JEFFERSON DAVIS Interstate Highway LA 110 110 JEFFERSON DAVIS Interstate Highway LA 110 110 ORLEANS Interstate Highway LA 110 110 ST. CHARLES Interstate Highway LA 110 110 ST. JAMES Interstate Highway LA 110	KY	175	175	GRANT	Interstate Highway
KY 175 175 ROCKCASTLE Interstate Highway KY 175 175 SCOTT Interstate Highway KY SR 53 SR 53 OLDHAM Arterial or Major Collector LA 110 110 ACADIA Interstate Highway LA 110 110 ASCENSION Interstate Highway LA 110 110 EAST BATON ROUGE Interstate Highway LA 110 110 IBERVILLE Interstate Highway LA 110 110 JEFFERSON Interstate Highway LA 110 110 JEFFERSON DAVIS Interstate Highway LA 110 110 DREANS Interstate Highway LA 110 110 ORLEANS Interstate Highway LA 110 110 ST. CHARLES Interstate Highway LA 110 110 ST. JOHN THE BAPTIST Interstate Highway LA 110 110 ST. MARTIN Interstate Highway	KY	175	175	KENTON	Interstate Highway
KY 175 175 SCOTT Interstate Highway KY SR 53 SR 53 OLDHAM Arterial or Major Collector LA I 10 I 10 ACADIA Interstate Highway LA I 10 I 10 ASCENSION Interstate Highway LA I 10 I 10 CALCASIEU Interstate Highway LA I 10 I 10 IBERVILLE Interstate Highway LA I 10 I 10 JEFFERSON Interstate Highway LA I 10 I 10 JEFFERSON DAVIS Interstate Highway LA I 10 I 10 JEFFERSON DAVIS Interstate Highway LA I 10 I 10 CALCASIEU Interstate Highway LA I 10 I 10 JEFFERSON DAVIS Interstate Highway LA I 10 I 10 CALCASIEU Interstate Highway LA I 10 I 10 ST. CHARLES Interstate Highway LA I 10 I 10 ST. JAMES Interstate High	KY	175	175	MADISON	Interstate Highway
KY SR 53 SR 53 OLDHAM Arterial or Major Collector LA I10 I10 ACADIA Interstate Highway LA I10 I10 ASCENSION Interstate Highway LA I10 I10 EAST BATON ROUGE Interstate Highway LA I10 I10 I10 IBERVILLE Interstate Highway LA I10 I10 I10 JEFFERSON Interstate Highway LA I10 I10 JEFFERSON Interstate Highway LA I10 I10 JEFFERSON DAVIS Interstate Highway LA I10 I10 LAFAYETTE Interstate Highway LA I10 I10 ST. CHARLES Interstate Highway LA I10 I10 ST. JAMES Interstate Highway LA I10 I10 ST. TAMANIN Interstate Highway LA I110 I110 WEST BATON ROUGE Interstate Highway LA I110 I110 EAST BATON ROUGE Interstate Highway LA I110 I110 EAST BATON ROUGE Interstate Highway	KY	175	175	ROCKCASTLE	Interstate Highway
LA 110 110 ACADIA Interstate Highway LA 110 110 ASCENSION Interstate Highway LA 110 110 CALCASIEU Interstate Highway LA 110 110 EAST BATON ROUGE Interstate Highway LA 110 110 BERVILLE Interstate Highway LA 110 110 JEFFERSON Interstate Highway LA 110 110 JEFFERSON Interstate Highway LA 110 110 LAFAYETTE Interstate Highway LA 110 110 ORLEANS Interstate Highway LA 110 110 ST. CHARLES Interstate Highway LA 110 110 ST. JAMES Interstate Highway LA 110 110 ST. JAMES Interstate Highway LA 110 110 ST. JOHN THE BAPTIST Interstate Highway LA 110 110 ST. MARTIN Interstate Highway LA 110 110 ST. TAMMANY Interstate Highway LA 110 110 ST. TAMMANY Interstate Highway LA 110 I10 ST. TAMMANY Interstate Highway LA 1110 I110 EAST BATON ROUGE Interstate Highway LA I110 I110 EAST BATON ROUGE Interstate Highway	KY	175	175	SCOTT	Interstate Highway
LA 110	KY	SR 53	SR 53	OLDHAM	Arterial or Major Collector
LA 110	LA	l 10	I 10	ACADIA	Interstate Highway
LA I 10 I 10 I 10 IBERVILLE Interstate Highway LA I 10 I 10 IBERVILLE Interstate Highway LA I 10 I 1	LA	I 10	I 10	ASCENSION	Interstate Highway
LA I10 I10 IBERVILLE Interstate Highway LA I10 I10 JEFFERSON Interstate Highway LA I10 I10 JEFFERSON DAVIS Interstate Highway LA I10 I10 LAFAYETTE Interstate Highway LA I10 I10 ORLEANS Interstate Highway LA I10 I10 ST. CHARLES Interstate Highway LA I10 I10 ST. JAMES Interstate Highway LA I10 I10 ST. JOHN THE BAPTIST Interstate Highway LA I10 I10 ST. MARTIN Interstate Highway LA I10 I10 ST. TAMMANY Interstate Highway LA I110 I110 EAST BATON ROUGE Interstate Highway LA I110 I110 EAST BATON ROUGE Interstate Highway LA I110 I110 EAST BATON ROUGE Interstate Highway	LA	I 10	I 10	CALCASIEU	Interstate Highway
LA I10 I10 JEFFERSON Interstate Highway LA I10 I10 JEFFERSON DAVIS Interstate Highway LA I10 I10 LAFAYETTE Interstate Highway LA I10 I10 ORLEANS Interstate Highway LA I10 I10 ST. CHARLES Interstate Highway LA I10 I10 ST. JAMES Interstate Highway LA I10 I10 ST. JOHN THE BAPTIST Interstate Highway LA I10 I10 ST. MARTIN Interstate Highway LA I10 I10 ST. TAMMANY Interstate Highway LA I110 I110 EAST BATON ROUGE Interstate Highway LA I110 I110 EAST BATON ROUGE Interstate Highway	LA	I 10	I 10	EAST BATON ROUGE	Interstate Highway
LA I10 I10 JEFFERSON DAVIS Interstate Highway LA I10 I10 LAFAYETTE Interstate Highway LA I10 I10 ORLEANS Interstate Highway LA I10 I10 ST. CHARLES Interstate Highway LA I10 I10 ST. JAMES Interstate Highway LA I10 I10 ST. JOHN THE BAPTIST Interstate Highway LA I10 I10 ST. MARTIN Interstate Highway LA I10 I10 ST. TAMMANY Interstate Highway LA I10 I10 EAST BATON ROUGE Interstate Highway LA I110 I110 EAST BATON ROUGE Interstate Highway	LA	110	I 10	IBERVILLE	Interstate Highway
LA I10 I10 CRLEANS Interstate Highway LA I10 ST. CHARLES Interstate Highway LA I10 ST. CHARLES Interstate Highway LA I10 ST. JOHN THE BAPTIST Interstate Highway LA I10 ST. MARTIN Interstate Highway LA I10 ST. TAMMANY Interstate Highway LA I110 ST. TAMMANY Interstate Highway	LA	110	I 10	JEFFERSON	Interstate Highway
LA I10 I10 ST. CHARLES Interstate Highway LA I10 ST. CHARLES Interstate Highway LA I10 ST. JAMES Interstate Highway LA I10 ST. JOHN THE BAPTIST Interstate Highway LA I10 ST. MARTIN Interstate Highway LA I10 ST. TAMMANY Interstate Highway LA I110 ST. TAMMANY Interstate Highway	LA	110	I 10	JEFFERSON DAVIS	Interstate Highway
LA I10 I10 ST. CHARLES Interstate Highway LA I10 I10 ST. JAMES Interstate Highway LA I10 I10 ST. JOHN THE BAPTIST Interstate Highway LA I10 I10 ST. MARTIN Interstate Highway LA I10 I10 ST. TAMMANY Interstate Highway LA I10 I10 WEST BATON ROUGE Interstate Highway LA I110 I110 EAST BATON ROUGE Interstate Highway LA I110 I110 EAST BATON ROUGE Interstate Highway LA I110 I110 EAST BATON ROUGE Interstate Highway	LA	l 10	I 10	LAFAYETTE	Interstate Highway
LA I10 I10 ST. JAMES Interstate Highway LA I10 ST. JOHN THE BAPTIST Interstate Highway LA I10 I10 ST. MARTIN Interstate Highway LA I10 I10 ST. TAMMANY Interstate Highway LA I10 I10 WEST BATON ROUGE Interstate Highway LA I110 I110 EAST BATON ROUGE Interstate Highway LA I110 I110 EAST BATON ROUGE Interstate Highway LA I112 EAST BATON ROUGE Interstate Highway	LA	I 10	I 10	ORLEANS	Interstate Highway
LA I10 I10 ST. JOHN THE BAPTIST Interstate Highway LA I10 I10 ST. MARTIN Interstate Highway LA I10 I10 ST. TAMMANY Interstate Highway LA I10 I10 WEST BATON ROUGE Interstate Highway LA I110 I110 EAST BATON ROUGE Interstate Highway LA I12 EAST BATON ROUGE Interstate Highway	LA	I 10	I 10	ST. CHARLES	Interstate Highway
LA I10 I10 ST. MARTIN Interstate Highway LA I10 I10 ST. TAMMANY Interstate Highway LA I10 I10 WEST BATON ROUGE Interstate Highway LA I110 I110 EAST BATON ROUGE Interstate Highway LA I12 I12 EAST BATON ROUGE Interstate Highway	LA	I 10	I 10	ST. JAMES	Interstate Highway
LA I 10 I 10 ST. TAMMANY Interstate Highway LA I 10 WEST BATON ROUGE Interstate Highway LA I 110 EAST BATON ROUGE Interstate Highway LA I 12 EAST BATON ROUGE Interstate Highway	LA	110	I 10	ST. JOHN THE BAPTIST	Interstate Highway
LA I 10 I 10 WEST BATON ROUGE Interstate Highway LA I 110 EAST BATON ROUGE Interstate Highway LA I 12 EAST BATON ROUGE Interstate Highway	LA	110	I 10	ST. MARTIN	Interstate Highway
LA I 110 I 110 EAST BATON ROUGE Interstate Highway LA I 12 EAST BATON ROUGE Interstate Highway	LA	110	I 10	ST. TAMMANY	Interstate Highway
LA I 12 EAST BATON ROUGE Interstate Highway	LA	110	I 10	WEST BATON ROUGE	Interstate Highway
	LA	I 110	I 110	EAST BATON ROUGE	Interstate Highway
LA I 12 LIVINGSTON Interstate Highway	LA	l 12	l 12	EAST BATON ROUGE	Interstate Highway
	LA	l 12	l 12	LIVINGSTON	Interstate Highway

State	Road Name	Route Sign	County Name	Description
LA	l 12	I 12	ST. TAMMANY	Interstate Highway
LA	l 12	I 12	TANGIPAHOA	Interstate Highway
LA	1210	1210	CALCASIEU	Interstate Highway
LA	1310	1310	ST. CHARLES	Interstate Highway
LA	149	149	AVOYELLES	Interstate Highway
LA	149	149	EVANGELINE	Interstate Highway
LA	149	149	LAFAYETTE	Interstate Highway
LA	149	149	NATCHITOCHES	Interstate Highway
LA	149	149	RAPIDES	Interstate Highway
LA	149	149	ST. LANDRY	Interstate Highway
LA	1510	1510	ORLEANS	Interstate Highway
LA	155	155	ORLEANS	Interstate Highway
LA	155	155	ST. JOHN THE BAPTIST	Interstate Highway
LA	155	155	ST. TAMMANY	Interstate Highway
LA	155	155	TANGIPAHOA	Interstate Highway
LA	159	159	ST. TAMMANY	Interstate Highway
LA	1610	I 610	ORLEANS	Interstate Highway
LA	SR 21	SR 21	ST. TAMMANY	Arterial or Major Collector
LA	US 190 B	US 190 B	ST. TAMMANY	Arterial or Major Collector
LA	E BOSTON	US 190 B	ST. TAMMANY	Arterial or Major Collector
LA	US 90 BUSINESS	US 90 B	JEFFERSON	Other Controlled Access Highway
LA	US 90 BUSINESS	US 90 B	ORLEANS	Other Controlled Access Highway
LA	PONCHARTRAIN EXPY	US 90 B	ORLEANS	Other Controlled Access Highway
LA	S FIREHOUSE RD		JEFFERSON	Local Road
LA	SERVICE RD		JEFFERSON	Local Road
LA	AIRLINE DR		JEFFERSON	Local Road
LA	AVONDALE GARDEN RD		JEFFERSON	Arterial or Major Collector
LA	N CAUSEWAY BLVD		JEFFERSON	Arterial or Major Collector
LA	ELYSIAN FIELDS RD		ORLEANS	Arterial or Major Collector

State	Road Name	Route Sign	County Name	Description
LA	RAMP		ORLEANS	Arterial or Major Collector
LA	TCHOUPITOULAS ST		ORLEANS	Arterial or Major Collector
MA	I 190	I 190	WORCESTER	Interstate Highway
MA	I 195	I 195	BRISTOL	Interstate Highway
MA	I 195	I 195	PLYMOUTH	Interstate Highway
MA	1290	1290	MIDDLESEX	Interstate Highway
MA	1290	1290	WORCESTER	Interstate Highway
MA	1291	1291	HAMPDEN	Interstate Highway
MA	1295	1295	BRISTOL	Interstate Highway
MA	I 391	I 391	HAMPDEN	Interstate Highway
MA	1395	1395	WORCESTER	Interstate Highway
MA	1495	1495	BRISTOL	Interstate Highway
MA	1495	1495	ESSEX	Interstate Highway
MA	I 495	I 495	MIDDLESEX	Interstate Highway
MA	I 495	I 495	NORFOLK	Interstate Highway
MA	1495	1495	PLYMOUTH	Interstate Highway
MA	1495	1495	WORCESTER	Interstate Highway
MA	184	184	WORCESTER	Interstate Highway
MA	MASSACHUSETTS TPKE	190	BERKSHIRE	Interstate Highway
MA	MASSACHUSETTS TPKE	190	HAMPDEN	Interstate Highway
MA	MASSACHUSETTS TPKE	190	MIDDLESEX	Interstate Highway
MA	MASSACHUSETTS TPKE	190	SUFFOLK	Interstate Highway
MA	MASSACHUSETTS TPKE	190	WORCESTER	Interstate Highway
MA	191	191	FRANKLIN	Interstate Highway
MA	191	191	HAMPDEN	Interstate Highway
MA	191	191	HAMPSHIRE	Interstate Highway
MA	193	193	ESSEX	Interstate Highway
MA	193	193	MIDDLESEX	Interstate Highway
MA	193	193	NORFOLK	Interstate Highway
MA	193	193	SUFFOLK	Interstate Highway

State	Road Name	Route Sign	County Name	Description
MA	193 N	193 N	MIDDLESEX	Interstate Highway
MA	193 N	193 N	SUFFOLK	Interstate Highway
MA	195	195	BRISTOL	Interstate Highway
MA	195	195	ESSEX	Interstate Highway
MA	195	195	MIDDLESEX	Interstate Highway
MA	195	195	NORFOLK	Interstate Highway
MA	MA 146	MA 146	WORCESTER	Other Controlled Access Highway
MA	MA 1A	MA 1A	SUFFOLK	Other Controlled Access Highway
MA	MA 2	MA 2	MIDDLESEX	Other Controlled Access Highway
MA	MA 2	MA 2	WORCESTER	Other Controlled Access Highway
MA	HARBORSIDE DR		SUFFOLK	Arterial or Major Collector
MD	I 195	I 195	ANNE ARUNDEL	Interstate Highway
MD	I 195	I 195	BALTIMORE	Interstate Highway
MD	1270	1270	FREDERICK	Interstate Highway
MD	1270	1270	MONTGOMERY	Interstate Highway
MD	I 270 - EXPRESS LANES	1270	MONTGOMERY	Interstate Highway
MD	1270 S	1270 S	MONTGOMERY	Interstate Highway
MD	1295	1295	PRINCE GEORGE'S	Interstate Highway
MD	1370	1370	MONTGOMERY	Interstate Highway
MD	1395	1395	BALTIMORE CITY	Interstate Highway
MD	1495	1495	MONTGOMERY	Interstate Highway
MD	1495	1495	PRINCE GEORGE'S	Interstate Highway
MD	168	168	ALLEGANY	Interstate Highway
MD	168	168	GARRETT	Interstate Highway
MD	168	168	WASHINGTON	Interstate Highway
MD	1695	1695	ANNE ARUNDEL	Interstate Highway
MD	1695	1695	BALTIMORE	Interstate Highway
MD	170	170	BALTIMORE	Interstate Highway

State	Road Name	Route Sign	County Name	Description
MD	170	170	BALTIMORE CITY	Interstate Highway
MD	170	170	CARROLL	Interstate Highway
MD	170	170	FREDERICK	Interstate Highway
MD	170	170	HOWARD	Interstate Highway
MD	170	170	WASHINGTON	Interstate Highway
MD	1795	1795	BALTIMORE	Interstate Highway
MD	181	I 81	WASHINGTON	Interstate Highway
MD	183	183	BALTIMORE	Interstate Highway
MD	JONES FALLS EXPY	183	BALTIMORE	Interstate Highway
MD	183	183	BALTIMORE CITY	Interstate Highway
MD	1895	1895	ANNE ARUNDEL	Interstate Highway
MD	1895	1895	BALTIMORE	Interstate Highway
MD	1895	1895	BALTIMORE CITY	Interstate Highway
MD	1895	1895	HOWARD	Interstate Highway
MD	195	195	BALTIMORE	Interstate Highway
MD	195	195	BALTIMORE CITY	Interstate Highway
MD	195	195	CECIL	Interstate Highway
MD	195	195	HARFORD	Interstate Highway
MD	195	195	HOWARD	Interstate Highway
MD	195	195	PRINCE GEORGE'S	Interstate Highway
MD	197	197	ANNE ARUNDEL	Interstate Highway
MD	MD 100	MD 100	ANNE ARUNDEL	Other Controlled Access Highway
MD	MD 100	MD 100	HOWARD	Other Controlled Access Highway
MD	WATERLOO RD	MD 175	HOWARD	Arterial or Major Collector
MD	BALTIMORE-WASHINGTON PKWY	MD 295	ANNE ARUNDEL	Other Controlled Access Highway
MD	MD 995A	MD 995A	ANNE ARUNDEL	Arterial or Major Collector
MD	US 50	US 50	ANNE ARUNDEL	Other Controlled Access Highway
MD	US 50	US 50	PRINCE GEORGE'S	Interstate Highway

State	Road Name	Route Sign	County Name	Description
MD	US 50	US 50	QUEEN ANNE'S	Other Controlled Access Highway
MD	AVIATION BLVD		ANNE ARUNDEL	Arterial or Major Collector
MD	HANOVER ST		BALTIMORE CITY	Arterial or Major Collector
MD	1270 - LOCAL LANES		MONTGOMERY	Interstate Highway
ME	I 195	I 195	YORK	Interstate Highway
ME	1295	1295	CUMBERLAND	Interstate Highway
ME	195	195	ANDROSCOGGIN	Interstate Highway
ME	195	195	CUMBERLAND	Interstate Highway
ME	195	195	YORK	Interstate Highway
ME	VETERANS MEMORIAL BRG		CUMBERLAND	Arterial or Major Collector
ME	MAINE MALL RD		CUMBERLAND	Arterial or Major Collector
ME	MAINE TURNPIKE APPROACH RD		CUMBERLAND	Other Controlled Access Highway
MI	l 194	I 194	CALHOUN	Interstate Highway
MI	1196	I 196	ALLEGAN	Interstate Highway
MI	I 196	I 196	BERRIEN	Interstate Highway
MI	I 196	I 196	KENT	Interstate Highway
MI	I 196	I 196	OTTAWA	Interstate Highway
MI	I 196	I 196	VAN BUREN	Interstate Highway
MI	1275	1275	MONROE	Interstate Highway
MI	1275	1275	WAYNE	Interstate Highway
MI	1375	1375	WAYNE	Interstate Highway
MI	1475	1475	GENESEE	Interstate Highway
MI	1496	1496	EATON	Interstate Highway
MI	1496	1496	INGHAM	Interstate Highway
MI	1675	1675	SAGINAW	Interstate Highway
MI	169	169	BRANCH	Interstate Highway
MI	169	169	CALHOUN	Interstate Highway
MI	169	169	CLINTON	Interstate Highway
MI	169	169	EATON	Interstate Highway

State	Road Name	Route Sign	County Name	Description
MI	169	169	GENESEE	Interstate Highway
MI	169	169	LAPEER	Interstate Highway
MI	169	169	SHIAWASSEE	Interstate Highway
MI	169	169	ST. CLAIR	Interstate Highway
MI	1696	I 696	MACOMB	Interstate Highway
MI	1696	I 696	OAKLAND	Interstate Highway
MI	175	175	BAY	Interstate Highway
MI	175	175	GENESEE	Interstate Highway
MI	175	175	MONROE	Interstate Highway
MI	175	175	OAKLAND	Interstate Highway
MI	175	175	SAGINAW	Interstate Highway
MI	175	175	WAYNE	Interstate Highway
MI	194	194	BERRIEN	Interstate Highway
MI	194	194	CALHOUN	Interstate Highway
MI	194	194	JACKSON	Interstate Highway
MI	194	194	KALAMAZOO	Interstate Highway
MI	194	194	МАСОМВ	Interstate Highway
MI	194	194	ST. CLAIR	Interstate Highway
MI	194	194	VAN BUREN	Interstate Highway
MI	194	194	WASHTENAW	Interstate Highway
MI	194	194	WAYNE	Interstate Highway
MI	196	196	CLINTON	Interstate Highway
MI	196	196	EATON	Interstate Highway
MI	196	196	INGHAM	Interstate Highway
MI	196	196	IONIA	Interstate Highway
MI	196	196	KENT	Interstate Highway
MI	196	196	LIVINGSTON	Interstate Highway
MI	196	196	MUSKEGON	Interstate Highway
MI	196	196	OAKLAND	Interstate Highway
MI	196	196	OTTAWA	Interstate Highway

State	Road Name	Route Sign	County Name	Description
MI	196	196	WAYNE	Interstate Highway
MI	1296	US 131	KENT	Interstate Highway
MN	135	135	ANOKA	Interstate Highway
MN	135	135	CARLTON	Interstate Highway
MN	135	135	CHISAGO	Interstate Highway
MN	135	135	PINE	Interstate Highway
MN	135	135	ST. LOUIS	Interstate Highway
MN	135	135	WASHINGTON	Interstate Highway
MN	135E	135E	ANOKA	Interstate Highway
MN	135E	135E	RAMSEY	Interstate Highway
MN	135W	135W	ANOKA	Interstate Highway
MN	1494	I 494	WASHINGTON	Interstate Highway
MN	1535	1535	ST. LOUIS	Interstate Highway
MN	1694	1694	RAMSEY	Interstate Highway
MN	1694	1694	WASHINGTON	Interstate Highway
MN	194	194	RAMSEY	Interstate Highway
MN	194	194	WASHINGTON	Interstate Highway
МО	I 155	I 155	PEMISCOT	Interstate Highway
МО	I 170	I 170	ST. LOUIS	Interstate Highway
МО	1255	1255	ST. LOUIS	Interstate Highway
МО	1270	1270	ST. LOUIS	Interstate Highway
МО	1270	1270	ST. LOUIS CITY	Interstate Highway
МО	144	144	CRAWFORD	Interstate Highway
МО	144	144	FRANKLIN	Interstate Highway
МО	144	144	PHELPS	Interstate Highway
МО	144	144	ST. LOUIS	Interstate Highway
МО	144	144	ST. LOUIS CITY	Interstate Highway
МО	155	155	CAPE GIRARDEAU	Interstate Highway
МО	155	155	JEFFERSON	Interstate Highway
МО	155	155	NEW MADRID	Interstate Highway

State	Road Name	Route Sign	County Name	Description
МО	I 55	155	PEMISCOT	Interstate Highway
МО	I 55	155	PERRY	Interstate Highway
МО	I 55	155	SCOTT	Interstate Highway
МО	I 55	155	ST. LOUIS	Interstate Highway
МО	I 55	155	ST. LOUIS CITY	Interstate Highway
МО	164	155	ST. LOUIS CITY	Interstate Highway
МО	155	155	STE. GENEVIEVE	Interstate Highway
МО	157	157	MISSISSIPPI	Interstate Highway
МО	157	157	SCOTT	Interstate Highway
МО	164	164	ST. CHARLES	Interstate Highway
МО	164	164	ST. LOUIS	Interstate Highway
МО	164	164	ST. LOUIS CITY	Interstate Highway
МО	170	170	BOONE	Interstate Highway
МО	170	170	CALLAWAY	Interstate Highway
МО	170	170	COOPER	Interstate Highway
МО	170	170	JACKSON	Interstate Highway
МО	170	170	LAFAYETTE	Interstate Highway
МО	170	170	MONTGOMERY	Interstate Highway
МО	170	170	SALINE	Interstate Highway
МО	170	170	ST. CHARLES	Interstate Highway
МО	170	170	ST. LOUIS	Interstate Highway
МО	170	170	ST. LOUIS CITY	Interstate Highway
МО	170	170	WARREN	Interstate Highway
МО	172	172	MARION	Interstate Highway
МО	JAMES RD		MARION	Arterial or Major Collector
MS	I 10	I 10	HANCOCK	Interstate Highway
MS	110	I 10	HARRISON	Interstate Highway
MS	110	I 10	JACKSON	Interstate Highway
MS	I 110	I 110	HARRISON	Interstate Highway
MS	120	120	HINDS	Interstate Highway
			1	

State	Road Name	Route Sign	County Name	Description
MS	120	120	LAUDERDALE	Interstate Highway
MS	120	120	RANKIN	Interstate Highway
MS	122	122	BENTON	Interstate Highway
MS	122	122	ITAWAMBA	Interstate Highway
MS	122	122	LEE	Interstate Highway
MS	122	122	MARSHALL	Interstate Highway
MS	122	122	PONTOTOC	Interstate Highway
MS	122	122	UNION	Interstate Highway
MS	1269	1269	DESOTO	Interstate Highway
MS	1269	1269	MARSHALL	Interstate Highway
MS	155	155	CARROLL	Interstate Highway
MS	155	155	СОРІАН	Interstate Highway
MS	155	155	DESOTO	Interstate Highway
MS	155	155	GRENADA	Interstate Highway
MS	155	155	HINDS	Interstate Highway
MS	155	155	HOLMES	Interstate Highway
MS	155	155	LINCOLN	Interstate Highway
MS	155	155	MADISON	Interstate Highway
MS	155	155	MONTGOMERY	Interstate Highway
MS	155	155	PANOLA	Interstate Highway
MS	155	155	PIKE	Interstate Highway
MS	155	155	RANKIN	Interstate Highway
MS	155	155	TATE	Interstate Highway
MS	155	155	YALOBUSHA	Interstate Highway
MS	155	155	YAZOO	Interstate Highway
MS	159	159	CLARKE	Interstate Highway
MS	159	159	FORREST	Interstate Highway
MS	159	159	JASPER	Interstate Highway
MS	159	159	JONES	Interstate Highway
MS	159	159	LAMAR	Interstate Highway

State	Road Name	Route Sign	County Name	Description
MS	159	159	LAUDERDALE	Interstate Highway
MS	159	159	PEARL RIVER	Interstate Highway
MS	165	165	HINDS	Interstate Highway
MS	169	169	DESOTO	Interstate Highway
MS	CANAL RD		HARRISON	Arterial or Major Collector
MS	FORTIFICATION ST		HINDS	Arterial or Major Collector
MT	190	190	MINERAL	Interstate Highway
NC	JOHN JAY BURNEY JR FWY	I 140	BRUNSWICK	Interstate Highway
NC	JOHN JAY BURNEY JR FWY	I 140	NEW HANOVER	Interstate Highway
NC	1240	1240	BUNCOMBE	Interstate Highway
NC	126	126	BUNCOMBE	Interstate Highway
NC	126	126	HENDERSON	Interstate Highway
NC	126	126	MADISON	Interstate Highway
NC	126	126	POLK	Interstate Highway
NC	1277	1277	MECKLENBURG	Interstate Highway
NC	1285	1285	FORSYTH	Interstate Highway
NC	1295	1295	CUMBERLAND	Interstate Highway
NC	140	140	ALAMANCE	Interstate Highway
NC	140	140	BUNCOMBE	Interstate Highway
NC	140	140	BURKE	Interstate Highway
NC	140	140	CATAWBA	Interstate Highway
NC	140	140	DAVIE	Interstate Highway
NC	140	140	DUPLIN	Interstate Highway
NC	140	140	DURHAM	Interstate Highway
NC	140	140	FORSYTH	Interstate Highway
NC	140	140	GUILFORD	Interstate Highway
NC	140	140	IREDELL	Interstate Highway
NC	140	140	JOHNSTON	Interstate Highway
NC	140	140	MCDOWELL	Interstate Highway
NC	140	140	NEW HANOVER	Interstate Highway

State	Road Name	Route Sign	County Name	Description
NC	140	140	ORANGE	Interstate Highway
NC	140	140	PENDER	Interstate Highway
NC	140	140	SAMPSON	Interstate Highway
NC	140	140	WAKE	Interstate Highway
NC	I 40 BUSINESS	I 40 B	FORSYTH	Other Controlled Access Highway
NC	1440	1440	WAKE	Interstate Highway
NC	CHARLOTTE BELTWAY	I 485	MECKLENBURG	Interstate Highway
NC	1540	1540	DURHAM	Interstate Highway
NC	1540	I 540	WAKE	Interstate Highway
NC	173	173	GUILFORD	Interstate Highway
NC	173	173	MONTGOMERY	Interstate Highway
NC	173	173	RANDOLPH	Interstate Highway
NC	173	173	RICHMOND	Interstate Highway
NC	173	173	ROCKINGHAM	Interstate Highway
NC	174	174	FORSYTH	Interstate Highway
NC	174	174	GUILFORD	Interstate Highway
NC	174	174	RANDOLPH	Interstate Highway
NC	174	174	ROBESON	Interstate Highway
NC	174	174	SURRY	Interstate Highway
NC	177	177	IREDELL	Interstate Highway
NC	177	177	MECKLENBURG	Interstate Highway
NC	177	177	SURRY	Interstate Highway
NC	177	177	YADKIN	Interstate Highway
NC	1785	I 785	GUILFORD	Interstate Highway
NC	1795	1795	WAYNE	Interstate Highway
NC	1795	I 795	WILSON	Interstate Highway
NC	1840	I 840	GUILFORD	Interstate Highway
NC	185	185	CABARRUS	Interstate Highway
NC	185	185	CLEVELAND	Interstate Highway
NC	185	185	DAVIDSON	Interstate Highway

State	Road Name	Route Sign	County Name	Description
NC	185	185	DURHAM	Interstate Highway
NC	185	185	GASTON	Interstate Highway
NC	185	185	GRANVILLE	Interstate Highway
NC	185	185	GUILFORD	Interstate Highway
NC	185	185	MECKLENBURG	Interstate Highway
NC	185	I 85	ORANGE	Interstate Highway
NC	185	185	RANDOLPH	Interstate Highway
NC	185	185	ROWAN	Interstate Highway
NC	185	185	VANCE	Interstate Highway
NC	185	185	WARREN	Interstate Highway
NC	187	187	WAKE	Interstate Highway
NC	195	195	CUMBERLAND	Interstate Highway
NC	195	195	HALIFAX	Interstate Highway
NC	195	195	HARNETT	Interstate Highway
NC	195	195	JOHNSTON	Interstate Highway
NC	195	195	NASH	Interstate Highway
NC	195	195	NORTHAMPTON	Interstate Highway
NC	195	195	ROBESON	Interstate Highway
NC	195	195	WILSON	Interstate Highway
NC	WEST MARKET ST	NC 1008	GUILFORD	Arterial or Major Collector
NC	GALLIMORE DAIRY RD	NC 1556	GUILFORD	Arterial or Major Collector
NC	BRAGG BLVD	NC 24	CUMBERLAND	Arterial or Major Collector
NC	NC 24	NC 24	CUMBERLAND	Other Controlled Access Highway
NC	NC 68	NC 68	GUILFORD	Arterial or Major Collector
NC	BRAGG BLVD	SR 24	CUMBERLAND	Arterial or Major Collector
NC	US1	US 1	WAKE	Other Controlled Access Highway
NC	US 17	US 17	BRUNSWICK	Arterial or Major Collector
NC	US 17	US 17	NEW HANOVER	Interstate Highway
NC	US 19	US 19	BUNCOMBE	Other Controlled Access Highway

State	Road Name	Route Sign	County Name	Description
NC	FREEMAN MILL RD	US 220	GUILFORD	Other Controlled Access Highway
NC	US 220	US 220	GUILFORD	Other Controlled Access Highway
NC	US 29	US 29	GUILFORD	Other Controlled Access Highway
NC	O HENRY BLVD	US 29	GUILFORD	Other Controlled Access Highway
NC	MLK JR DR	US 311	FORSYTH	Arterial or Major Collector
NC	US 421	US 421	NEW HANOVER	Arterial or Major Collector
NC	CAROLINA BEACH RD	US 421	NEW HANOVER	Arterial or Major Collector
NC	US 52	US 52	FORSYTH	Other Controlled Access Highway
NC	US 70	US 70	JOHNSTON	Arterial or Major Collector
NC	US 70 BYPASS	US 70 P	JOHNSTON	Arterial or Major Collector
NC	INDEPENDENCE BLVD	US 74	MECKLENBURG	Arterial or Major Collector
NC	US 74	US 74	ROBESON	Interstate Highway
NC	US 74 ALTERNATE	US 74 A	BUNCOMBE	Arterial or Major Collector
NC	US 76	US 76	BRUNSWICK	Other Controlled Access Highway
NC	US 76	US 76	NEW HANOVER	Other Controlled Access Highway
NC	RANDOLPH ST		CUMBERLAND	Arterial or Major Collector
NC	N BREVARD ST		MECKLENBURG	Arterial or Major Collector
NC	FRONT ST		NEW HANOVER	Arterial or Major Collector
NE	176	I 76	DEUEL	Interstate Highway
NE	180	180	BUFFALO	Interstate Highway
NE	180	180	CASS	Interstate Highway
NE	180	180	CHEYENNE	Interstate Highway
NE	180	180	DAWSON	Interstate Highway
NE	180	180	DEUEL	Interstate Highway
NE	180	180	DOUGLAS	Interstate Highway
NE	180	180	HALL	Interstate Highway

State	Road Name	Route Sign	County Name	Description
NE	180	180	HAMILTON	Interstate Highway
NE	180	180	KEITH	Interstate Highway
NE	180	180	KIMBALL	Interstate Highway
NE	180	180	LANCASTER	Interstate Highway
NE	180	180	LINCOLN	Interstate Highway
NE	180	180	SARPY	Interstate Highway
NE	180	180	SEWARD	Interstate Highway
NE	180	180	YORK	Interstate Highway
NH	1293	1293	HILLSBOROUGH	Interstate Highway
NH	F E EVERETT TPKE	1293	HILLSBOROUGH	Interstate Highway
NH	F E EVERETT TPKE	1293	MERRIMACK	Interstate Highway
NH	1393	1393	MERRIMACK	Interstate Highway
NH	189	189	GRAFTON	Interstate Highway
NH	189	189	MERRIMACK	Interstate Highway
NH	189	189	SULLIVAN	Interstate Highway
NH	193	193	BELKNAP	Interstate Highway
NH	193	193	GRAFTON	Interstate Highway
NH	193	193	HILLSBOROUGH	Interstate Highway
NH	F E EVERETT TPKE	193	MERRIMACK	Interstate Highway
NH	193	193	MERRIMACK	Interstate Highway
NH	193	193	ROCKINGHAM	Interstate Highway
NH	BLUE STAR TPKE	195	ROCKINGHAM	Interstate Highway
NJ	I 195	I 195	MERCER	Interstate Highway
NJ	I 195	I 195	MONMOUTH	Interstate Highway
NJ	I 195	I 195	OCEAN	Interstate Highway
NJ	1278	1278	UNION	Interstate Highway
NJ	1280	1280	ESSEX	Interstate Highway
NJ	1280	1280	HUDSON	Interstate Highway
NJ	1280	1280	MORRIS	Interstate Highway
NJ	1287	1287	BERGEN	Interstate Highway

State	Road Name	Route Sign	County Name	Description
NJ	1287	1287	MIDDLESEX	Interstate Highway
NJ	1287	1287	MORRIS	Interstate Highway
NJ	1287	1287	PASSAIC	Interstate Highway
NJ	1287	1287	SOMERSET	Interstate Highway
NJ	1295	1295	BURLINGTON	Interstate Highway
NJ	1295	1295	CAMDEN	Interstate Highway
NJ	1295	1295	GLOUCESTER	Interstate Highway
NJ	1295	1295	MERCER	Interstate Highway
NJ	1295	1295	SALEM	Interstate Highway
NJ	1676	1676	CAMDEN	Interstate Highway
	I 676 - BEN FRANKLIN BRG TOLL			
NJ	PLAZA	1676	CAMDEN	Interstate Highway
NJ	NORTH-SOUTH FWY	176	CAMDEN	Interstate Highway
NJ	176	176	CAMDEN	Interstate Highway
NJ	178	178	ESSEX	Interstate Highway
NJ	NEWARK BAY BRIDGE	178	ESSEX	Interstate Highway
NJ	I 78 - NEWARK EB TOLL PLAZA	178	ESSEX	Interstate Highway
NJ	NEWARK BAY BRIDGE	178	HUDSON	Interstate Highway
NJ	178	178	HUDSON	Interstate Highway
NJ	HOLLAND TUNNEL	178	HUDSON	Interstate Highway
NJ	178	178	HUNTERDON	Interstate Highway
NJ	178	178	SOMERSET	Interstate Highway
NJ	178	178	UNION	Interstate Highway
NJ	178	178	WARREN	Interstate Highway
NJ	180	180	BERGEN	Interstate Highway
NJ	180	180	ESSEX	Interstate Highway
NJ	180	180	MORRIS	Interstate Highway
NJ	I 80 - LOCAL LANES	180	MORRIS	Interstate Highway
NJ	I 80 - EXPRESS LANES	180	MORRIS	Interstate Highway
NJ	180	180	PASSAIC	Interstate Highway
NJ	180	180	SUSSEX	Interstate Highway

State	Road Name	Route Sign	County Name	Description
NJ	180	180	WARREN	Interstate Highway
NJ	I 95 EXT - LOCAL LANES	195	BERGEN	Interstate Highway
NJ	NEW JERSEY TPKE - EASTERN SPUR	195	BERGEN	Interstate Highway
NJ	I 95 NB APPROACH to I 80	195	BERGEN	Interstate Highway
NJ	NEW JERSEY TPKE - WESTERN SPUR	195	BERGEN	Interstate Highway
NJ	NEW JERSEY TPKE - I 95 EXT	195	BERGEN	Interstate Highway
NJ	I 95 EXT - EXPRESS LANES	195	BERGEN	Interstate Highway
NJ	GEORGE WASHINGTON BRG - LOWER DECK APPROACH	195	BERGEN	Interstate Highway
NJ	GEORGE WASHINGTON BRG - LOWER DECK	195	BERGEN	Interstate Highway
NJ	GEORGE WASHINGTON BRG - UPPER DECK	195	BERGEN	Interstate Highway
NJ	GEORGE WASHINGTON BRG - UPPER DECK APPROACH	195	BERGEN	Interstate Highway
NJ	NEW JERSEY TPKE	195	BURLINGTON	Interstate Highway
NJ	195	195	BURLINGTON	Interstate Highway
NJ	NEW JERSEY TPKE	195	ESSEX	Interstate Highway
NJ	NEW JERSEY TPKE - EASTERN SPUR	195	ESSEX	Interstate Highway
NJ	NEW JERSEY TPKE - WESTERN SPUR	195	ESSEX	Interstate Highway
NJ	NEW JERSEY TPKE - EASTERN SPUR	195	HUDSON	Interstate Highway
NJ	NEW JERSEY TPKE - WESTERN SPUR	195	HUDSON	Interstate Highway
NJ	NEW JERSEY TPKE	195	MERCER	Interstate Highway
NJ	NEW JERSEY TPKE	195	MIDDLESEX	Interstate Highway
NJ	NEW JERSEY TPKE	195	UNION	Interstate Highway
NJ	NJ 29	NJ 29	MERCER	Other Controlled Access Highway
NJ	US 1 - LOCAL LANES	US 1	ESSEX	Other Controlled Access Highway
NJ	US 1	US 1	MERCER	Other Controlled Access Highway
NJ	176 CONNECTOR		CAMDEN	Other Controlled Access Highway
NM	I 10	I 10	DOÑA ANA	Interstate Highway

State	Road Name	Route Sign	County Name	Description
NM	I 10	I 10	GRANT	Interstate Highway
NM	I 10	I 10	HIDALGO	Interstate Highway
NM	I 10	I 10	LUNA	Interstate Highway
NM	125	125	DOÑA ANA	Interstate Highway
NM	125	125	SIERRA	Interstate Highway
NV	l 11	l 11	CLARK	Interstate Highway
NV	l 15	I 15	CLARK	Interstate Highway
NV	1215	1215	CLARK	Interstate Highway
NV	1515	I 515	CLARK	Interstate Highway
NV	1580	1580	CARSON CITY	Interstate Highway
NV	1580	1580	WASHOE	Interstate Highway
NV	180	180	CHURCHILL	Interstate Highway
NV	180	180	ELKO	Interstate Highway
NV	180	180	EUREKA	Interstate Highway
NV	180	180	HUMBOLDT	Interstate Highway
NV	180	180	LANDER	Interstate Highway
NV	180	180	LYON	Interstate Highway
NV	180	180	PERSHING	Interstate Highway
NV	180	180	STOREY	Interstate Highway
NV	180	180	WASHOE	Interstate Highway
NV	US 93	US 93	CLARK	Interstate Highway
NV	US 95	US 95	CLARK	Other Controlled Access Highway
NY	NIAGARA THWY	I 190	ERIE	Interstate Highway
NY	NIAGARA EXPY	I 190	NIAGARA	Interstate Highway
NY	1278	1278	BRONX	Interstate Highway
NY	RFK TRIBOROUGH BRG	1278	BRONX	Interstate Highway
NY	GOWANUS EXPY	1278	KINGS	Interstate Highway
NY	BROOKLYN-QUEENS EXPY	1278	KINGS	Interstate Highway
NY	VERRAZANO-NARROWS BRG - UPPER DECK APPROACH LANE	1278	KINGS	Interstate Highway

State	Road Name	Route Sign	County Name	Description
NY	VERRAZANO-NARROWS BRG - UPPER DECK	1278	KINGS	Interstate Highway
NY	RFK TRIBOROUGH BRG	1278	NEW YORK	Interstate Highway
NY	RFK TRIBOROUGH BRG	1278	QUEENS	Interstate Highway
NY	BROOKLYN-QUEENS EXPY	1278	QUEENS	Interstate Highway
NY	GRAND CENTRAL PKWY	1278	QUEENS	Interstate Highway
NY	1278	1278	RICHMOND	Interstate Highway
NY	VERRAZANO-NARROWS BRG - UPPER DECK APPROACH LANE	1278	RICHMOND	Interstate Highway
NY	VERRAZANO-NARROWS BRG - LOWER DECK APPROACH LANE	1278	RICHMOND	Interstate Highway
NY	VERRAZANO-NARROWS BRG - UPPER DECK	1278	RICHMOND	Interstate Highway
NY	1287	1287	ROCKLAND	Interstate Highway
NY	CROSS-WESTCHESTER EXPY	1287	WESTCHESTER	Interstate Highway
NY	1290	1290	ERIE	Interstate Highway
NY	CLEARVIEW EXPY	1295	BRONX	Interstate Highway
NY	THROGS NECK BRG	1295	BRONX	Interstate Highway
NY	CLEARVIEW EXPY	1295	QUEENS	Interstate Highway
NY	THROGS NECK BRG	1295	QUEENS	Interstate Highway
NY	GENESEE EXPY	1390	LIVINGSTON	Interstate Highway
NY	GENESEE EXPY	1390	MONROE	Interstate Highway
NY	ROCHESTER OUTER LP	1390	MONROE	Interstate Highway
NY	GENESEE EXPY	1390	STEUBEN	Interstate Highway
NY	BROOKLYN-BATTERY TUNNEL	1478	KINGS	Interstate Highway
NY	BROOKLYN-BATTERY TUNNEL	1478	NEW YORK	Interstate Highway
NY	1481	I 481	ONONDAGA	Interstate Highway
NY	1490	1490	GENESEE	Interstate Highway
NY	1490	1490	MONROE	Interstate Highway
NY	1490	1490	ONTARIO	Interstate Highway
NY	LONG ISLAND EXPY	I 495	NASSAU	Interstate Highway
NY	QUEENS-MIDTOWN TUNNEL	1495	NEW YORK	Interstate Highway

State	Road Name	Route Sign	County Name	Description
NY	HORACE HARDING EXPY	1495	QUEENS	Interstate Highway
NY	QUEENS-MIDTOWN EXPY	1495	QUEENS	Interstate Highway
NY	QUEENS-MIDTOWN TUNNEL	I 495	QUEENS	Interstate Highway
NY	LONG ISLAND EXPY	I 495	SUFFOLK	Interstate Highway
NY	1590	1590	MONROE	Interstate Highway
NY	BRONX-WHITESTONE BRG	1678	BRONX	Interstate Highway
NY	1678	1678	BRONX	Interstate Highway
NY	1678	1678	QUEENS	Interstate Highway
NY	BRONX-WHITESTONE BRG	1678	QUEENS	Interstate Highway
NY	1684	1684	PUTNAM	Interstate Highway
NY	1684	1684	WESTCHESTER	Interstate Highway
NY	1690	1690	ONONDAGA	Interstate Highway
NY	THROGS NECK EXPY	I 695	BRONX	Interstate Highway
NY	HOLLAND TUNNEL	178	NEW YORK	Interstate Highway
NY	1781	I 781	JEFFERSON	Interstate Highway
NY	1787	1787	ALBANY	Interstate Highway
NY	1787	1787	RENSSELAER	Other Controlled Access Highway
NY	1790	1790	ONEIDA	Interstate Highway
NY	I 81	181	BROOME	Interstate Highway
NY	181	181	CORTLAND	Interstate Highway
NY	181	181	JEFFERSON	Interstate Highway
NY	181	181	ONONDAGA	Interstate Highway
NY	181	181	OSWEGO	Interstate Highway
NY	184	184	DUTCHESS	Interstate Highway
NY	184	184	ORANGE	Interstate Highway
NY	184	184	PUTNAM	Interstate Highway
NY	SOUTHERN TIER EXPY	186	ALLEGANY	Interstate Highway
NY	QUICKWAY	186	BROOME	Interstate Highway
NY	SOUTHERN TIER EXPY	186	CATTARAUGUS	Interstate Highway
NY	SOUTHERN TIER EXPY	186	CHAUTAUQUA	Interstate Highway

State	Road Name	Route Sign	County Name	Description
NY	SOUTHERN TIER EXPY	186	CHEMUNG	Other Controlled Access Highway
NY	SOUTHERN TIER EXPY	186	STEUBEN	Interstate Highway
NY	SOUTHERN TIER EXPY	186	TIOGA	Other Controlled Access Highway
NY	NEW YORK STATE THWY	187	ALBANY	Interstate Highway
NY	ADIRONDACK NORTHWAY	187	ALBANY	Interstate Highway
NY	187/190	187	ALBANY	Interstate Highway
NY	187	187	ALBANY	Interstate Highway
NY	187	187	BRONX	Interstate Highway
NY	MAJOR DEEGAN EXPY	187	BRONX	Interstate Highway
NY	ADIRONDACK NORTHWAY	187	ESSEX	Interstate Highway
NY	NEW YORK STATE THWY	187	GREENE	Interstate Highway
NY	NEW YORK STATE THWY	187	ORANGE	Interstate Highway
NY	NEW YORK STATE THWY	187	ROCKLAND	Interstate Highway
NY	TAPPAN ZEE BRG	187	ROCKLAND	Interstate Highway
NY	ADIRONDACK NORTHWAY	187	SARATOGA	Interstate Highway
NY	NEW YORK STATE THWY	187	ULSTER	Interstate Highway
NY	ADIRONDACK NORTHWAY	187	WARREN	Interstate Highway
NY	NEW YORK STATE THWY	187	WESTCHESTER	Interstate Highway
NY	TAPPAN ZEE BRG	187	WESTCHESTER	Interstate Highway
NY	188	188	BROOME	Interstate Highway
NY	188	188	CHENANGO	Interstate Highway
NY	188	188	DELAWARE	Interstate Highway
NY	188	188	OTSEGO	Interstate Highway
NY	188	188	SCHENECTADY	Interstate Highway
NY	188	188	SCHOHARIE	Interstate Highway
NY	1890	1890	ALBANY	Interstate Highway
NY	1890	1890	SCHENECTADY	Interstate Highway
NY	NEW YORK STATE THWY	190	ALBANY	Interstate Highway
NY	190	190	ALBANY	Interstate Highway

State	Road Name	Route Sign	County Name	Description
NY	NEW YORK STATE THWY	190	CAYUGA	Interstate Highway
NY	NEW YORK STATE THWY	190	CHAUTAUQUA	Interstate Highway
NY	BERKSHIRE CONNECTOR	190	COLUMBIA	Interstate Highway
NY	NEW YORK STATE THWY	190	ERIE	Interstate Highway
NY	NEW YORK STATE THWY	190	GENESEE	Interstate Highway
NY	NEW YORK STATE THWY	190	HERKIMER	Interstate Highway
NY	NEW YORK STATE THWY	190	MADISON	Interstate Highway
NY	NEW YORK STATE THWY	190	MONROE	Interstate Highway
NY	NEW YORK STATE THWY	190	MONTGOMERY	Interstate Highway
NY	NEW YORK STATE THWY	190	ONEIDA	Interstate Highway
NY	NEW YORK STATE THWY	190	ONONDAGA	Interstate Highway
NY	NEW YORK STATE THWY	190	ONTARIO	Interstate Highway
NY	190	190	RENSSELAER	Interstate Highway
NY	BERKSHIRE CONNECTOR	190	RENSSELAER	Interstate Highway
NY	NEW YORK STATE THWY	190	SCHENECTADY	Interstate Highway
NY	NEW YORK STATE THWY	190	SENECA	Interstate Highway
NY	NEW ENGLAND THWY	195	BRONX	Interstate Highway
NY	BRUCKNER EXPY	195	BRONX	Interstate Highway
NY	CROSS BRONX EXPY	195	BRONX	Interstate Highway
NY	ALEXANDER HAMILTON BRG	195	BRONX	Interstate Highway
NY	ALEXANDER HAMILTON BRG	195	NEW YORK	Interstate Highway
NY	195	195	NEW YORK	Interstate Highway
NY	GEORGE WASHINGTON BRIDGE - LOWER	195	NEW YORK	Interstate Highway
NY	GEORGE WASHINGTON BRIDGE - UPPER	195	NEW YORK	Interstate Highway
NY	NEW ENGLAND THWY	195	WESTCHESTER	Interstate Highway
NY	199	199	STEUBEN	Interstate Highway
NY	1990	1990	ERIE	Interstate Highway
NY	W VESTAL PKWY	NY 434	TIOGA	Arterial or Major Collector
NY	SHERIDAN EXPY	NY 895	BRONX	Other Controlled Access Highway

State	Road Name	Route Sign	County Name	Description
NY	SR 434	SR 434	TIOGA	Arterial or Major Collector
NY	EAST AVE	SR 96	MONROE	Arterial or Major Collector
NY	BRUCKNER EXPY		BRONX	Arterial or Major Collector
NY	I 81/I 86 ACCESS RD		BROOME	Arterial or Major Collector
NY	SHERIDAN DR		ERIE	Arterial or Major Collector
NY	IRAQI FREEDOM DR		JEFFERSON	Facility Access/Circulator Road
NY	39TH ST		KINGS	Arterial or Major Collector
ОН	1270	1270	FRANKLIN	Interstate Highway
ОН	1271	I 271	CUYAHOGA	Interstate Highway
ОН	1271 - LOCAL LANES	1271	CUYAHOGA	Interstate Highway
ОН	I 271 - LOCAL LANES	I 271	LAKE	Interstate Highway
ОН	1271	I 271	MEDINA	Interstate Highway
ОН	I 271	I 271	SUMMIT	Interstate Highway
ОН	1275	1275	CLERMONT	Interstate Highway
ОН	1275	1275	HAMILTON	Interstate Highway
ОН	1277	1277	SUMMIT	Interstate Highway
ОН	1280	1280	LUCAS	Interstate Highway
ОН	1280	1280	WOOD	Interstate Highway
ОН	1470	1470	BELMONT	Interstate Highway
ОН	I 471	I 471	HAMILTON	Interstate Highway
ОН	1475	I 475	LUCAS	Interstate Highway
ОН	1475	I 475	WOOD	Interstate Highway
ОН	1480	I 480	CUYAHOGA	Interstate Highway
ОН	1480	I 480	LORAIN	Interstate Highway
ОН	1480	I 480	PORTAGE	Interstate Highway
ОН	1480	I 480	SUMMIT	Interstate Highway
ОН	I 480N	I 480N	CUYAHOGA	Interstate Highway
ОН	1490	1 490	CUYAHOGA	Interstate Highway
ОН	1670	1670	FRANKLIN	Interstate Highway
ОН	1675	1675	CLARK	Interstate Highway

State	Road Name	Route Sign	County Name	Description
ОН	1675	1675	GREENE	Interstate Highway
ОН	1675	1675	MONTGOMERY	Interstate Highway
ОН	1680	1680	MAHONING	Interstate Highway
ОН	170	170	BELMONT	Interstate Highway
ОН	170	170	CLARK	Interstate Highway
ОН	170	170	FAIRFIELD	Interstate Highway
ОН	170	170	FRANKLIN	Interstate Highway
ОН	170	170	GUERNSEY	Interstate Highway
ОН	170	170	LICKING	Interstate Highway
ОН	170	170	MADISON	Interstate Highway
ОН	170	170	MONTGOMERY	Interstate Highway
ОН	170	170	MUSKINGUM	Interstate Highway
ОН	170	170	PREBLE	Interstate Highway
ОН	171	I 71	ASHLAND	Interstate Highway
ОН	171	I 71	CLINTON	Interstate Highway
ОН	171	171	CUYAHOGA	Interstate Highway
ОН	171	I 71	DELAWARE	Interstate Highway
ОН	171	I 71	FAYETTE	Interstate Highway
ОН	171	171	FRANKLIN	Interstate Highway
ОН	171	I 71	GREENE	Interstate Highway
ОН	171	171	HAMILTON	Interstate Highway
ОН	171	171	MADISON	Interstate Highway
ОН	171	171	MEDINA	Interstate Highway
ОН	171	I 71	MORROW	Interstate Highway
ОН	171	171	PICKAWAY	Interstate Highway
ОН	171	171	RICHLAND	Interstate Highway
ОН	171	171	WARREN	Interstate Highway
ОН	171	171	WAYNE	Interstate Highway
ОН	174	174	HAMILTON	Interstate Highway
ОН	175	175	ALLEN	Interstate Highway

State	Road Name	Route Sign	County Name	Description
ОН	175	175	AUGLAIZE	Interstate Highway
ОН	175	175	BUTLER	Interstate Highway
ОН	175	175	HAMILTON	Interstate Highway
ОН	175	175	HANCOCK	Interstate Highway
ОН	175	175	LUCAS	Interstate Highway
ОН	175	175	MIAMI	Interstate Highway
ОН	175	175	MONTGOMERY	Interstate Highway
ОН	175	175	SHELBY	Interstate Highway
ОН	175	175	WARREN	Interstate Highway
ОН	175	175	WOOD	Interstate Highway
ОН	176	176	MAHONING	Interstate Highway
ОН	176	176	MEDINA	Interstate Highway
ОН	176	176	PORTAGE	Interstate Highway
ОН	176	176	SUMMIT	Interstate Highway
ОН	177	177	CUYAHOGA	Interstate Highway
ОН	177	177	GUERNSEY	Interstate Highway
ОН	177	177	NOBLE	Interstate Highway
ОН	177	177	STARK	Interstate Highway
ОН	177	177	SUMMIT	Interstate Highway
ОН	177	177	TUSCARAWAS	Interstate Highway
ОН	177	177	WASHINGTON	Interstate Highway
ОН	180	180	CUYAHOGA	Interstate Highway
ОН	180	180	ERIE	Interstate Highway
ОН	180	180	FULTON	Interstate Highway
ОН	180	180	LORAIN	Interstate Highway
ОН	180	180	LUCAS	Interstate Highway
ОН	180	180	MAHONING	Interstate Highway
ОН	180	180	OTTAWA	Interstate Highway
ОН	180	180	PORTAGE	Interstate Highway
ОН	180	180	SANDUSKY	Interstate Highway

State	Road Name	Route Sign	County Name	Description
ОН	180	180	SUMMIT	Interstate Highway
ОН	180	180	TRUMBULL	Interstate Highway
ОН	180	180	WILLIAMS	Interstate Highway
ОН	180	180	WOOD	Interstate Highway
ОН	190	190	ASHTABULA	Interstate Highway
ОН	190	190	CUYAHOGA	Interstate Highway
ОН	190	190	LAKE	Interstate Highway
ОН	190	190	LORAIN	Interstate Highway
ОН	ORANGE AVE	US 422	CUYAHOGA	Arterial or Major Collector
ОН	W 3RD ST		CUYAHOGA	Arterial or Major Collector
OK	135	135	CARTER	Interstate Highway
OK	135	135	LOVE	Interstate Highway
OK	135	135	MURRAY	Interstate Highway
OR	I 105	I 105	LANE	Interstate Highway
OR	1205	1205	CLACKAMAS	Interstate Highway
OR	1205	1205	MULTNOMAH	Interstate Highway
OR	1205	1205	WASHINGTON	Interstate Highway
OR	1405	1 405	MULTNOMAH	Interstate Highway
OR	15	15	CLACKAMAS	Interstate Highway
OR	15	15	DOUGLAS	Interstate Highway
OR	15	15	JACKSON	Interstate Highway
OR	15	15	JOSEPHINE	Interstate Highway
OR	15	15	LANE	Interstate Highway
OR	15	15	LINN	Interstate Highway
OR	15	15	MARION	Interstate Highway
OR	15	15	MULTNOMAH	Interstate Highway
OR	15	15	WASHINGTON	Interstate Highway
OR	184	184	GILLIAM	Interstate Highway
OR	184	184	HOOD RIVER	Interstate Highway
OR	184	184	MULTNOMAH	Interstate Highway

State	Road Name	Route Sign	County Name	Description
OR	184	184	SHERMAN	Interstate Highway
OR	184	184	WASCO	Interstate Highway
OR	US 30	US 30	MULTNOMAH	Other Controlled Access Highway
OR	BELMONT ST		MULTNOMAH	Arterial or Major Collector
PA	I 176	I 176	BERKS	Interstate Highway
PA	I 180	I 180	LYCOMING	Interstate Highway
PA	I 180	I 180	NORTHUMBERLAND	Interstate Highway
PA	1276	1276	BUCKS	Interstate Highway
PA	1276	1276	MONTGOMERY	Interstate Highway
PA	1279	1279	ALLEGHENY	Interstate Highway
PA	1283	1283	DAUPHIN	Interstate Highway
PA	1376	1376	ALLEGHENY	Interstate Highway
PA	1376	1376	BEAVER	Interstate Highway
PA	1376	1376	LAWRENCE	Interstate Highway
PA	1376	1376	MERCER	Interstate Highway
PA	1380	1380	LACKAWANNA	Interstate Highway
PA	1380	1380	MONROE	Interstate Highway
PA	1380	1380	WAYNE	Interstate Highway
PA	1476	1476	BUCKS	Interstate Highway
PA	1476	1476	CARBON	Interstate Highway
PA	1476	1476	DELAWARE	Interstate Highway
PA	1476	1476	LACKAWANNA	Interstate Highway
PA	1476	1476	LEHIGH	Interstate Highway
PA	1476	1476	LUZERNE	Interstate Highway
PA	1476	1476	MONTGOMERY	Interstate Highway
PA	1579	1579	ALLEGHENY	Interstate Highway
PA	1676	1676	PHILADELPHIA	Interstate Highway
PA	170	170	BEDFORD	Interstate Highway
PA	170	170	FULTON	Interstate Highway
PA	170	170	WASHINGTON	Interstate Highway

State	Road Name	Route Sign	County Name	Description
PA	170	170	WESTMORELAND	Interstate Highway
PA	PENNSYLVANIA TPKE	176	ALLEGHENY	Interstate Highway
PA	PENNSYLVANIA TPKE	176	BEAVER	Interstate Highway
PA	PENNSYLVANIA TPKE	176	BEDFORD	Interstate Highway
PA	PENNSYLVANIA TPKE	176	BERKS	Interstate Highway
PA	PENNSYLVANIA TPKE	176	BUTLER	Interstate Highway
PA	PENNSYLVANIA TPKE	176	CHESTER	Interstate Highway
PA	PENNSYLVANIA TPKE	176	CUMBERLAND	Interstate Highway
PA	PENNSYLVANIA TPKE	176	DAUPHIN	Interstate Highway
PA	PENNSYLVANIA TPKE	176	FRANKLIN	Interstate Highway
PA	PENNSYLVANIA TPKE	176	FULTON	Interstate Highway
PA	PENNSYLVANIA TPKE	176	HUNTINGDON	Interstate Highway
PA	PENNSYLVANIA TPKE	176	LANCASTER	Interstate Highway
PA	PENNSYLVANIA TPKE	176	LAWRENCE	Interstate Highway
PA	PENNSYLVANIA TPKE	176	LEBANON	Interstate Highway
PA	SCHUYKILL EXPY	176	MONTGOMERY	Interstate Highway
PA	SCHUYKILL EXPY	176	PHILADELPHIA	Interstate Highway
PA	WALT WHITMAN BRG	176	PHILADELPHIA	Interstate Highway
PA	PENNSYLVANIA TPKE	176	SOMERSET	Interstate Highway
PA	PENNSYLVANIA TPKE	176	WESTMORELAND	Interstate Highway
PA	PENNSYLVANIA TPKE	176	YORK	Interstate Highway
PA	178	178	BERKS	Interstate Highway
PA	178	178	LEBANON	Interstate Highway
PA	178	178	LEHIGH	Interstate Highway
PA	178	178	NORTHAMPTON	Interstate Highway
PA	179	179	ALLEGHENY	Interstate Highway
PA	179	179	BUTLER	Interstate Highway
PA	179	179	CRAWFORD	Interstate Highway
PA	179	179	ERIE	Interstate Highway
PA	179	179	GREENE	Interstate Highway

State	Road Name	Route Sign	County Name	Description
PA	179	179	LAWRENCE	Interstate Highway
PA	179	179	MERCER	Interstate Highway
PA	179	179	WASHINGTON	Interstate Highway
PA	180	180	BUTLER	Interstate Highway
PA	180	180	CARBON	Interstate Highway
PA	180	180	CENTRE	Interstate Highway
PA	180	180	CLARION	Interstate Highway
PA	180	180	CLEARFIELD	Interstate Highway
PA	180	180	CLINTON	Interstate Highway
PA	180	180	COLUMBIA	Interstate Highway
PA	180	180	JEFFERSON	Interstate Highway
PA	180	180	LUZERNE	Interstate Highway
PA	180	180	MERCER	Interstate Highway
PA	180	180	MONROE	Interstate Highway
PA	180	180	MONTOUR	Interstate Highway
PA	180	180	NORTHUMBERLAND	Interstate Highway
PA	180	180	UNION	Interstate Highway
PA	180	180	VENANGO	Interstate Highway
PA	I 81	I 81	CUMBERLAND	Interstate Highway
PA	I 81	I 81	DAUPHIN	Interstate Highway
PA	I 81	I 81	FRANKLIN	Interstate Highway
PA	I 81	181	LACKAWANNA	Interstate Highway
PA	I 81	181	LEBANON	Interstate Highway
PA	I 81	I 81	LUZERNE	Interstate Highway
PA	I 81	181	SCHUYLKILL	Interstate Highway
PA	I 81	I 81	SUSQUEHANNA	Interstate Highway
PA	183	183	CUMBERLAND	Interstate Highway
PA	183	183	DAUPHIN	Interstate Highway
PA	183	183	YORK	Interstate Highway
PA	184	184	LACKAWANNA	Interstate Highway

State	Road Name	Route Sign	County Name	Description
PA	184	184	PIKE	Interstate Highway
PA	184	184	WAYNE	Interstate Highway
PA	186	186	ERIE	Interstate Highway
PA	190	190	ERIE	Interstate Highway
PA	195	195	BUCKS	Interstate Highway
PA	195	195	DELAWARE	Interstate Highway
PA	195	195	PHILADELPHIA	Interstate Highway
PA	199	199	BEDFORD	Interstate Highway
PA	199	199	BLAIR	Interstate Highway
PA	199	199	CENTRE	Interstate Highway
PA	PA 423	PA 423	MONROE	Arterial or Major Collector
PA	CLAIRTON BLVD	PA 51	ALLEGHENY	Arterial or Major Collector
PA	MARKET ST	SR 114	CUMBERLAND	Arterial or Major Collector
PA	US 1	US 1	BUCKS	Other Controlled Access Highway
PA	US 15	US 15	LYCOMING	Arterial or Major Collector
PA	US 22	US 22	DAUPHIN	Other Controlled Access Highway
PA	US 30	US 30	YORK	Other Controlled Access Highway
PA	US 322	US 322	DAUPHIN	Other Controlled Access Highway
PA	US 422 BYPASS	US 422 P	BERKS	Other Controlled Access Highway
PA	MONROEVILLE RD		ALLEGHENY	Arterial or Major Collector
PA	BATH ST		PHILADELPHIA	Arterial or Major Collector
PA	VARE ST		PHILADELPHIA	Frontage/Service Road
PA	I 95 NB COLLECTOR/DISTRIBUTOR LANE		PHILADELPHIA	Collector/Distributor Lane
RI	I 195	I 195	PROVIDENCE	Interstate Highway
RI	1295	1295	KENT	Interstate Highway
RI	1295	1295	PROVIDENCE	Interstate Highway
RI	195	195	KENT	Interstate Highway

State	Road Name	Route Sign	County Name	Description
RI	195	195	PROVIDENCE	Interstate Highway
RI	195	195	WASHINGTON	Interstate Highway
RI	RI 4	RI 4	KENT	Other Controlled Access Highway
RI	RI 403	RI 403	WASHINGTON	Other Controlled Access Highway
RI	TF GREEN AIRPORT CONNECTOR RD		KENT	Facility Access/Circulator Road
SC	I 126	I 126	RICHLAND	Interstate Highway
SC	SOUTHERN CONNECTOR	I 185	GREENVILLE	Interstate Highway
SC	I 185	I 185	GREENVILLE	Interstate Highway
SC	120	120	AIKEN	Interstate Highway
SC	120	120	DARLINGTON	Interstate Highway
SC	120	120	FLORENCE	Interstate Highway
SC	120	120	KERSHAW	Interstate Highway
SC	120	120	LEE	Interstate Highway
SC	120	120	LEXINGTON	Interstate Highway
SC	120	120	RICHLAND	Interstate Highway
SC	126	126	BERKELEY	Interstate Highway
SC	126	126	CALHOUN	Interstate Highway
SC	126	126	CHARLESTON	Interstate Highway
SC	126	126	DORCHESTER	Interstate Highway
SC	126	126	LAURENS	Interstate Highway
SC	126	126	LEXINGTON	Interstate Highway
SC	126	126	NEWBERRY	Interstate Highway
SC	126	126	ORANGEBURG	Interstate Highway
SC	126	126	RICHLAND	Interstate Highway
SC	126	126	SPARTANBURG	Interstate Highway
SC	1385	1385	GREENVILLE	Interstate Highway
SC	1385	1385	LAURENS	Interstate Highway
SC	1520	1520	AIKEN	Interstate Highway
SC	1526	1526	BERKELEY	Interstate Highway

State	Road Name	Route Sign	County Name	Description
SC	1526	1526	CHARLESTON	Interstate Highway
SC	1585	I 585	SPARTANBURG	Interstate Highway
SC	177	177	CHESTER	Interstate Highway
SC	177	177	FAIRFIELD	Interstate Highway
SC	177	177	LEXINGTON	Interstate Highway
SC	177	177	RICHLAND	Interstate Highway
SC	177	177	YORK	Interstate Highway
SC	185	185	ANDERSON	Interstate Highway
SC	185	185	CHEROKEE	Interstate Highway
SC	185	185	GREENVILLE	Interstate Highway
SC	185	185	OCONEE	Interstate Highway
SC	185	185	SPARTANBURG	Interstate Highway
SC	195	195	CLARENDON	Interstate Highway
SC	195	195	COLLETON	Interstate Highway
SC	195	195	DARLINGTON	Interstate Highway
SC	195	195	DILLON	Interstate Highway
SC	195	195	DORCHESTER	Interstate Highway
SC	195	195	FLORENCE	Interstate Highway
SC	195	195	HAMPTON	Interstate Highway
SC	195	195	JASPER	Interstate Highway
SC	195	195	MARLBORO	Interstate Highway
SC	195	195	ORANGEBURG	Interstate Highway
SC	195	195	SUMTER	Interstate Highway
SC	SR 327	SR 327	FLORENCE	Arterial or Major Collector
TN	I 155	I 155	DYER	Interstate Highway
TN	124	124	BEDFORD	Interstate Highway
TN	124	124	СНЕАТНАМ	Interstate Highway
TN	124	124	COFFEE	Interstate Highway
TN	124	124	DAVIDSON	Interstate Highway
TN	124	124	GRUNDY	Interstate Highway

State	Road Name	Route Sign	County Name	Description
TN	124	124	HAMILTON	Interstate Highway
TN	124	124	MARION	Interstate Highway
TN	124	124	MONTGOMERY	Interstate Highway
TN	124	124	ROBERTSON	Interstate Highway
TN	124	124	RUTHERFORD	Interstate Highway
TN	1240	1240	SHELBY	Interstate Highway
TN	1269	1269	FAYETTE	Interstate Highway
TN	1269	1269	SHELBY	Interstate Highway
TN	140	140	BENTON	Interstate Highway
TN	140	140	CARROLL	Interstate Highway
TN	140	140	СНЕАТНАМ	Interstate Highway
TN	140	140	CUMBERLAND	Interstate Highway
TN	140	140	DAVIDSON	Interstate Highway
TN	140	140	DECATUR	Interstate Highway
TN	140	140	DICKSON	Interstate Highway
TN	140	140	FAYETTE	Interstate Highway
TN	140	140	HAYWOOD	Interstate Highway
TN	140	140	HENDERSON	Interstate Highway
TN	140	140	HICKMAN	Interstate Highway
TN	140	140	HUMPHREYS	Interstate Highway
TN	140	140	MADISON	Interstate Highway
TN	140	140	PUTNAM	Interstate Highway
TN	140	140	SHELBY	Interstate Highway
TN	140	140	SMITH	Interstate Highway
TN	140	140	WILLIAMSON	Interstate Highway
TN	140	140	WILSON	Interstate Highway
TN	1440	1440	DAVIDSON	Interstate Highway
TN	155	155	SHELBY	Interstate Highway
TN	165	165	DAVIDSON	Interstate Highway
TN	165	I 65	GILES	Interstate Highway

State	Road Name	Route Sign	County Name	Description
TN	165	165	MARSHALL	Interstate Highway
TN	165	165	MAURY	Interstate Highway
TN	165	165	ROBERTSON	Interstate Highway
TN	165	165	SUMNER	Interstate Highway
TN	165	165	WILLIAMSON	Interstate Highway
TN	175	175	BRADLEY	Interstate Highway
TN	175	175	HAMILTON	Interstate Highway
TN	1840	1840	DICKSON	Interstate Highway
TN	1840	1840	HICKMAN	Interstate Highway
TN	1840	1840	RUTHERFORD	Interstate Highway
TN	1840	1840	WILLIAMSON	Interstate Highway
TN	1840	1840	WILSON	Interstate Highway
TX	C1314	C1314	MONTGOMERY	Arterial or Major Collector
TX	E CARLOS TRUAN BLVD	CR 425	KLEBERG	Arterial or Major Collector
TX	I 10	I 10	AUSTIN	Interstate Highway
TX	I 10	I 10	BEXAR	Interstate Highway
TX	I 10	I 10	CALDWELL	Interstate Highway
TX	I 10	I 10	CHAMBERS	Interstate Highway
TX	I 10	I 10	COLORADO	Interstate Highway
TX	I 10	I 10	CROCKETT	Interstate Highway
TX	I 10	I 10	CULBERSON	Interstate Highway
TX	I 10	I 10	EL PASO	Interstate Highway
TX	I 10	I 10	FAYETTE	Interstate Highway
TX	I 10	I 10	FORT BEND	Interstate Highway
TX	110	I 10	GILLESPIE	Interstate Highway
TX	110	I 10	GONZALES	Interstate Highway
TX	I 10	I 10	GUADALUPE	Interstate Highway
TX	110	I 10	HARRIS	Interstate Highway
TX	110	l 10	HUDSPETH	Interstate Highway
TX	110	I 10	JEFF DAVIS	Interstate Highway

State	Road Name	Route Sign	County Name	Description
TX	I 10	I 10	JEFFERSON	Interstate Highway
TX	I 10	I 10	KENDALL	Interstate Highway
TX	110	I 10	KERR	Interstate Highway
TX	I 10	I 10	KIMBLE	Interstate Highway
TX	I 10	I 10	ORANGE	Interstate Highway
TX	110	I 10	PECOS	Interstate Highway
TX	I 10	I 10	REEVES	Interstate Highway
TX	110	I 10	SUTTON	Interstate Highway
TX	I 10	I 10	WALLER	Interstate Highway
TX	I 110	I 110	EL PASO	Interstate Highway
TX	I 14	I 14	BELL	Interstate Highway
TX	114	I 14	CORYELL	Interstate Highway
TX	120	120	CALLAHAN	Interstate Highway
TX	120	120	CRANE	Interstate Highway
TX	120	120	DALLAS	Interstate Highway
TX	120	120	EASTLAND	Interstate Highway
TX	120	120	ECTOR	Interstate Highway
TX	120	120	ERATH	Interstate Highway
TX	120	120	GREGG	Interstate Highway
TX	120	120	HOWARD	Interstate Highway
TX	120	120	KAUFMAN	Interstate Highway
TX	120	120	MARTIN	Interstate Highway
TX	120	120	MIDLAND	Interstate Highway
TX	120	120	MITCHELL	Interstate Highway
TX	120	120	NOLAN	Interstate Highway
TX	120	120	PALO PINTO	Interstate Highway
TX	120	120	PARKER	Interstate Highway
TX	120	120	REEVES	Interstate Highway
TX	120	120	SMITH	Interstate Highway
TX	120	120	TARRANT	Interstate Highway
	I .			

State	Road Name	Route Sign	County Name	Description
TX	120	120	TAYLOR	Interstate Highway
TX	120	120	VAN ZANDT	Interstate Highway
TX	120	120	WARD	Interstate Highway
TX	130	130	BOWIE	Interstate Highway
TX	130	130	DALLAS	Interstate Highway
TX	TOM LANDRY FWY	130	DALLAS	Interstate Highway
TX	130	130	FRANKLIN	Interstate Highway
TX	130	130	HOPKINS	Interstate Highway
TX	130	130	HUNT	Interstate Highway
TX	130	130	MORRIS	Interstate Highway
TX	130	130	PARKER	Interstate Highway
TX	130	130	ROCKWALL	Interstate Highway
TX	130	130	TARRANT	Interstate Highway
TX	TOM LANDRY FWY	130	TARRANT	Interstate Highway
TX	130	130	TITUS	Interstate Highway
TX	1345	1345	DALLAS	Other Controlled Access Highway
TX	135	135	ATASCOSA	Interstate Highway
TX	135	135	BELL	Interstate Highway
TX	135	135	BEXAR	Interstate Highway
TX	I 35 LOWER LEVEL	135	BEXAR	Interstate Highway
TX	I 35 UPPER LEVEL	135	BEXAR	Interstate Highway
TX	135	135	COMAL	Interstate Highway
TX	135	135	COOKE	Interstate Highway
TX	135	135	DENTON	Interstate Highway
TX	135	135	FALLS	Interstate Highway
TX	135	135	FRIO	Interstate Highway
TX	135	135	GUADALUPE	Interstate Highway
TX	135	135	HAYS	Interstate Highway
TX	135	135	HILL	Interstate Highway
TX	135	135	LA SALLE	Interstate Highway

State	Road Name	Route Sign	County Name	Description
TX	135	135	MCLENNAN	Interstate Highway
TX	135	135	MEDINA	Interstate Highway
TX	135	135	TRAVIS	Interstate Highway
TX	135	135	WEBB	Interstate Highway
TX	135	135	WILLIAMSON	Interstate Highway
TX	135E	135E	DALLAS	Interstate Highway
TX	135E	135E	DENTON	Interstate Highway
TX	135E	135E	ELLIS	Interstate Highway
TX	135E	135E	HILL	Interstate Highway
TX	135W	135W	DENTON	Interstate Highway
TX	135W	135W	HILL	Interstate Highway
TX	135W	135W	JOHNSON	Interstate Highway
TX	135W	I 35W	TARRANT	Interstate Highway
TX	137	137	ATASCOSA	Interstate Highway
TX	137	137	BEXAR	Interstate Highway
TX	137	137	LIVE OAK	Interstate Highway
TX	137	137	NUECES	Interstate Highway
TX	137	137	SAN PATRICIO	Interstate Highway
TX	1410	I 410	BEXAR	Interstate Highway
TX	145	145	DALLAS	Interstate Highway
TX	145	145	ELLIS	Interstate Highway
TX	145	145	FREESTONE	Interstate Highway
TX	145	145	GALVESTON	Interstate Highway
TX	145	145	HARRIS	Interstate Highway
TX	145	145	LEON	Interstate Highway
TX	145	145	MADISON	Interstate Highway
TX	145	145	MONTGOMERY	Interstate Highway
TX	145	145	NAVARRO	Interstate Highway
TX	145	145	WALKER	Interstate Highway
TX	1610	I 610	HARRIS	Interstate Highway

State	Road Name	Route Sign	County Name	Description
TX	1635	1635	DALLAS	Interstate Highway
TX	169	169	FORT BEND	Interstate Highway
TX	169	169	HARRIS	Interstate Highway
TX	169	169	LIBERTY	Interstate Highway
TX	169	169	MONTGOMERY	Interstate Highway
TX	169	169	NUECES	Interstate Highway
TX	I 69E	I 69E	WILLACY	Interstate Highway
TX	I 69W	I 69W	WEBB	Interstate Highway
TX	1820	1820	TARRANT	Interstate Highway
TX	AIRPORT FWY	TX 121	TARRANT	Other Controlled Access Highway
TX	TX 121	TX 121	TARRANT	Other Controlled Access Highway
TX	TX 146	TX 146	HARRIS	Other Controlled Access Highway
TX	ARTCRAFT RD	TX 178	EL PASO	Other Controlled Access Highway
TX	AIRPORT FWY	TX 183	DALLAS	Other Controlled Access Highway
TX	TX 183	TX 183	DALLAS	Other Controlled Access Highway
TX	AIRPORT FWY	TX 183	TARRANT	Other Controlled Access Highway
TX	TX 225	TX 225	HARRIS	Other Controlled Access Highway
TX	TX 288	TX 288	HARRIS	Other Controlled Access Highway
TX	GULF ST	TX 380	JEFFERSON	Arterial or Major Collector
TX	US 290	US 290	HARRIS	Other Controlled Access Highway
TX	US 57	US 57	FRIO	Arterial or Major Collector
TX	MAIN ST	US 57	MAVERICK	Arterial or Major Collector
TX	US 57	US 57	MAVERICK	Arterial or Major Collector
TX	US 57	US 57	ZAVALA	Arterial or Major Collector

State	Road Name	Route Sign	County Name	Description
TX	SAUNDERS ST	US 59	WEBB	Arterial or Major Collector
TX	US 67	US 67	DALLAS	Other Controlled Access Highway
TX	US 75	US 75	COLLIN	Other Controlled Access Highway
TX	US 75	US 75	DALLAS	Other Controlled Access Highway
TX	US 77	US 77	KENEDY	Arterial or Major Collector
TX	US 77	US 77	KLEBERG	Arterial or Major Collector
TX	US 77	US 77	NUECES	Arterial or Major Collector
TX	US 77	US 77	WILLACY	Arterial or Major Collector
TX	US 80	US 80	DALLAS	Other Controlled Access Highway
TX	US 90 ALTERNATE	US 90 A	FORT BEND	Arterial or Major Collector
TX	I 410 FRONTAGE RD		BEXAR	Frontage/Service Road
TX	AIRPORT BLVD		BEXAR	Arterial or Major Collector
TX	DALLAS NORTH TOLLWAY		COLLIN	Other Controlled Access Highway
TX	DALLAS NORTH TOLLWAY		DALLAS	Other Controlled Access Highway
TX	PRESIDENT GEORGE BUSH TPKE		DALLAS	Other Controlled Access Highway
TX	AIRWAY BLVD		EL PASO	Arterial or Major Collector
TX	TROWBRIDGE DR		EL PASO	Arterial or Major Collector
TX	HARDY TOLL RD		HARRIS	Other Controlled Access Highway
TX	JOHN F KENNEDY BLVD		HARRIS	Arterial or Major Collector
TX	EAST BLVD		HARRIS	Arterial or Major Collector
TX	LOCKWOOD DR		HARRIS	Arterial or Major Collector
TX	WILL CLAYTON PKWY		HARRIS	Arterial or Major Collector
UT	I 15	I 15	BEAVER	Interstate Highway
UT	l 15	I 15	BOX ELDER	Interstate Highway
UT	l 15	I 15	DAVIS	Interstate Highway
UT	l 15	l 15	IRON	Interstate Highway

State	Road Name	Route Sign	County Name	Description
UT	I 15	I 15	JUAB	Interstate Highway
UT	I 15	I 15	MILLARD	Interstate Highway
UT	I 15	I 15	SALT LAKE	Interstate Highway
UT	I 15	I 15	UTAH	Interstate Highway
UT	I 15	I 15	WASHINGTON	Interstate Highway
UT	I 15	I 15	WEBER	Interstate Highway
UT	1215	1215	DAVIS	Interstate Highway
UT	1215	1215	SALT LAKE	Interstate Highway
UT	170	170	EMERY	Interstate Highway
UT	170	170	GRAND	Interstate Highway
UT	170	170	MILLARD	Interstate Highway
UT	170	170	SEVIER	Interstate Highway
UT	180	180	SALT LAKE	Interstate Highway
UT	180	180	SUMMIT	Interstate Highway
UT	180	180	TOOELE	Interstate Highway
UT	184	184	BOX ELDER	Interstate Highway
UT	184	184	DAVIS	Interstate Highway
UT	184	184	MORGAN	Interstate Highway
UT	184	184	SUMMIT	Interstate Highway
UT	184	184	WEBER	Interstate Highway
UT	SR 36	SR 36	TOOELE	Arterial or Major Collector
UT	E 6200 S		SALT LAKE	Arterial or Major Collector
VA	BELTLINE EXPY	I 195	HENRICO	Interstate Highway
VA	BELTLINE EXPY	I 195	RICHMOND CITY	Interstate Highway
VA	1264	1264	CHESAPEAKE	Interstate Highway
VA	1264	1264	NORFOLK	Interstate Highway
VA	1264	1264	PORTSMOUTH	Interstate Highway
VA	1264	1264	VIRGINIA BEACH	Interstate Highway
VA	1295	1295	CHESTERFIELD	Interstate Highway
VA	1295	1295	HANOVER	Interstate Highway

State	Road Name	Route Sign	County Name	Description
VA	1295	1295	HENRICO	Interstate Highway
VA	1295	1295	HOPEWELL	Interstate Highway
VA	1295	1295	PRINCE GEORGE	Interstate Highway
VA	1395	1395	ALEXANDRIA	Interstate Highway
VA	1395	1395	ARLINGTON	Interstate Highway
VA	1395	1395	FAIRFAX	Interstate Highway
VA	I 464	1464	CHESAPEAKE	Interstate Highway
VA	I 464	1464	NORFOLK	Interstate Highway
VA	1495	I 495	FAIRFAX	Interstate Highway
VA	1564	1564	NORFOLK	Interstate Highway
VA	I 581	I 581	ROANOKE	Interstate Highway
VA	I 581	I 581	ROANOKE CITY	Interstate Highway
VA	164	164	ALBEMARLE	Interstate Highway
VA	164	164	ALLEGHANY	Interstate Highway
VA	164	164	AUGUSTA	Interstate Highway
VA	164	164	CHESAPEAKE	Interstate Highway
VA	164	164	COVINGTON	Interstate Highway
VA	164	164	FLUVANNA	Interstate Highway
VA	164	164	GOOCHLAND	Interstate Highway
VA	164	164	HAMPTON	Interstate Highway
VA	164	164	HENRICO	Interstate Highway
VA	164	164	JAMES CITY	Interstate Highway
VA	164	164	LOUISA	Interstate Highway
VA	164	164	NELSON	Interstate Highway
VA	164	164	NEW KENT	Interstate Highway
VA	164	164	NEWPORT NEWS	Interstate Highway
VA	164	164	NORFOLK	Interstate Highway
VA	164	164	RICHMOND CITY	Interstate Highway
VA	164	164	ROCKBRIDGE	Interstate Highway
VA	164	164	VIRGINIA BEACH	Interstate Highway

State	Road Name	Route Sign	County Name	Description
VA	164	164	WAYNESBORO	Interstate Highway
VA	164	164	YORK	Interstate Highway
VA	166	166	ARLINGTON	Interstate Highway
VA	166	166	FAIRFAX	Interstate Highway
VA	166	166	FAUQUIER	Interstate Highway
VA	166	166	PRINCE WILLIAM	Interstate Highway
VA	166	166	WARREN	Interstate Highway
VA	1664	1664	CHESAPEAKE	Interstate Highway
VA	1664	1664	HAMPTON	Interstate Highway
VA	1664	1664	NEWPORT NEWS	Interstate Highway
VA	1664	1664	SUFFOLK	Interstate Highway
VA	177	177	BLAND	Interstate Highway
VA	177	177	CARROLL	Interstate Highway
VA	177	177	WYTHE	Interstate Highway
VA	181	181	AUGUSTA	Interstate Highway
VA	I 81	I 81	BOTETOURT	Interstate Highway
VA	181	181	FREDERICK	Interstate Highway
VA	I 81	I 81	HARRISONBURG	Interstate Highway
VA	I 81	181	MONTGOMERY	Interstate Highway
VA	I 81	I 81	PULASKI	Interstate Highway
VA	I 81	I 81	ROANOKE	Interstate Highway
VA	I 81	181	ROCKBRIDGE	Interstate Highway
VA	I 81	181	ROCKINGHAM	Interstate Highway
VA	I 81	I 81	SALEM	Interstate Highway
VA	I 81	181	SHENANDOAH	Interstate Highway
VA	I 81	181	SMYTH	Interstate Highway
VA	I 81	I 81	WARREN	Interstate Highway
VA	I 81	181	WYTHE	Interstate Highway
VA	185	185	BRUNSWICK	Interstate Highway
VA	185	185	DINWIDDIE	Interstate Highway

VA 185 185 VA 195 195	MECKLENBURG PETERSBURG ALEXANDRIA CAROLINE CHESTERFIELD COLONIAL HEIGHTS EMPORIA FAIRFAX FREDERICKSBURG	Interstate Highway
VA 195 195 7 VA 195	ALEXANDRIA CAROLINE CHESTERFIELD COLONIAL HEIGHTS EMPORIA FAIRFAX	Interstate Highway Interstate Highway Interstate Highway Interstate Highway Interstate Highway
VA 195 195	CAROLINE CHESTERFIELD COLONIAL HEIGHTS EMPORIA FAIRFAX	Interstate Highway Interstate Highway Interstate Highway Interstate Highway
VA 195 195 195 VA 195 195 VA 195 195 VA 195 195 VA	CHESTERFIELD COLONIAL HEIGHTS EMPORIA FAIRFAX	Interstate Highway Interstate Highway Interstate Highway
VA 195 195 195 VA 195 195 VA 195 195 VA 195 195 VA	COLONIAL HEIGHTS EMPORIA FAIRFAX	Interstate Highway Interstate Highway
VA 195 195 195 VA 195 195 VA 195 195 VA 195 VA 195 195 VA 195 VA 195 195 V	EMPORIA FAIRFAX	Interstate Highway
VA 195 195 195 VA 1	FAIRFAX	
VA 195 195 195 VA 195 195 VA 195 195 VA 195 195 195		Interstate Highway
VA 195 195 VA 195 195 VA 195 195	FREDERICKSBURG	
VA 195 195 195 195		Interstate Highway
VA 195 195	GREENSVILLE	Interstate Highway
	HANOVER	Interstate Highway
VA 195 195	HENRICO	Interstate Highway
	PETERSBURG	Interstate Highway
VA 195 195	PRINCE GEORGE	Interstate Highway
VA 195 195	PRINCE WILLIAM	Interstate Highway
VA 195 195	RICHMOND CITY	Interstate Highway
VA 195 195	SPOTSYLVANIA	Interstate Highway
VA 195 195	STAFFORD	Interstate Highway
VA 195 195	SUSSEX	Interstate Highway
VA CLEBURNE BLVD SR 100	PULASKI	Arterial or Major Collector
VA LASALLE AVE SR 167	HAMPTON	Arterial or Major Collector
VA SR 337 SR 337	NORFOLK	Arterial or Major Collector
VA SR 42 SR 42	ALLEGHANY	Arterial or Major Collector
VA US 60 US 60	ALLEGHANY	Arterial or Major Collector
VT 189 189	ORANGE	Interstate Highway
VT 189 189	WINDSOR	Interstate Highway
VT 191 191	CALEDONIA	Interstate Highway
VT 191 191	ORANGE	Interstate Highway
VT 191 191		
VT 191 191	WINDHAM	Interstate Highway

State	Road Name	Route Sign	County Name	Description
WA	1205	1205	CLARK	Interstate Highway
WA	1405	1405	KING	Interstate Highway
WA	1405	1405	SNOHOMISH	Interstate Highway
WA	15	15	CLARK	Interstate Highway
WA	15	15	COWLITZ	Interstate Highway
WA	15	15	KING	Interstate Highway
WA	15	15	LEWIS	Interstate Highway
WA	15	15	PIERCE	Interstate Highway
WA	15	15	SKAGIT	Interstate Highway
WA	15	15	SNOHOMISH	Interstate Highway
WA	15	15	THURSTON	Interstate Highway
WA	15	15	WHATCOM	Interstate Highway
WA	1705	1705	PIERCE	Interstate Highway
WA	182	182	KITTITAS	Interstate Highway
WA	182	182	YAKIMA	Interstate Highway
WA	190	190	ADAMS	Interstate Highway
WA	190	190	GRANT	Interstate Highway
WA	190	190	KING	Interstate Highway
WA	190	190	KITTITAS	Interstate Highway
WA	190	190	LINCOLN	Interstate Highway
WA	190	190	SPOKANE	Interstate Highway
WA	SR 167	SR 167	KING	Other Controlled Access Highway
WA	SR 18	SR 18	KING	Other Controlled Access Highway
WA	SR 518	SR 518	KING	Other Controlled Access Highway
WA	US 2	US 2	SPOKANE	Other Controlled Access Highway
WA	WA 543	WA 543	WHATCOM	Arterial or Major Collector
WA	W SEATTLE FWY		KING	Other Controlled Access Highway

State	Road Name	Route Sign	County Name	Description
WA	PACIFIC AVE		SNOHOMISH	Arterial or Major Collector
WI	139	139	COLUMBIA	Interstate Highway
WI	139	139	DANE	Interstate Highway
WI	139	139	MARQUETTE	Interstate Highway
WI	139	139	ROCK	Interstate Highway
WI	141	141	DODGE	Interstate Highway
WI	141	141	FOND DU LAC	Interstate Highway
WI	141	141	KENOSHA	Interstate Highway
WI	141	141	MILWAUKEE	Interstate Highway
WI		141	OUTAGAMIE	Interstate Highway
WI	141	141	RACINE	Interstate Highway
WI		141	WASHINGTON	Interstate Highway
WI	141	141	WAUKESHA	Interstate Highway
WI	141	141	WINNEBAGO	Interstate Highway
WI	143	143	BROWN	Interstate Highway
WI	143	143	MANITOWOC	Interstate Highway
WI	143	143	MILWAUKEE	Interstate Highway
WI	143	143	OZAUKEE	Interstate Highway
WI	143	143	ROCK	Interstate Highway
WI	143	143	SHEBOYGAN	Interstate Highway
WI	143	143	WALWORTH	Interstate Highway
WI	143	143	WAUKESHA	Interstate Highway
WI	1535	1535	DOUGLAS	Interstate Highway
WI	1794	1794	MILWAUKEE	Interstate Highway
WI	190	190	COLUMBIA	Interstate Highway
WI	190	190	JUNEAU	Interstate Highway
WI	190	190	MONROE	Interstate Highway
WI	190	190	SAUK	Interstate Highway
WI	194	194	DANE	Interstate Highway
WI	194	194	DUNN	Interstate Highway

State	Road Name	Route Sign	County Name	Description
WI	194	194	EAU CLAIRE	Interstate Highway
WI	194	194	JACKSON	Interstate Highway
WI	194	194	JEFFERSON	Interstate Highway
WI	194	194	MILWAUKEE	Interstate Highway
WI	194	194	MONROE	Interstate Highway
WI	194	194	ST. CROIX	Interstate Highway
WI	194	194	TREMPEALEAU	Interstate Highway
WI	194	194	WAUKESHA	Interstate Highway
WV	1470	1470	ОНЮ	Interstate Highway
WV	164	164	CABELL	Interstate Highway
WV	164	164	GREENBRIER	Interstate Highway
WV	164	164	KANAWHA	Interstate Highway
WV	164	164	PUTNAM	Interstate Highway
WV	164	164	RALEIGH	Interstate Highway
WV	164	164	SUMMERS	Interstate Highway
WV	164	164	WAYNE	Interstate Highway
WV	168	168	MONONGALIA	Interstate Highway
WV	168	168	PRESTON	Interstate Highway
WV	170	170	ОНЮ	Interstate Highway
WV	177	177	FAYETTE	Interstate Highway
WV	177	177	JACKSON	Interstate Highway
WV	177	177	KANAWHA	Interstate Highway
WV	177	177	MERCER	Interstate Highway
WV	177	177	RALEIGH	Interstate Highway
WV	177	177	WOOD	Interstate Highway
WV	179	179	BRAXTON	Interstate Highway
WV	179	179	CLAY	Interstate Highway
WV	179	179	GILMER	Interstate Highway
WV	179	179	HARRISON	Interstate Highway
WV	179	179	KANAWHA	Interstate Highway

State	Road Name	Route Sign	County Name	Description
WV	179	179	LEWIS	Interstate Highway
WV	179	179	MARION	Interstate Highway
WV	179	179	MONONGALIA	Interstate Highway
WV	179	179	ROANE	Interstate Highway
WV	I 81	181	BERKELEY	Interstate Highway
WV	MIDLAND TRL	US 60	CABELL	Arterial or Major Collector
WY	125	125	LARAMIE	Interstate Highway
WY	180	180	ALBANY	Interstate Highway
WY	180	180	CARBON	Interstate Highway
WY	180	180	LARAMIE	Interstate Highway
WY	180	180	SWEETWATER	Interstate Highway
WY	180	180	UINTA	Interstate Highway

Appendix G: List of Zero-Emission Freight Corridors in Phase 4

State	Road Name	Route Sign	County Name	Description
ΑK	GLENN HWY	IA1	ANCHORAGE	Interstate Highway
ΑK	E 6TH AVE	IA1	ANCHORAGE	Arterial or Major Collector
ΑK	E 5TH AVE	IA1	ANCHORAGE	Arterial or Major Collector
ΑK	GLENN HWY	IA1	MATANUSKA-SUSITNA	Interstate Highway
AK	ALASKA HWY	IA1	SOUTHEAST FAIRBANKS	Non-Freeway Interstate (Alaska)
ΑK	TOK CUT-OFF HWY	I A1	SOUTHEAST FAIRBANKS	Non-Freeway Interstate (Alaska)
AK	GLENN HWY	I A1	VALDEZ-CORDOVA	Non-Freeway Interstate (Alaska)
AK	RICHARDSON HWY	I A1	VALDEZ-CORDOVA	Non-Freeway Interstate (Alaska)
ΑK	TOK CUT-OFF HWY	IA1	VALDEZ-CORDOVA	Non-Freeway Interstate (Alaska)
AK	RICHARDSON HWY	1A2	FAIRBANKS NORTH STAR	Non-Freeway Interstate (Alaska)
AK	RICHARDSON HWY	1A2	SOUTHEAST FAIRBANKS	Non-Freeway Interstate (Alaska)
AK	ALASKA HWY	1A2	SOUTHEAST FAIRBANKS	Non-Freeway Interstate (Alaska)
AK	SEWARD HWY	IA3	ANCHORAGE	Non-Freeway Interstate (Alaska)
AK	STERLING HWY	IA3	KENAI PENINSULA	Non-Freeway Interstate (Alaska)
AK	SEWARD HWY	IA3	KENAI PENINSULA	Non-Freeway Interstate (Alaska)
AK	GEORGE PARKS HWY	I A4	DENALI	Non-Freeway Interstate (Alaska)
AK	GEORGE PARKS HWY	I A4	FAIRBANKS NORTH STAR	Non-Freeway Interstate (Alaska)
AK	PARKS HWY	1A4	FAIRBANKS NORTH STAR	Interstate Highway
AK	PARKS HWY	I A4	MATANUSKA-SUSITNA	Interstate Highway

State	Road Name	Route Sign	County Name	Description
AK	GEORGE PARKS HWY	I A4	MATANUSKA-SUSITNA	Non-Freeway Interstate (Alaska)
AK	GEORGE PARKS HWY	I A4	YUKON-KOYUKUK	Non-Freeway Interstate (Alaska)
AL	110	I 10	BALDWIN	Interstate Highway
AL	110	I 10	MOBILE	Interstate Highway
AL	I 165	I 165	MOBILE	Interstate Highway
AL	120	120	CALHOUN	Interstate Highway
AL	120	120	CLEBURNE	Interstate Highway
AL	120	120	GREENE	Interstate Highway
AL	120	120	JEFFERSON	Interstate Highway
AL	120	120	ST. CLAIR	Interstate Highway
AL	120	120	SUMTER	Interstate Highway
AL	120	120	TALLADEGA	Interstate Highway
AL	120	120	TUSCALOOSA	Interstate Highway
AL	122	122	JEFFERSON	Interstate Highway
AL	122	122	MARION	Interstate Highway
AL	122	122	WALKER	Interstate Highway
AL	1359	1359	TUSCALOOSA	Interstate Highway
AL	1459	1459	JEFFERSON	Interstate Highway
AL	1565	I 565	LIMESTONE	Interstate Highway
AL	I 565	I 565	MADISON	Interstate Highway
AL	159	159	DEKALB	Interstate Highway
AL	159	159	ETOWAH	Interstate Highway
AL	159	159	JEFFERSON	Interstate Highway
AL	159	159	ST. CLAIR	Interstate Highway
AL	165	165	AUTAUGA	Interstate Highway
AL	165	165	BALDWIN	Interstate Highway
AL	165	165	BLOUNT	Interstate Highway
AL	165	165	BUTLER	Interstate Highway
AL	165	165	CHILTON	Interstate Highway

State	Road Name	Route Sign	County Name	Description
AL	165	165	CONECUH	Interstate Highway
AL	165	165	CULLMAN	Interstate Highway
AL	165	165	ELMORE	Interstate Highway
AL	165	165	ESCAMBIA	Interstate Highway
AL	165	165	JEFFERSON	Interstate Highway
AL	165	165	LIMESTONE	Interstate Highway
AL	165	165	LOWNDES	Interstate Highway
AL	165	165	MOBILE	Interstate Highway
AL	165	165	MONTGOMERY	Interstate Highway
AL	165	165	MORGAN	Interstate Highway
AL	165	165	SHELBY	Interstate Highway
AL	1759	I 759	ETOWAH	Interstate Highway
AL	185	185	CHAMBERS	Interstate Highway
AL	185	185	LEE	Interstate Highway
AL	185	185	MACON	Interstate Highway
AL	185	185	MONTGOMERY	Interstate Highway
AL	ANDREW JACKSON WY	US 72	MADISON	Arterial or Major Collector
AL	CRESTWOOD BLVD	US 78	JEFFERSON	Arterial or Major Collector
AR	130	130	CLARK	Interstate Highway
AR	130	130	HEMPSTEAD	Interstate Highway
AR	130	130	HOT SPRING	Interstate Highway
AR	130	130	MILLER	Interstate Highway
AR	130	130	NEVADA	Interstate Highway
AR	130	130	PULASKI	Interstate Highway
AR	130	130	SALINE	Interstate Highway
AR	140	140	CONWAY	Interstate Highway
AR	140	140	CRAWFORD	Interstate Highway
AR	140	140	CRITTENDEN	Interstate Highway
AR	140	140	FAULKNER	Interstate Highway
AR	140	140	FRANKLIN	Interstate Highway

State	Road Name	Route Sign	County Name	Description
AR	140	140	JOHNSON	Interstate Highway
AR	140	140	LONOKE	Interstate Highway
AR	140	140	MONROE	Interstate Highway
AR	140	140	POPE	Interstate Highway
AR	140	140	PRAIRIE	Interstate Highway
AR	140	140	PULASKI	Interstate Highway
AR	140	140	ST. FRANCIS	Interstate Highway
AR	1430	1430	PULASKI	Interstate Highway
AR	1440	1440	PULASKI	Interstate Highway
AR	149	149	BENTON	Interstate Highway
AR	149	149	CRAWFORD	Interstate Highway
AR	149	149	MILLER	Interstate Highway
AR	149	149	WASHINGTON	Interstate Highway
AR	1530	1530	GRANT	Interstate Highway
AR	1530	1530	JEFFERSON	Interstate Highway
AR	1530	1530	PULASKI	Interstate Highway
AR	1530	1530	SALINE	Interstate Highway
AR	1540	1540	CRAWFORD	Interstate Highway
AR	1540	1540	SEBASTIAN	Interstate Highway
AR	155	155	CRITTENDEN	Interstate Highway
AR	155	155	MISSISSIPPI	Interstate Highway
AR	1555	1555	CRAIGHEAD	Interstate Highway
AR	1555	1555	CRITTENDEN	Interstate Highway
AR	1555	1555	POINSETT	Interstate Highway
AR	1630	1630	PULASKI	Interstate Highway
AZ	I 10	I 10	COCHISE	Interstate Highway
AZ	I 10	I 10	LA PAZ	Interstate Highway
AZ	I 10	I 10	MARICOPA	Interstate Highway
AZ	I 10	I 10	PIMA	Interstate Highway
AZ	I 10	I 10	PINAL	Interstate Highway

State	Road Name	Route Sign	County Name	Description
AZ	I 15	I 15	MOHAVE	Interstate Highway
ΑZ	l 17	I 17	COCONINO	Interstate Highway
ΑZ	I 17	I 17	MARICOPA	Interstate Highway
AZ	l 17	I 17	YAVAPAI	Interstate Highway
ΑZ	l 19	I 19	PIMA	Interstate Highway
AZ	119	I 19	SANTA CRUZ	Interstate Highway
AZ	140	140	APACHE	Interstate Highway
AZ	140	140	COCONINO	Interstate Highway
AZ	140	140	MOHAVE	Interstate Highway
AZ	140	140	NAVAJO	Interstate Highway
AZ	140	140	YAVAPAI	Interstate Highway
AZ	I 40 BUSINESS	I 40 B	MOHAVE	Arterial or Major Collector
AZ	18	18	MARICOPA	Interstate Highway
AZ	18	18	PINAL	Interstate Highway
AZ	18	18	YUMA	Interstate Highway
AZ	LOOP 101	SR 101	MARICOPA	Other Controlled Access Highway
AZ	LOOP 202	SR 202	MARICOPA	Other Controlled Access Highway
AZ	SR 51	SR 51	MARICOPA	Other Controlled Access Highway
AZ	US 60	US 60	MARICOPA	Other Controlled Access Highway
AZ	US 93	US 93	MOHAVE	Arterial or Major Collector
CA	SANTA MONICA FWY	I 10	LOS ANGELES	Interstate Highway
CA	I 10	I 10	LOS ANGELES	Interstate Highway
CA	I 10	I 10	RIVERSIDE	Interstate Highway
CA	I 10	I 10	SAN BERNARDINO	Interstate Highway
CA	I 105	I 105	LOS ANGELES	Interstate Highway
CA	HARBOR FREEWAY	I 110	LOS ANGELES	Interstate Highway
CA	I 15	I 15	RIVERSIDE	Interstate Highway
CA		I 15	SAN BERNARDINO	Interstate Highway

State	Road Name	Route Sign	County Name	Description
CA	I 15	I 15	SAN DIEGO	Interstate Highway
CA	1205	1205	ALAMEDA	Interstate Highway
CA	1205	1205	SAN JOAQUIN	Interstate Highway
CA	1210	1210	LOS ANGELES	Interstate Highway
CA	1215	1215	RIVERSIDE	Interstate Highway
CA	1215	1215	SAN BERNARDINO	Interstate Highway
CA	1238	1238	ALAMEDA	Interstate Highway
CA	1280	1280	SAN FRANCISCO	Interstate Highway
CA	1280	1280	SAN MATEO	Interstate Highway
CA	1280	1280	SANTA CLARA	Interstate Highway
CA	1380	1380	SAN MATEO	Interstate Highway
CA	140	140	SAN BERNARDINO	Interstate Highway
CA	SAN DIEGO FWY	1405	LOS ANGELES	Interstate Highway
CA	SAN DIEGO FWY	1405	ORANGE	Interstate Highway
CA	15	15	COLUSA	Interstate Highway
CA	15	15	FRESNO	Interstate Highway
CA	15	15	GLENN	Interstate Highway
CA	15	15	KERN	Interstate Highway
CA	15	15	KINGS	Interstate Highway
CA	15	15	LOS ANGELES	Interstate Highway
CA	15	15	MERCED	Interstate Highway
CA	SAN DIEGO FWY	15	ORANGE	Interstate Highway
CA	15	15	ORANGE	Interstate Highway
CA	15	15	SACRAMENTO	Interstate Highway
CA	SAN DIEGO FWY	15	SAN DIEGO	Interstate Highway
CA	15 LOCAL BYPASS LANES	15	SAN DIEGO	Interstate Highway
CA	15	15	SAN DIEGO	Interstate Highway
CA	15	15	SAN JOAQUIN	Interstate Highway
CA	15	15	SHASTA	Interstate Highway
CA	15	15	SISKIYOU	Interstate Highway

State	Road Name	Route Sign	County Name	Description
CA	15	15	STANISLAUS	Interstate Highway
CA	15	15	TEHAMA	Interstate Highway
CA	15	15	YOLO	Interstate Highway
CA	1505	1505	SOLANO	Interstate Highway
CA	1505	1505	YOLO	Interstate Highway
CA	1580	1580	ALAMEDA	Interstate Highway
CA	1580	1580	CONTRA COSTA	Interstate Highway
CA	1580	1580	MARIN	Interstate Highway
CA	1580	1580	SAN JOAQUIN	Interstate Highway
CA	1605	1605	LOS ANGELES	Interstate Highway
CA	1605	1605	ORANGE	Interstate Highway
CA	1680	1680	ALAMEDA	Interstate Highway
CA	1680	1680	CONTRA COSTA	Interstate Highway
CA	1680	1680	SANTA CLARA	Interstate Highway
CA	1680	1680	SOLANO	Interstate Highway
CA	1710	I 710	LOS ANGELES	Interstate Highway
CA	1780	1780	SOLANO	Interstate Highway
CA	18	18	IMPERIAL	Interstate Highway
CA	18	18	SAN DIEGO	Interstate Highway
CA	180	180	ALAMEDA	Interstate Highway
CA	180	180	CONTRA COSTA	Interstate Highway
CA	180	180	NAPA	Interstate Highway
CA	180	180	NEVADA	Interstate Highway
CA	180	180	PLACER	Interstate Highway
CA	180	180	SACRAMENTO	Interstate Highway
CA	180	180	SAN FRANCISCO	Interstate Highway
CA	180	180	SIERRA	Interstate Highway
CA	180	180	SOLANO	Interstate Highway
CA	180	180	YOLO	Interstate Highway
CA	1805	1805	SAN DIEGO	Interstate Highway
			1	

tion
e Highway
e Highway
e Highway
e Highway
ontrolled Access
ontrolled Access
ontrolled Access
ontrolled Access
or Major Collector
ontrolled Access

RIVERSIDE	Other Controlled Access Highway
	,
SAN BERNARDINO	Other Controlled Access Highway
LOS ANGELES	Other Controlled Access Highway
LOS ANGELES	Other Controlled Access Highway
LOS ANGELES	Other Controlled Access Highway
ORANGE	Other Controlled Access Highway
RIVERSIDE	Other Controlled Access Highway
FRESNO	Other Controlled Access Highway
KERN	Other Controlled Access Highway
MADERA	Other Controlled Access Highway
MERCED	Other Controlled Access Highway
SACRAMENTO	Other Controlled Access Highway
SAN JOAQUIN	Other Controlled Access Highway
STANISLAUS	Other Controlled Access Highway
TULARE	Other Controlled Access Highway
LOS ANGELES	Other Controlled Access Highway
SAN FRANCISCO	Other Controlled Access Highway
SAN MATEO	Other Controlled Access Highway
SANTA CLARA	Other Controlled Access Highway
	LOS ANGELES LOS ANGELES ORANGE RIVERSIDE FRESNO KERN MADERA MERCED SACRAMENTO SAN JOAQUIN STANISLAUS TULARE LOS ANGELES SAN FRANCISCO SAN MATEO

State	Road Name	Route Sign	County Name	Description
CA	US 101	US 101	VENTURA	Other Controlled Access Highway
CA	US 50	US 50	SACRAMENTO	Other Controlled Access Highway
CA	US 50	US 50	YOLO	Other Controlled Access Highway
CA	I 580 TRUCK LANE		ALAMEDA	Express Lane (Truck Only)
CA	I 5 - TRUCK ROUTE S		LOS ANGELES	Express Lane (Truck Route)
CA	I 5 - TRUCK ROUTE N		LOS ANGELES	Express Lane (Truck Route)
CA	I 215 / SR 60 TRUCK LANE		RIVERSIDE	Express Lane (Truck Route)
CA	OLD BAKERSFIELD HWY		SAN BERNARDINO	Arterial or Major Collector
CA	POMERADO RD		SAN DIEGO	Arterial or Major Collector
CA	LAUREL ST		SAN DIEGO	Arterial or Major Collector
CA	GRAPE ST		SAN DIEGO	Arterial or Major Collector
CA	HAWTHORNE ST		SAN DIEGO	Arterial or Major Collector
CA	CESAR CHAVEZ ST		SAN FRANCISCO	Arterial or Major Collector
CA	ROTH RD		SAN JOAQUIN	Arterial or Major Collector
CA	LAS POSAS RD		VENTURA	Arterial or Major Collector
СО	1225	1225	ADAMS	Interstate Highway
CO	1225	1225	ARAPAHOE	Interstate Highway
СО	1225	1225	DENVER	Interstate Highway
СО	125	125	ADAMS	Interstate Highway
СО	125	125	ARAPAHOE	Interstate Highway
СО	125	125	BROOMFIELD	Interstate Highway
СО	125	125	DENVER	Interstate Highway
СО	125	125	DOUGLAS	Interstate Highway
СО	125	125	EL PASO	Interstate Highway
СО	125	125	HUERFANO	Interstate Highway
СО	125	125	LARIMER	Interstate Highway
СО	125	125	LAS ANIMAS	Interstate Highway
СО	125	125	PUEBLO	Interstate Highway
CO	125	125	WELD	Interstate Highway

State	Road Name	Route Sign	County Name	Description
СО	1270	1270	ADAMS	Interstate Highway
СО	1270	1270	DENVER	Interstate Highway
СО	170	170	ADAMS	Interstate Highway
СО	170	170	ARAPAHOE	Interstate Highway
СО	170	170	CLEAR CREEK	Interstate Highway
СО	170	170	DENVER	Interstate Highway
СО	170	170	EAGLE	Interstate Highway
СО	170	170	ELBERT	Interstate Highway
СО	170	170	GARFIELD	Interstate Highway
СО	170	170	JEFFERSON	Interstate Highway
СО	170	170	KIT CARSON	Interstate Highway
СО	170	170	LINCOLN	Interstate Highway
СО	170	170	MESA	Interstate Highway
СО	170	170	SUMMIT	Interstate Highway
СО	176	176	ADAMS	Interstate Highway
СО	176	176	DENVER	Interstate Highway
СО	176	176	JEFFERSON	Interstate Highway
СО	176	176	LOGAN	Interstate Highway
СО	176	176	MORGAN	Interstate Highway
СО	176	176	SEDGWICK	Interstate Highway
СО	176	176	WASHINGTON	Interstate Highway
СО	176	176	WELD	Interstate Highway
СО	E 470	SR 470	ADAMS	Other Controlled Access Highway
СО	E 470	SR 470	DENVER	Other Controlled Access Highway
CO	US 24	US 24	LINCOLN	Arterial or Major Collector
СО	BRIGHTON RD		ADAMS	Arterial or Major Collector
СО	PENA BLVD		DENVER	Other Controlled Access Highway
СТ	CT 32	CT 32	NEW LONDON	Arterial or Major Collector
CT	1291	1291	HARTFORD	Interstate Highway

State	Road Name	Route Sign	County Name	Description
CT	1384	1384	HARTFORD	Interstate Highway
СТ	1384	1384	TOLLAND	Interstate Highway
CT	1395	1395	NEW LONDON	Interstate Highway
CT	1395	1395	WINDHAM	Interstate Highway
СТ	1684	1684	FAIRFIELD	Interstate Highway
СТ	I 691	1691	HARTFORD	Interstate Highway
СТ	1691	1691	NEW HAVEN	Interstate Highway
СТ	184	184	FAIRFIELD	Interstate Highway
СТ	184	184	HARTFORD	Interstate Highway
СТ	184	184	NEW HAVEN	Interstate Highway
CT	184	184	TOLLAND	Interstate Highway
СТ	184	184	WINDHAM	Interstate Highway
СТ	190	190	TOLLAND	Interstate Highway
СТ	191	191	HARTFORD	Interstate Highway
СТ	191	191	MIDDLESEX	Interstate Highway
СТ	191	191	NEW HAVEN	Interstate Highway
СТ	195	195	FAIRFIELD	Interstate Highway
СТ	195	195	MIDDLESEX	Interstate Highway
СТ	195	195	NEW HAVEN	Interstate Highway
CT	195	195	NEW LONDON	Interstate Highway
CT	SR 159	SR 159	HARTFORD	Arterial or Major Collector
DC	1295	1295	DISTRICT OF COLUMBIA	Interstate Highway
DC	1395	1395	DISTRICT OF COLUMBIA	Interstate Highway
DC	166	166	DISTRICT OF COLUMBIA	Interstate Highway
DC	1695	1695	DISTRICT OF COLUMBIA	Interstate Highway
DE	1295	1295	NEW CASTLE	Interstate Highway
DE	1495	1495	NEW CASTLE	Interstate Highway
DE	195	195	NEW CASTLE	Interstate Highway

State	Road Name	Route Sign	County Name	Description
FL	I 10	I 10	BAKER	Interstate Highway
FL	110	I 10	COLUMBIA	Interstate Highway
FL	I 10	I 10	DUVAL	Interstate Highway
FL	I 10	I 10	ESCAMBIA	Interstate Highway
FL	I 10	I 10	GADSDEN	Interstate Highway
FL	I 10	I 10	HOLMES	Interstate Highway
FL	I 10	I 10	JACKSON	Interstate Highway
FL	I 10	I 10	JEFFERSON	Interstate Highway
FL	I 10	I 10	LEON	Interstate Highway
FL	I 10	I 10	MADISON	Interstate Highway
FL	I 10	I 10	NASSAU	Interstate Highway
FL	I 10	I 10	OKALOOSA	Interstate Highway
FL	I 10	I 10	SANTA ROSA	Interstate Highway
FL	I 10	I 10	SUWANNEE	Interstate Highway
FL	I 10	I 10	WALTON	Interstate Highway
FL	I 10	I 10	WASHINGTON	Interstate Highway
FL	I 110	I 110	ESCAMBIA	Interstate Highway
FL	I 175	I 175	PINELLAS	Interstate Highway
FL	I 195	I 195	MIAMI-DADE	Interstate Highway
FL	1275	1275	HILLSBOROUGH	Interstate Highway
FL	1275	1275	MANATEE	Interstate Highway
FL	1275	1275	PASCO	Interstate Highway
FL	1275	1275	PINELLAS	Interstate Highway
FL	1295	1295	DUVAL	Interstate Highway
FL	1375	1375	PINELLAS	Interstate Highway
FL	DOLPHIN EXPY	1395	MIAMI-DADE	Interstate Highway
FL	14	14	HILLSBOROUGH	Interstate Highway
FL	14	14	ORANGE	Interstate Highway
FL	14	14	OSCEOLA	Interstate Highway
FL	14	14	POLK	Interstate Highway

State	Road Name	Route Sign	County Name	Description
FL	14	14	SEMINOLE	Interstate Highway
FL	14	14	VOLUSIA	Interstate Highway
FL	1595	1595	BROWARD	Interstate Highway
FL	175	175	ALACHUA	Interstate Highway
FL	175	175	BROWARD	Interstate Highway
FL	175	175	CHARLOTTE	Interstate Highway
FL	175	175	COLLIER	Interstate Highway
FL	175	175	COLUMBIA	Interstate Highway
FL	175	175	DESOTO	Interstate Highway
FL	175	175	HAMILTON	Interstate Highway
FL	175	175	HERNANDO	Interstate Highway
FL	175	175	HILLSBOROUGH	Interstate Highway
FL	175	175	LEE	Interstate Highway
FL	175	175	MANATEE	Interstate Highway
FL	175	175	MARION	Interstate Highway
FL	175	175	MIAMI-DADE	Interstate Highway
FL	175	175	PASCO	Interstate Highway
FL	175	175	SARASOTA	Interstate Highway
FL	175	175	SUMTER	Interstate Highway
FL	175	175	SUWANNEE	Interstate Highway
FL	195	195	BREVARD	Interstate Highway
FL	195	195	BROWARD	Interstate Highway
FL	195	195	DUVAL	Interstate Highway
FL	195	195	FLAGLER	Interstate Highway
FL	195	195	INDIAN RIVER	Interstate Highway
FL	195	195	MARTIN	Interstate Highway
FL	195	195	MIAMI-DADE	Interstate Highway
FL	195	195	NASSAU	Interstate Highway
FL	195	195	PALM BEACH	Interstate Highway
FL	195	195	ST. JOHNS	Interstate Highway
			1	

State	Road Name	Route Sign	County Name	Description
FL	195	195	ST. LUCIE	Interstate Highway
FL	195	195	VOLUSIA	Interstate Highway
FL	NE 1ST AVE		MIAMI-DADE	Arterial or Major Collector
FL	NE 2ND AVE		MIAMI-DADE	Arterial or Major Collector
FL	NW 3RD AVE		MIAMI-DADE	Arterial or Major Collector
GA	I 16	I 16	BIBB	Interstate Highway
GA	I 16	I 16	BLECKLEY	Interstate Highway
GA	I 16	I 16	BRYAN	Interstate Highway
GA	I 16	I 16	BULLOCH	Interstate Highway
GA	I 16	I 16	CANDLER	Interstate Highway
GA	I 16	I 16	СНАТНАМ	Interstate Highway
GA	I 16	I 16	EFFINGHAM	Interstate Highway
GA	I 16	I 16	EMANUEL	Interstate Highway
GA	I 16	I 16	LAURENS	Interstate Highway
GA	I 16	I 16	TREUTLEN	Interstate Highway
GA	I 16	I 16	TWIGGS	Interstate Highway
GA	I 185	I 185	HARRIS	Interstate Highway
GA	I 185	I 185	MUSCOGEE	Interstate Highway
GA	I 185	I 185	TROUP	Interstate Highway
GA	120	120	CARROLL	Interstate Highway
GA	120	120	СОВВ	Interstate Highway
GA	120	120	COLUMBIA	Interstate Highway
GA	120	120	DEKALB	Interstate Highway
GA	120	120	DOUGLAS	Interstate Highway
GA	120	120	FULTON	Interstate Highway
GA	120	120	GREENE	Interstate Highway
GA	120	120	HARALSON	Interstate Highway
GA	120	120	MCDUFFIE	Interstate Highway
GA	120	120	MORGAN	Interstate Highway
GA	120	120	NEWTON	Interstate Highway

State	Road Name	Route Sign	County Name	Description
GA	120	120	RICHMOND	Interstate Highway
GA	120	120	ROCKDALE	Interstate Highway
GA	120	120	TALIAFERRO	Interstate Highway
GA	120	120	WALTON	Interstate Highway
GA	120	120	WARREN	Interstate Highway
GA	124	124	DADE	Interstate Highway
GA	1285	1285	CLAYTON	Interstate Highway
GA	1285	1285	СОВВ	Interstate Highway
GA	1285	1285	DEKALB	Interstate Highway
GA	1285	1285	FULTON	Interstate Highway
GA	1 475	1475	BIBB	Interstate Highway
GA	1475	1475	MONROE	Interstate Highway
GA	I 516	I 516	СНАТНАМ	Interstate Highway
GA	1520	1520	RICHMOND	Interstate Highway
GA	1575	1575	CHEROKEE	Interstate Highway
GA	1575	1575	СОВВ	Interstate Highway
GA	1575	1575	PICKENS	Interstate Highway
GA	159	159	DADE	Interstate Highway
GA	1675	1675	CLAYTON	Interstate Highway
GA	1675	1675	DEKALB	Interstate Highway
GA	1675	1675	HENRY	Interstate Highway
GA	175	175	BARTOW	Interstate Highway
GA	175	175	BIBB	Interstate Highway
GA	175	175	BUTTS	Interstate Highway
GA	175	175	CATOOSA	Interstate Highway
GA	175	175	CHEROKEE	Interstate Highway
GA	175	175	CLAYTON	Interstate Highway
GA	175	175	COBB	Interstate Highway
GA	175	175	СООК	Interstate Highway
GA	175	175	CRAWFORD	Interstate Highway

State	Road Name	Route Sign	County Name	Description
GA	175	175	CRISP	Interstate Highway
GA	175	175	DOOLY	Interstate Highway
GA	175	175	FULTON	Interstate Highway
GA	175	175	GORDON	Interstate Highway
GA	175	175	HENRY	Interstate Highway
GA	175	175	HOUSTON	Interstate Highway
GA	175	175	LAMAR	Interstate Highway
GA	175	175	LOWNDES	Interstate Highway
GA	175	175	MONROE	Interstate Highway
GA	175	175	PEACH	Interstate Highway
GA	175	175	SPALDING	Interstate Highway
GA	175	175	TIFT	Interstate Highway
GA	175	175	TURNER	Interstate Highway
GA	175	175	WHITFIELD	Interstate Highway
GA	185	185	BANKS	Interstate Highway
GA	185	185	BARROW	Interstate Highway
GA	185	185	CLAYTON	Interstate Highway
GA	185	185	COWETA	Interstate Highway
GA	185	185	DEKALB	Interstate Highway
GA	185	185	FRANKLIN	Interstate Highway
GA	185	185	FULTON	Interstate Highway
GA	185	185	GWINNETT	Interstate Highway
GA	185	185	HARRIS	Interstate Highway
GA	185	185	HART	Interstate Highway
GA	185	185	JACKSON	Interstate Highway
GA	185	185	MERIWETHER	Interstate Highway
GA	185	185	TROUP	Interstate Highway
GA	195	195	BRYAN	Interstate Highway
GA	195	195	CAMDEN	Interstate Highway
GA	195	195	СНАТНАМ	Interstate Highway

State	Road Name	Route Sign	County Name	Description
GA	195	195	EFFINGHAM	Interstate Highway
GA	195	195	GLYNN	Interstate Highway
GA	195	195	LIBERTY	Interstate Highway
GA	195	195	MCINTOSH	Interstate Highway
GA	1985	1985	GWINNETT	Interstate Highway
GA	I 985	1985	HALL	Interstate Highway
GA	SR 16	SR 16	BUTTS	Arterial or Major Collector
GA	US 82	US 82	TIFT	Arterial or Major Collector
HI	IH1	IH1	HONOLULU	Interstate Highway
HI	QUEEN LILIUOKALANI FWY	IH1	HONOLULU	Interstate Highway
HI	IH2	IH2	HONOLULU	Interstate Highway
HI	I H201	I H201	HONOLULU	Interstate Highway
HI	TH3	IH3	HONOLULU	Interstate Highway
HI	ATKINSON DR		HONOLULU	Arterial or Major Collector
HI	AHUA ST		HONOLULU	Arterial or Major Collector
IA	l 129	I 129	WOODBURY	Interstate Highway
IA	1235	1235	POLK	Interstate Highway
IA	1280	1280	SCOTT	Interstate Highway
IA	129	129	FREMONT	Interstate Highway
IA	129	129	HARRISON	Interstate Highway
IA	129	129	MILLS	Interstate Highway
IA	129	129	MONONA	Interstate Highway
IA	129	129	POTTAWATTAMIE	Interstate Highway
IA	129	129	WOODBURY	Interstate Highway
IA	135	135	CERRO GORDO	Interstate Highway
IA	135	135	CLARKE	Interstate Highway
IA	135	135	DECATUR	Interstate Highway
IA	135	135	FRANKLIN	Interstate Highway
IA	135	135	HAMILTON	Interstate Highway
IA	135	135	POLK	Interstate Highway

State	Road Name	Route Sign	County Name	Description
IA	135	135	STORY	Interstate Highway
IA	135	135	WARREN	Interstate Highway
IA	135	135	WORTH	Interstate Highway
IA	135	135	WRIGHT	Interstate Highway
IA	1380	1380	BENTON	Interstate Highway
IA	1380	1380	BLACK HAWK	Interstate Highway
IA	1380	1380	BUCHANAN	Interstate Highway
IA	1380	1380	JOHNSON	Interstate Highway
IA	1380	1380	LINN	Interstate Highway
IA	1480	1480	POTTAWATTAMIE	Interstate Highway
IA	1680	1680	POTTAWATTAMIE	Interstate Highway
IA	174	174	SCOTT	Interstate Highway
IA	180	180	ADAIR	Interstate Highway
IA	180	180	CASS	Interstate Highway
IA	180	180	CEDAR	Interstate Highway
IA	180	180	DALLAS	Interstate Highway
IA	180	180	IOWA	Interstate Highway
IA	180	180	JASPER	Interstate Highway
IA	180	180	JOHNSON	Interstate Highway
IA	180	180	MADISON	Interstate Highway
IA	180	180	POLK	Interstate Highway
IA	180	180	POTTAWATTAMIE	Interstate Highway
IA	180	180	POWESHIEK	Interstate Highway
IA	180	180	SCOTT	Interstate Highway
IA	E SAN MARNAN DR		BLACK HAWK	Arterial or Major Collector
IA	TEXAS ST		BLACK HAWK	Arterial or Major Collector
ID	I 15	I 15	BANNOCK	Interstate Highway
ID	I 15	I 15	BINGHAM	Interstate Highway
ID	I 15	I 15	BONNEVILLE	Interstate Highway
ID	I 15	I 15	CLARK	Interstate Highway
			1	T T

State	Road Name	Route Sign	County Name	Description
ID	I 15	I 15	JEFFERSON	Interstate Highway
ID	115	I 15	ONEIDA	Interstate Highway
ID	I 184	I 184	ADA	Interstate Highway
ID	184	184	ADA	Interstate Highway
ID	184	184	CANYON	Interstate Highway
ID	184	184	CASSIA	Interstate Highway
ID	184	184	ELMORE	Interstate Highway
ID	184	184	GOODING	Interstate Highway
ID	184	184	JEROME	Interstate Highway
ID	184	184	MINIDOKA	Interstate Highway
ID	184	184	ONEIDA	Interstate Highway
ID	184	184	PAYETTE	Interstate Highway
ID	186	186	BANNOCK	Interstate Highway
ID	186	186	CASSIA	Interstate Highway
ID	186	186	POWER	Interstate Highway
ID	190	190	KOOTENAI	Interstate Highway
ID	190	190	SHOSHONE	Interstate Highway
IL	I 155	I 155	LOGAN	Interstate Highway
IL	I 155	I 155	TAZEWELL	Interstate Highway
IL	I 172	I 172	ADAMS	Interstate Highway
IL	I 172	I 172	PIKE	Interstate Highway
IL	I 180	I 180	BUREAU	Interstate Highway
IL	I 180	I 180	PUTNAM	Interstate Highway
IL	KENNEDY EXPY	I 190	СООК	Interstate Highway
IL	124	124	JOHNSON	Interstate Highway
IL	124	124	MASSAC	Interstate Highway
IL	124	124	WILLIAMSON	Interstate Highway
IL	1255	1255	MADISON	Interstate Highway
IL	1255	1255	MONROE	Interstate Highway
IL	1255	1255	ST. CLAIR	Interstate Highway

State	Road Name	Route Sign	County Name	Description
IL	1270	1270	MADISON	Interstate Highway
IL	1280	1280	ROCK ISLAND	Interstate Highway
IL	1290	1290	СООК	Interstate Highway
IL	1290	1290	DUPAGE	Interstate Highway
IL	1294	1294	СООК	Interstate Highway
IL	1294	1294	DUPAGE	Interstate Highway
IL	1294	1294	LAKE	Interstate Highway
IL	1355	1355	СООК	Interstate Highway
IL	1355	1355	DUPAGE	Interstate Highway
IL	1355	1355	WILL	Interstate Highway
IL	139	139	LASALLE	Interstate Highway
IL	139	139	LEE	Interstate Highway
IL	139	139	MARSHALL	Interstate Highway
IL	139	139	MCLEAN	Interstate Highway
IL	139	139	OGLE	Interstate Highway
IL	139	139	WINNEBAGO	Interstate Highway
IL	139	139	WOODFORD	Interstate Highway
IL	1474	1 474	PEORIA	Interstate Highway
IL	1474	1 474	TAZEWELL	Interstate Highway
IL	155	155	СООК	Interstate Highway
IL	155	155	DUPAGE	Interstate Highway
IL	155	155	GRUNDY	Interstate Highway
IL	155	155	LIVINGSTON	Interstate Highway
IL	155	155	LOGAN	Interstate Highway
IL	155	155	MACOUPIN	Interstate Highway
IL	155	155	MADISON	Interstate Highway
IL	155	155	MCLEAN	Interstate Highway
IL	155	155	MONTGOMERY	Interstate Highway
IL	155	155	SANGAMON	Interstate Highway
IL	155	155	ST. CLAIR	Interstate Highway

State	Road Name	Route Sign	County Name	Description
IL	155	155	WILL	Interstate Highway
IL	157	157	ALEXANDER	Interstate Highway
IL	157	157	CHAMPAIGN	Interstate Highway
IL	157	157	CLAY	Interstate Highway
IL	157	157	COLES	Interstate Highway
IL	157	157	СООК	Interstate Highway
IL	157	157	CUMBERLAND	Interstate Highway
IL	157	157	DOUGLAS	Interstate Highway
IL	157	157	EFFINGHAM	Interstate Highway
IL	157	157	FAYETTE	Interstate Highway
IL	157	157	FORD	Interstate Highway
IL	157	157	FRANKLIN	Interstate Highway
IL	157	157	IROQUOIS	Interstate Highway
IL	157	157	JEFFERSON	Interstate Highway
IL	157	157	JOHNSON	Interstate Highway
IL	157	157	KANKAKEE	Interstate Highway
IL	157	157	MARION	Interstate Highway
IL	157	157	PULASKI	Interstate Highway
IL	157	157	UNION	Interstate Highway
IL	157	157	WILL	Interstate Highway
IL	157	157	WILLIAMSON	Interstate Highway
IL	164	164	CLINTON	Interstate Highway
IL	164	164	JEFFERSON	Interstate Highway
IL	164	164	ST. CLAIR	Interstate Highway
IL	164	164	WASHINGTON	Interstate Highway
IL	164	164	WAYNE	Interstate Highway
IL	164	164	WHITE	Interstate Highway
IL	170	170	BOND	Interstate Highway
IL	170	170	CLARK	Interstate Highway
IL	170	170	CUMBERLAND	Interstate Highway
	1			1

State	Road Name	Route Sign	County Name	Description
IL	170	170	EFFINGHAM	Interstate Highway
IL	170	170	FAYETTE	Interstate Highway
IL	170	170	MADISON	Interstate Highway
IL	170	170	ST. CLAIR	Interstate Highway
IL	172	172	CHAMPAIGN	Interstate Highway
IL	172	172	MACON	Interstate Highway
IL	172	172	MORGAN	Interstate Highway
IL	172	172	PIATT	Interstate Highway
IL	172	172	PIKE	Interstate Highway
IL	172	172	SANGAMON	Interstate Highway
IL	172	172	SCOTT	Interstate Highway
IL	174	174	CHAMPAIGN	Interstate Highway
IL	174	174	DEWITT	Interstate Highway
IL	174	174	HENRY	Interstate Highway
IL	174	174	KNOX	Interstate Highway
IL	174	174	MCLEAN	Interstate Highway
IL	174	174	PEORIA	Interstate Highway
IL	174	174	PIATT	Interstate Highway
IL	174	174	ROCK ISLAND	Interstate Highway
IL	174	174	TAZEWELL	Interstate Highway
IL	174	174	VERMILION	Interstate Highway
IL	174	174	WOODFORD	Interstate Highway
IL	180	180	BUREAU	Interstate Highway
IL	180	180	СООК	Interstate Highway
IL	180	180	GRUNDY	Interstate Highway
IL	180	180	HENRY	Interstate Highway
IL	180	180	LASALLE	Interstate Highway
IL	180	180	ROCK ISLAND	Interstate Highway
IL	180	180	WILL	Interstate Highway
IL	188	188	СООК	Interstate Highway

State	Road Name	Route Sign	County Name	Description
IL	188	188	DEKALB	Interstate Highway
IL	188	188	DUPAGE	Interstate Highway
IL	188	188	KANE	Interstate Highway
IL	188	188	LEE	Interstate Highway
IL	188	188	OGLE	Interstate Highway
IL	188	188	ROCK ISLAND	Interstate Highway
IL	188	188	WHITESIDE	Interstate Highway
IL	190	190	BOONE	Interstate Highway
IL	190	190	СООК	Interstate Highway
IL	KENNEDY EXPY	190	СООК	Interstate Highway
IL	190	190	KANE	Interstate Highway
IL	190	190	MCHENRY	Interstate Highway
IL	190	190	WINNEBAGO	Interstate Highway
IL	KENNEDY EXPY	194	СООК	Interstate Highway
IL	194	194	СООК	Interstate Highway
IL	194	194	LAKE	Interstate Highway
IN	1265	1265	CLARK	Interstate Highway
IN	1265	1265	FLOYD	Interstate Highway
IN	1275	1275	DEARBORN	Interstate Highway
IN	1465	I 465	BOONE	Interstate Highway
IN	1465	1465	HAMILTON	Interstate Highway
IN	1465	1465	MARION	Interstate Highway
IN	1469	1469	ALLEN	Interstate Highway
IN	164	164	CRAWFORD	Interstate Highway
IN	164	164	DUBOIS	Interstate Highway
IN	164	164	FLOYD	Interstate Highway
IN	164	164	GIBSON	Interstate Highway
IN	164	164	HARRISON	Interstate Highway
IN	164	164	PERRY	Interstate Highway
IN	164	164	POSEY	Interstate Highway

State	Road Name	Route Sign	County Name	Description
IN	164	164	SPENCER	Interstate Highway
IN	164	164	VANDERBURGH	Interstate Highway
IN	164	164	WARRICK	Interstate Highway
IN	I 65	I 65	BARTHOLOMEW	Interstate Highway
IN	I 65	I 65	BOONE	Interstate Highway
IN	I 65	I 65	CLARK	Interstate Highway
IN	I 65	I 65	CLINTON	Interstate Highway
IN	I 65	I 65	HENDRICKS	Interstate Highway
IN	I 65	I 65	JACKSON	Interstate Highway
IN	I 65	I 65	JASPER	Interstate Highway
IN	I 65	I 65	JOHNSON	Interstate Highway
IN	I 65	I 65	LAKE	Interstate Highway
IN	I 65	I 65	MARION	Interstate Highway
IN	I 65	165	NEWTON	Interstate Highway
IN	I 65	I 65	SCOTT	Interstate Highway
IN	I 65	I 65	SHELBY	Interstate Highway
IN	I 65	I 65	TIPPECANOE	Interstate Highway
IN	I 65	I 65	WHITE	Interstate Highway
IN	I 69	I 69	ALLEN	Interstate Highway
IN	I 69	I 69	DAVIESS	Interstate Highway
IN	I 69	I 69	DEKALB	Interstate Highway
IN	169	I 69	DELAWARE	Interstate Highway
IN	169	I 69	GIBSON	Interstate Highway
IN	I 69	169	GRANT	Interstate Highway
IN	I 69	169	GREENE	Interstate Highway
IN	I 69	169	HAMILTON	Interstate Highway
IN	I 69	169	HUNTINGTON	Interstate Highway
IN	I 69	169	MADISON	Interstate Highway
IN	I 69	169	MARION	Interstate Highway
IN	I 69	169	MONROE	Interstate Highway
			1	

State	Road Name	Route Sign	County Name	Description
IN	I 69	169	PIKE	Interstate Highway
IN	I 69	169	STEUBEN	Interstate Highway
IN	I 69	169	VANDERBURGH	Interstate Highway
IN	169	169	WARRICK	Interstate Highway
IN	I 69	169	WELLS	Interstate Highway
IN	170	170	CLAY	Interstate Highway
IN	170	170	HANCOCK	Interstate Highway
IN	170	170	HENDRICKS	Interstate Highway
IN	170	170	HENRY	Interstate Highway
IN	170	170	MARION	Interstate Highway
IN	170	170	MORGAN	Interstate Highway
IN	170	170	PUTNAM	Interstate Highway
IN	170	170	VIGO	Interstate Highway
IN	170	170	WAYNE	Interstate Highway
IN	174	174	BOONE	Interstate Highway
IN	174	174	DEARBORN	Interstate Highway
IN	174	174	DECATUR	Interstate Highway
IN	174	174	FOUNTAIN	Interstate Highway
IN	174	174	FRANKLIN	Interstate Highway
IN	174	174	HENDRICKS	Interstate Highway
IN	174	174	MARION	Interstate Highway
IN	174	174	MONTGOMERY	Interstate Highway
IN	174	174	RIPLEY	Interstate Highway
IN	174	174	RUSH	Interstate Highway
IN	174	174	SHELBY	Interstate Highway
IN	174	174	VERMILLION	Interstate Highway
IN	180	180	ELKHART	Interstate Highway
IN	180	180	LAGRANGE	Interstate Highway
IN	180	180	LAKE	Interstate Highway
IN	180	180	LAPORTE	Interstate Highway
	1		1	

State	Road Name	Route Sign	County Name	Description
IN	180	180	PORTER	Interstate Highway
IN	180	180	ST. JOSEPH	Interstate Highway
IN	180	180	STEUBEN	Interstate Highway
IN	1865	1865	BOONE	Interstate Highway
IN	190	190	LAKE	Interstate Highway
IN	194	194	LAKE	Interstate Highway
IN	194	194	LAPORTE	Interstate Highway
IN	194	194	PORTER	Interstate Highway
IN	BINFORD BLVD		MARION	Interstate Highway
KS	l 135	I 135	HARVEY	Interstate Highway
KS	l 135	I 135	MCPHERSON	Interstate Highway
KS	l 135	I 135	SALINE	Interstate Highway
KS	l 135	I 135	SEDGWICK	Interstate Highway
KS	1235	1235	SEDGWICK	Interstate Highway
KS	1335	1335	LYON	Interstate Highway
KS	1335	1335	OSAGE	Interstate Highway
KS	1335	1335	SHAWNEE	Interstate Highway
KS	1335	1335	WABAUNSEE	Interstate Highway
KS	135	135	BUTLER	Interstate Highway
KS	135	135	CHASE	Interstate Highway
KS	135	135	COFFEY	Interstate Highway
KS	135	135	FRANKLIN	Interstate Highway
KS	135	135	JOHNSON	Interstate Highway
KS	135	135	LYON	Interstate Highway
KS	135	135	MIAMI	Interstate Highway
KS	135	135	OSAGE	Interstate Highway
KS	135	135	SEDGWICK	Interstate Highway
KS	135	135	SUMNER	Interstate Highway
KS	135	135	WYANDOTTE	Interstate Highway
KS	1435	1435	JOHNSON	Interstate Highway

State	Road Name	Route Sign	County Name	Description
KS	1435	1435	WYANDOTTE	Interstate Highway
KS	1470	1470	SHAWNEE	Interstate Highway
KS	1635	1635	JOHNSON	Interstate Highway
KS	1635	1635	WYANDOTTE	Interstate Highway
KS	1670	1670	WYANDOTTE	Interstate Highway
KS	170	170	DICKINSON	Interstate Highway
KS	170	170	DOUGLAS	Interstate Highway
KS	170	170	ELLIS	Interstate Highway
KS	170	170	ELLSWORTH	Interstate Highway
KS	170	170	GEARY	Interstate Highway
KS	170	170	GOVE	Interstate Highway
KS	170	170	LEAVENWORTH	Interstate Highway
KS	170	170	LINCOLN	Interstate Highway
KS	170	170	LOGAN	Interstate Highway
KS	170	170	RILEY	Interstate Highway
KS	170	170	RUSSELL	Interstate Highway
KS	170	170	SALINE	Interstate Highway
KS	170	170	SHAWNEE	Interstate Highway
KS	170	170	SHERMAN	Interstate Highway
KS	170	170	THOMAS	Interstate Highway
KS	170	170	TREGO	Interstate Highway
KS	170	170	WABAUNSEE	Interstate Highway
KS	170	170	WYANDOTTE	Interstate Highway
KS	SR 254	SR 254	SEDGWICK	Other Controlled Access Highway
KS	SR 5	SR 5	WYANDOTTE	Other Controlled Access Highway
KS	OLD TRAIL RD		HARVEY	Arterial or Major Collector
KS	N 3RD ST		WYANDOTTE	Arterial or Major Collector
KY	I 165	I 165	BUTLER	Interstate Highway
KY	I 165	I 165	DAVIESS	Interstate Highway

State	Road Name	Route Sign	County Name	Description
KY	I 165	I 165	OHIO	Interstate Highway
KY	I 165	I 165	WARREN	Interstate Highway
KY	I 169	I 169	CHRISTIAN	Interstate Highway
KY	I 169	I 169	HOPKINS	Interstate Highway
KY	124	124	CALDWELL	Interstate Highway
KY	124	124	CHRISTIAN	Interstate Highway
KY	124	124	LIVINGSTON	Interstate Highway
KY	124	124	LYON	Interstate Highway
KY	124	124	MARSHALL	Interstate Highway
KY	124	124	MCCRACKEN	Interstate Highway
KY	124	124	TRIGG	Interstate Highway
KY	1264	1264	JEFFERSON	Interstate Highway
KY	1265	1265	JEFFERSON	Interstate Highway
KY	1275	1275	BOONE	Interstate Highway
KY	1275	1275	CAMPBELL	Interstate Highway
KY	1275	1275	KENTON	Interstate Highway
KY	1471	1471	CAMPBELL	Interstate Highway
KY	164	164	BATH	Interstate Highway
KY	164	164	BOYD	Interstate Highway
KY	164	164	CARTER	Interstate Highway
KY	164	164	CLARK	Interstate Highway
KY	164	164	FAYETTE	Interstate Highway
KY	164	164	FRANKLIN	Interstate Highway
KY	164	164	JEFFERSON	Interstate Highway
KY	164	164	MONTGOMERY	Interstate Highway
KY	164	164	ROWAN	Interstate Highway
KY	164	164	SCOTT	Interstate Highway
KY	164	164	SHELBY	Interstate Highway
KY	164	164	WOODFORD	Interstate Highway
KY	165	165	BARREN	Interstate Highway

State	Road Name	Route Sign	County Name	Description
KY	165	165	BULLITT	Interstate Highway
KY	165	165	EDMONSON	Interstate Highway
KY	165	165	HARDIN	Interstate Highway
KY	165	165	HART	Interstate Highway
KY	165	165	JEFFERSON	Interstate Highway
KY	165	165	LARUE	Interstate Highway
KY	165	165	SIMPSON	Interstate Highway
KY	165	165	WARREN	Interstate Highway
KY	169	169	CALDWELL	Interstate Highway
KY	PURCHASE PKWY	169	FULTON	Interstate Highway
KY	JULIAN M CARROLL PURCHASE PKWY	169	GRAVES	Interstate Highway
KY	PURCHASE PKWY	169	GRAVES	Interstate Highway
KY	PENNYRILE PKWY	169	HENDERSON	Other Controlled Access Highway
KY	PURCHASE PKWY	I 69	HICKMAN	Interstate Highway
KY	PENNYRILE PKWY	I 69	HOPKINS	Interstate Highway
KY	169	169	HOPKINS	Interstate Highway
KY	I 69 NB	169	LYON	Interstate Highway
KY	169	169	LYON	Interstate Highway
KY	JULIAN M CARROLL PURCHASE PKWY	169	MARSHALL	Other Controlled Access Highway
KY	PENNYRILE PKWY	169	WEBSTER	Interstate Highway
KY	171	I 71	BOONE	Interstate Highway
KY	171	I 71	CARROLL	Interstate Highway
KY	171	I 71	GALLATIN	Interstate Highway
KY	171	I 71	HENRY	Interstate Highway
KY	171	I 71	JEFFERSON	Interstate Highway
KY	171	I 71	OLDHAM	Interstate Highway
KY	171	I 71	TRIMBLE	Interstate Highway
KY	175	175	BOONE	Interstate Highway
KY	175	175	FAYETTE	Interstate Highway

State	Road Name	Route Sign	County Name	Description
KY	175	175	GRANT	Interstate Highway
KY	175	175	KENTON	Interstate Highway
KY	175	175	LAUREL	Interstate Highway
KY	175	175	MADISON	Interstate Highway
KY	175	175	ROCKCASTLE	Interstate Highway
KY	175	175	SCOTT	Interstate Highway
KY	175	175	WHITLEY	Interstate Highway
KY	SR 53	SR 53	OLDHAM	Arterial or Major Collector
LA	I 10	I 10	ACADIA	Interstate Highway
LA	I 10	I 10	ASCENSION	Interstate Highway
LA	110	I 10	CALCASIEU	Interstate Highway
LA	I 10	I 10	EAST BATON ROUGE	Interstate Highway
LA	110	I 10	IBERVILLE	Interstate Highway
LA	110	I 10	JEFFERSON	Interstate Highway
LA	110	I 10	JEFFERSON DAVIS	Interstate Highway
LA	I 10	I 10	LAFAYETTE	Interstate Highway
LA	110	I 10	ORLEANS	Interstate Highway
LA	I 10	I 10	ST. CHARLES	Interstate Highway
LA	I 10	I 10	ST. JAMES	Interstate Highway
LA	110	I 10	ST. JOHN THE BAPTIST	Interstate Highway
LA	I 10	I 10	ST. MARTIN	Interstate Highway
LA	I 10	I 10	ST. TAMMANY	Interstate Highway
LA	I 10	I 10	WEST BATON ROUGE	Interstate Highway
LA	I 110	I 110	EAST BATON ROUGE	Interstate Highway
LA	l 12	l 12	EAST BATON ROUGE	Interstate Highway
LA	l 12	l 12	LIVINGSTON	Interstate Highway
LA	l 12	l 12	ST. TAMMANY	Interstate Highway
LA	l 12	l 12	TANGIPAHOA	Interstate Highway
LA	120	120	BIENVILLE	Interstate Highway
LA	120	120	BOSSIER	Interstate Highway

State	Road Name	Route Sign	County Name	Description
LA	120	120	CADDO	Interstate Highway
LA	120	120	LINCOLN	Interstate Highway
LA	120	120	MADISON	Interstate Highway
LA	120	120	OUACHITA	Interstate Highway
LA	120	120	RICHLAND	Interstate Highway
LA	120	120	WEBSTER	Interstate Highway
LA	I 210	1210	CALCASIEU	Interstate Highway
LA	1220	1220	BOSSIER	Interstate Highway
LA	1220	1220	CADDO	Interstate Highway
LA	I 310	1310	ST. CHARLES	Interstate Highway
LA	149	149	AVOYELLES	Interstate Highway
LA	149	149	CADDO	Interstate Highway
LA	149	149	DESOTO	Interstate Highway
LA	149	149	EVANGELINE	Interstate Highway
LA	149	149	LAFAYETTE	Interstate Highway
LA	149	149	NATCHITOCHES	Interstate Highway
LA	149	149	RAPIDES	Interstate Highway
LA	149	149	ST. LANDRY	Interstate Highway
LA	I 510	I 510	ORLEANS	Interstate Highway
LA	155	155	ORLEANS	Interstate Highway
LA	155	I 55	ST. JOHN THE BAPTIST	Interstate Highway
LA	155	155	ST. TAMMANY	Interstate Highway
LA	155	155	TANGIPAHOA	Interstate Highway
LA	159	159	ST. TAMMANY	Interstate Highway
LA	I 610	I 610	ORLEANS	Interstate Highway
LA	SR 21	SR 21	ST. TAMMANY	Arterial or Major Collector
LA	US 190 B	US 190 B	ST. TAMMANY	Arterial or Major Collector
LA	E BOSTON	US 190 B	ST. TAMMANY	Arterial or Major Collector
LA	US 80	US 80	CADDO	Arterial or Major Collector
LA	US 90 BUSINESS	US 90 B	JEFFERSON	Other Controlled Access Highway

State	Road Name	Route Sign	County Name	Description
LA	US 90 BUSINESS	US 90 B	ORLEANS	Other Controlled Access Highway
LA	PONCHARTRAIN EXPY	US 90 B	ORLEANS	Other Controlled Access Highway
LA	S FIREHOUSE RD		JEFFERSON	Local Road
LA	SERVICE RD		JEFFERSON	Local Road
LA	AIRLINE DR		JEFFERSON	Local Road
LA	AVONDALE GARDEN RD		JEFFERSON	Arterial or Major Collector
LA	N CAUSEWAY BLVD		JEFFERSON	Arterial or Major Collector
LA	ELYSIAN FIELDS RD		ORLEANS	Arterial or Major Collector
LA	RAMP		ORLEANS	Arterial or Major Collector
LA	TCHOUPITOULAS ST		ORLEANS	Arterial or Major Collector
MA	I 190	I 190	WORCESTER	Interstate Highway
MA	l 195	I 195	BRISTOL	Interstate Highway
MA	l 195	I 195	PLYMOUTH	Interstate Highway
MA	1290	1290	MIDDLESEX	Interstate Highway
MA	1290	1290	WORCESTER	Interstate Highway
MA	1291	I 291	HAMPDEN	Interstate Highway
MA	1295	1295	BRISTOL	Interstate Highway
MA	1391	1391	HAMPDEN	Interstate Highway
MA	1395	1395	WORCESTER	Interstate Highway
MA	1495	I 495	BRISTOL	Interstate Highway
MA	1495	1495	ESSEX	Interstate Highway
MA	1495	1495	MIDDLESEX	Interstate Highway
MA	1495	1495	NORFOLK	Interstate Highway
MA	1495	1495	PLYMOUTH	Interstate Highway
MA	1495	1495	WORCESTER	Interstate Highway
MA	184	184	WORCESTER	Interstate Highway
MA	MASSACHUSETTS TPKE	190	BERKSHIRE	Interstate Highway
MA	MASSACHUSETTS TPKE	190	HAMPDEN	Interstate Highway
MA	MASSACHUSETTS TPKE	190	MIDDLESEX	Interstate Highway

State	Road Name	Route Sign	County Name	Description
MA	MASSACHUSETTS TPKE	190	SUFFOLK	Interstate Highway
MA	MASSACHUSETTS TPKE	190	WORCESTER	Interstate Highway
MA	191	191	FRANKLIN	Interstate Highway
MA	191	191	HAMPDEN	Interstate Highway
MA	191	191	HAMPSHIRE	Interstate Highway
MA	193	193	ESSEX	Interstate Highway
MA	193	193	MIDDLESEX	Interstate Highway
MA	193	193	NORFOLK	Interstate Highway
MA	193	193	SUFFOLK	Interstate Highway
MA	I 93 N	193 N	MIDDLESEX	Interstate Highway
MA	I 93 N	193 N	SUFFOLK	Interstate Highway
MA	195	195	BRISTOL	Interstate Highway
MA	195	195	ESSEX	Interstate Highway
MA	195	195	MIDDLESEX	Interstate Highway
MA	195	195	NORFOLK	Interstate Highway
MA	MA 146	MA 146	WORCESTER	Other Controlled Access Highway
MA	MA 1A	MA 1A	SUFFOLK	Other Controlled Access Highway
MA	MA 2	MA 2	MIDDLESEX	Other Controlled Access Highway
MA	MA 2	MA 2	WORCESTER	Other Controlled Access Highway
MA	HARBORSIDE DR		SUFFOLK	Arterial or Major Collector
MD	I 195	I 195	ANNE ARUNDEL	Interstate Highway
MD	l 195	l 195	BALTIMORE	Interstate Highway
MD	1270	1270	FREDERICK	Interstate Highway
MD	1270	1270	MONTGOMERY	Interstate Highway
MD	I 270 - EXPRESS LANES	1270	MONTGOMERY	Interstate Highway
MD	1270 S	1270 S	MONTGOMERY	Interstate Highway
MD	1295	1295	PRINCE GEORGE'S	Interstate Highway
MD	1370	1370	MONTGOMERY	Interstate Highway

State	Road Name	Route Sign	County Name	Description
MD	1395	1395	BALTIMORE CITY	Interstate Highway
MD	1495	1495	MONTGOMERY	Interstate Highway
MD	1495	1495	PRINCE GEORGE'S	Interstate Highway
MD	168	168	ALLEGANY	Interstate Highway
MD	168	168	GARRETT	Interstate Highway
MD	168	168	WASHINGTON	Interstate Highway
MD	1695	1695	ANNE ARUNDEL	Interstate Highway
MD	1695	1695	BALTIMORE	Interstate Highway
MD	170	170	BALTIMORE	Interstate Highway
MD	170	170	BALTIMORE CITY	Interstate Highway
MD	170	170	CARROLL	Interstate Highway
MD	170	170	FREDERICK	Interstate Highway
MD	170	170	HOWARD	Interstate Highway
MD	170	170	WASHINGTON	Interstate Highway
MD	1795	1795	BALTIMORE	Interstate Highway
MD	181	181	WASHINGTON	Interstate Highway
MD	183	183	BALTIMORE	Interstate Highway
MD	JONES FALLS EXPY	183	BALTIMORE	Interstate Highway
MD	183	183	BALTIMORE CITY	Interstate Highway
MD	1895	1895	ANNE ARUNDEL	Interstate Highway
MD	1895	1895	BALTIMORE	Interstate Highway
MD	1895	1895	BALTIMORE CITY	Interstate Highway
MD	1895	1895	HOWARD	Interstate Highway
MD	195	195	BALTIMORE	Interstate Highway
MD	195	195	BALTIMORE CITY	Interstate Highway
MD	195	195	CECIL	Interstate Highway
MD	195	195	HARFORD	Interstate Highway
MD	195	195	HOWARD	Interstate Highway
MD	195	195	PRINCE GEORGE'S	Interstate Highway
MD	197	197	ANNE ARUNDEL	Interstate Highway
	I .	1	1	

State	Road Name	Route Sign	County Name	Description
MD	MD 100	MD 100	ANNE ARUNDEL	Other Controlled Access Highway
MD	MD 100	MD 100	HOWARD	Other Controlled Access Highway
MD	WATERLOO RD	MD 175	HOWARD	Arterial or Major Collector
MD	BALTIMORE-WASHINGTON PKWY	MD 295	ANNE ARUNDEL	Other Controlled Access Highway
MD	MD 995A	MD 995A	ANNE ARUNDEL	Arterial or Major Collector
MD	US 50	US 50	ANNE ARUNDEL	Other Controlled Access Highway
MD	US 50	US 50	PRINCE GEORGE'S	Interstate Highway
MD	US 50	US 50	QUEEN ANNE'S	Other Controlled Access Highway
MD	AVIATION BLVD		ANNE ARUNDEL	Arterial or Major Collector
MD	HANOVER ST		BALTIMORE CITY	Arterial or Major Collector
MD	I 270 - LOCAL LANES		MONTGOMERY	Interstate Highway
ME	I 195	I 195	YORK	Interstate Highway
ME	1295	1295	CUMBERLAND	Interstate Highway
ME	1295	1295	KENNEBEC	Interstate Highway
ME	1295	1295	SAGADAHOC	Interstate Highway
ME	1395	1395	PENOBSCOT	Interstate Highway
ME	195	195	ANDROSCOGGIN	Interstate Highway
ME	195	195	AROOSTOOK	Interstate Highway
ME	195	195	CUMBERLAND	Interstate Highway
ME	195	195	KENNEBEC	Interstate Highway
ME	195	195	PENOBSCOT	Interstate Highway
ME	195	195	SOMERSET	Interstate Highway
ME	195	195	WALDO	Interstate Highway
ME	195	195	YORK	Interstate Highway
ME	VETERANS MEMORIAL BRG		CUMBERLAND	Arterial or Major Collector
ME	MAINE MALL RD		CUMBERLAND	Arterial or Major Collector
ME	MAINE TURNPIKE APPROACH RD		CUMBERLAND	Other Controlled Access Highway

State	Road Name	Route Sign	County Name	Description
MI	I 194	I 194	CALHOUN	Interstate Highway
MI	I 196	I 196	ALLEGAN	Interstate Highway
MI	I 196	I 196	BERRIEN	Interstate Highway
MI	I 196	I 196	KENT	Interstate Highway
MI	I 196	I 196	OTTAWA	Interstate Highway
MI	I 196	I 196	VAN BUREN	Interstate Highway
MI	1275	1275	MONROE	Interstate Highway
MI	1275	1275	WAYNE	Interstate Highway
MI	1375	1375	WAYNE	Interstate Highway
MI	1475	1475	GENESEE	Interstate Highway
MI	1496	1496	EATON	Interstate Highway
MI	1496	I 496	INGHAM	Interstate Highway
MI	1675	1675	SAGINAW	Interstate Highway
MI	169	169	BRANCH	Interstate Highway
MI	169	169	CALHOUN	Interstate Highway
MI	169	169	CLINTON	Interstate Highway
MI	169	169	EATON	Interstate Highway
MI	169	169	GENESEE	Interstate Highway
MI	169	169	LAPEER	Interstate Highway
MI	169	169	SHIAWASSEE	Interstate Highway
MI	169	169	ST. CLAIR	Interstate Highway
MI	1696	1696	MACOMB	Interstate Highway
MI	1696	1696	OAKLAND	Interstate Highway
MI	175	175	ARENAC	Interstate Highway
MI	175	175	BAY	Interstate Highway
MI	175	175	CHEBOYGAN	Interstate Highway
MI	175	175	CHIPPEWA	Interstate Highway
MI	175	175	CRAWFORD	Interstate Highway
MI	175	175	EMMET	Interstate Highway
MI	175	175	GENESEE	Interstate Highway

State	Road Name	Route Sign	County Name	Description
MI	175	175	MACKINAC	Interstate Highway
MI	175	175	MONROE	Interstate Highway
MI	175	175	OAKLAND	Interstate Highway
MI	175	175	OGEMAW	Interstate Highway
MI	175	175	OTSEGO	Interstate Highway
MI	175	175	ROSCOMMON	Interstate Highway
MI	175	175	SAGINAW	Interstate Highway
MI	175	175	WAYNE	Interstate Highway
MI	194	194	BERRIEN	Interstate Highway
MI	194	194	CALHOUN	Interstate Highway
MI	194	194	JACKSON	Interstate Highway
MI	194	194	KALAMAZOO	Interstate Highway
MI	194	194	MACOMB	Interstate Highway
MI	194	194	ST. CLAIR	Interstate Highway
MI	194	194	VAN BUREN	Interstate Highway
MI	194	194	WASHTENAW	Interstate Highway
MI	194	194	WAYNE	Interstate Highway
MI	196	196	CLINTON	Interstate Highway
MI	196	196	EATON	Interstate Highway
MI	196	196	INGHAM	Interstate Highway
MI	196	196	IONIA	Interstate Highway
MI	196	196	KENT	Interstate Highway
MI	196	196	LIVINGSTON	Interstate Highway
MI	196	196	MUSKEGON	Interstate Highway
MI	196	196	OAKLAND	Interstate Highway
MI	196	196	OTTAWA	Interstate Highway
MI	196	196	WAYNE	Interstate Highway
MI	1296	US 131	KENT	Interstate Highway
MN	135	135	ANOKA	Interstate Highway
MN	135	135	CARLTON	Interstate Highway

State	Road Name	Route Sign	County Name	Description
MN	135	135	CHISAGO	Interstate Highway
MN	135	135	DAKOTA	Interstate Highway
MN	135	135	FREEBORN	Interstate Highway
MN	135	135	PINE	Interstate Highway
MN	135	135	RICE	Interstate Highway
MN	135	135	SCOTT	Interstate Highway
MN	135	135	ST. LOUIS	Interstate Highway
MN	135	135	STEELE	Interstate Highway
MN	135	135	WASHINGTON	Interstate Highway
MN	135E	135E	ANOKA	Interstate Highway
MN	135E	135E	DAKOTA	Interstate Highway
MN	135E	135E	RAMSEY	Interstate Highway
MN	135W	135W	ANOKA	Interstate Highway
MN	135W	135W	DAKOTA	Interstate Highway
MN	135W	135W	HENNEPIN	Interstate Highway
MN	135W	135W	RAMSEY	Interstate Highway
MN	1394	1394	HENNEPIN	Interstate Highway
MN	1494	1494	DAKOTA	Interstate Highway
MN	1494	1494	HENNEPIN	Interstate Highway
MN	I 494 NB	1494	HENNEPIN	Interstate Highway
MN	1494	1494	RAMSEY	Interstate Highway
MN	1494	1494	WASHINGTON	Interstate Highway
MN	1535	1535	ST. LOUIS	Interstate Highway
MN	1694	1694	ANOKA	Interstate Highway
MN	1694	1694	HENNEPIN	Interstate Highway
MN	1694	1694	RAMSEY	Interstate Highway
MN	1694	1694	WASHINGTON	Interstate Highway
MN	190	190	FARIBAULT	Interstate Highway
MN	190	190	FREEBORN	Interstate Highway
MN	190	190	JACKSON	Interstate Highway

State	Road Name	Route Sign	County Name	Description
MN	190	190	MARTIN	Interstate Highway
MN	190	190	MOWER	Interstate Highway
MN	190	190	NOBLES	Interstate Highway
MN	190	190	OLMSTED	Interstate Highway
MN	190	190	ROCK	Interstate Highway
MN	190	190	WINONA	Interstate Highway
MN	194	194	CLAY	Interstate Highway
MN	194	194	DOUGLAS	Interstate Highway
MN	194	194	GRANT	Interstate Highway
MN	194	194	HENNEPIN	Interstate Highway
MN	194	194	OTTER TAIL	Interstate Highway
MN	194	194	RAMSEY	Interstate Highway
MN	194	194	STEARNS	Interstate Highway
MN	194	194	TODD	Interstate Highway
MN	194	194	WASHINGTON	Interstate Highway
MN	194	194	WILKIN	Interstate Highway
MN	194	194	WRIGHT	Interstate Highway
МО	I 155	I 155	PEMISCOT	Interstate Highway
МО	I 170	I 170	ST. LOUIS	Interstate Highway
МО	1229	1229	ANDREW	Interstate Highway
МО	1229	1229	BUCHANAN	Interstate Highway
МО	1255	1255	ST. LOUIS	Interstate Highway
МО	1270	1270	ST. LOUIS	Interstate Highway
МО	1270	1270	ST. LOUIS CITY	Interstate Highway
МО	129	129	ANDREW	Interstate Highway
МО	129	129	ATCHISON	Interstate Highway
МО	129	129	BUCHANAN	Interstate Highway
МО	129	129	CLAY	Interstate Highway
МО	129	129	HOLT	Interstate Highway
МО	129	129	JACKSON	Interstate Highway

State	Road Name	Route Sign	County Name	Description
МО	129	129	PLATTE	Interstate Highway
МО	135	135	CALDWELL	Interstate Highway
МО	135	135	CLAY	Interstate Highway
МО	135	135	CLINTON	Interstate Highway
МО	135	135	DAVIESS	Interstate Highway
МО	135	135	DEKALB	Interstate Highway
МО	135	135	HARRISON	Interstate Highway
МО	135	135	JACKSON	Interstate Highway
МО	1435	1435	CLAY	Interstate Highway
МО	1435	1435	JACKSON	Interstate Highway
МО	1435	1435	PLATTE	Interstate Highway
МО	144	144	CRAWFORD	Interstate Highway
МО	144	144	FRANKLIN	Interstate Highway
МО	144	144	GREENE	Interstate Highway
МО	144	144	JASPER	Interstate Highway
МО	144	144	LACLEDE	Interstate Highway
МО	144	144	LAWRENCE	Interstate Highway
МО	144	144	NEWTON	Interstate Highway
МО	144	144	PHELPS	Interstate Highway
МО	144	144	PULASKI	Interstate Highway
МО	144	144	ST. LOUIS	Interstate Highway
МО	144	144	ST. LOUIS CITY	Interstate Highway
МО	144	144	WEBSTER	Interstate Highway
МО	1470	1470	JACKSON	Interstate Highway
МО	149	149	BARTON	Interstate Highway
МО	149	149	BATES	Interstate Highway
МО	149	149	CASS	Interstate Highway
МО	149	149	JACKSON	Interstate Highway
МО	149	149	JASPER	Interstate Highway
МО	149	149	MCDONALD	Interstate Highway

State	Road Name	Route Sign	County Name	Description
МО	149	149	NEWTON	Interstate Highway
МО	149	149	VERNON	Interstate Highway
МО	155	155	CAPE GIRARDEAU	Interstate Highway
МО	155	155	JEFFERSON	Interstate Highway
МО	155	155	NEW MADRID	Interstate Highway
МО	155	155	PEMISCOT	Interstate Highway
МО	155	155	PERRY	Interstate Highway
МО	155	155	SCOTT	Interstate Highway
МО	155	155	ST. LOUIS	Interstate Highway
МО	155	155	ST. LOUIS CITY	Interstate Highway
МО	164	155	ST. LOUIS CITY	Interstate Highway
МО	155	155	STE. GENEVIEVE	Interstate Highway
МО	157	157	MISSISSIPPI	Interstate Highway
МО	157	157	SCOTT	Interstate Highway
МО	1635	1635	PLATTE	Interstate Highway
МО	164	164	ST. CHARLES	Interstate Highway
МО	164	164	ST. LOUIS	Interstate Highway
МО	164	164	ST. LOUIS CITY	Interstate Highway
МО	1670	1670	JACKSON	Interstate Highway
МО	170	170	BOONE	Interstate Highway
МО	170	170	CALLAWAY	Interstate Highway
МО	170	170	COOPER	Interstate Highway
МО	170	170	JACKSON	Interstate Highway
МО	170	170	LAFAYETTE	Interstate Highway
МО	170	170	MONTGOMERY	Interstate Highway
МО	170	170	SALINE	Interstate Highway
МО	170	170	ST. CHARLES	Interstate Highway
МО	170	170	ST. LOUIS	Interstate Highway
МО	170	170	ST. LOUIS CITY	Interstate Highway
МО	170	170	WARREN	Interstate Highway
	1			

State	Road Name	Route Sign	County Name	Description
МО	172	172	MARION	Interstate Highway
МО	US 71	US 71	JACKSON	Other Controlled Access Highway
МО	JAMES RD		MARION	Arterial or Major Collector
MS	110	I 10	HANCOCK	Interstate Highway
MS	110	I 10	HARRISON	Interstate Highway
MS	I 10	I 10	JACKSON	Interstate Highway
MS	I 110	I 110	HARRISON	Interstate Highway
MS	120	120	HINDS	Interstate Highway
MS	120	120	LAUDERDALE	Interstate Highway
MS	120	120	NEWTON	Interstate Highway
MS	120	120	RANKIN	Interstate Highway
MS	120	120	SCOTT	Interstate Highway
MS	120	120	WARREN	Interstate Highway
MS	122	122	BENTON	Interstate Highway
MS	122	122	ITAWAMBA	Interstate Highway
MS	122	122	LEE	Interstate Highway
MS	122	122	MARSHALL	Interstate Highway
MS	122	122	PONTOTOC	Interstate Highway
MS	122	122	UNION	Interstate Highway
MS	1220	1220	HINDS	Interstate Highway
MS	1220	1220	MADISON	Interstate Highway
MS	1269	1269	DESOTO	Interstate Highway
MS	1269	1269	MARSHALL	Interstate Highway
MS	155	155	CARROLL	Interstate Highway
MS	155	155	СОРІАН	Interstate Highway
MS	155	155	DESOTO	Interstate Highway
MS	155	155	GRENADA	Interstate Highway
MS	155	155	HINDS	Interstate Highway
MS	155	155	HOLMES	Interstate Highway
MS	155	155	LINCOLN	Interstate Highway

State	Road Name	Route Sign	County Name	Description
MS	155	155	MADISON	Interstate Highway
MS	155	155	MONTGOMERY	Interstate Highway
MS	155	155	PANOLA	Interstate Highway
MS	155	155	PIKE	Interstate Highway
MS	155	155	RANKIN	Interstate Highway
MS	155	155	TATE	Interstate Highway
MS	155	155	YALOBUSHA	Interstate Highway
MS	155	155	YAZOO	Interstate Highway
MS	159	159	CLARKE	Interstate Highway
MS	159	159	FORREST	Interstate Highway
MS	159	159	JASPER	Interstate Highway
MS	159	159	JONES	Interstate Highway
MS	159	159	LAMAR	Interstate Highway
MS	159	159	LAUDERDALE	Interstate Highway
MS	159	159	PEARL RIVER	Interstate Highway
MS	165	165	HINDS	Interstate Highway
MS	165	165	SCOTT	Interstate Highway
MS	169	169	DESOTO	Interstate Highway
MS	CANAL RD		HARRISON	Arterial or Major Collector
MS	FORTIFICATION ST		HINDS	Arterial or Major Collector
MT	I 115	I 115	SILVER BOW	Interstate Highway
MT	I 15	I 15	BEAVERHEAD	Interstate Highway
MT	I 15	I 15	CASCADE	Interstate Highway
MT	I 15	I 15	JEFFERSON	Interstate Highway
MT	I 15	I 15	LEWIS AND CLARK	Interstate Highway
MT	I 15	I 15	MADISON	Interstate Highway
MT	I 15	I 15	PONDERA	Interstate Highway
MT	I 15	I 15	SILVER BOW	Interstate Highway
MT	I 15	I 15	TETON	Interstate Highway
MT	l 15	I 15	TOOLE	Interstate Highway

State	Road Name	Route Sign	County Name	Description
MT	1315	I 315	CASCADE	Interstate Highway
MT	190	190	BIG HORN	Interstate Highway
MT	190	190	BROADWATER	Interstate Highway
MT	190	190	DEER LODGE	Interstate Highway
MT	190	190	GALLATIN	Interstate Highway
MT	190	190	GRANITE	Interstate Highway
MT	190	190	JEFFERSON	Interstate Highway
MT	190	190	MINERAL	Interstate Highway
MT	190	190	MISSOULA	Interstate Highway
MT	190	190	PARK	Interstate Highway
MT	190	190	POWELL	Interstate Highway
MT	190	190	SILVER BOW	Interstate Highway
MT	190	190	STILLWATER	Interstate Highway
MT	190	190	SWEET GRASS	Interstate Highway
MT	190	190	YELLOWSTONE	Interstate Highway
MT	194	194	CUSTER	Interstate Highway
MT	194	194	DAWSON	Interstate Highway
MT	194	194	PRAIRIE	Interstate Highway
MT	194	194	ROSEBUD	Interstate Highway
MT	194	194	TREASURE	Interstate Highway
MT	194	194	WIBAUX	Interstate Highway
MT	194	194	YELLOWSTONE	Interstate Highway
NC	JOHN JAY BURNEY JR FWY	I 140	BRUNSWICK	Interstate Highway
NC	JOHN JAY BURNEY JR FWY	I 140	NEW HANOVER	Interstate Highway
NC	1240	1240	BUNCOMBE	Interstate Highway
NC	126	126	BUNCOMBE	Interstate Highway
NC	126	126	HENDERSON	Interstate Highway
NC	126	126	MADISON	Interstate Highway
NC	126	126	POLK	Interstate Highway
NC	1277	1277	MECKLENBURG	Interstate Highway

State	Road Name	Route Sign	County Name	Description
NC	1285	1285	FORSYTH	Interstate Highway
NC	1295	I 295	CUMBERLAND	Interstate Highway
NC	140	140	ALAMANCE	Interstate Highway
NC	140	140	BUNCOMBE	Interstate Highway
NC	140	140	BURKE	Interstate Highway
NC	140	140	CATAWBA	Interstate Highway
NC	140	140	DAVIE	Interstate Highway
NC	140	140	DUPLIN	Interstate Highway
NC	140	140	DURHAM	Interstate Highway
NC	140	I 40	FORSYTH	Interstate Highway
NC	140	I 40	GUILFORD	Interstate Highway
NC	140	140	HAYWOOD	Interstate Highway
NC	140	140	IREDELL	Interstate Highway
NC	140	I 40	JOHNSTON	Interstate Highway
NC	140	140	MCDOWELL	Interstate Highway
NC	140	140	NEW HANOVER	Interstate Highway
NC	140	140	ORANGE	Interstate Highway
NC	140	140	PENDER	Interstate Highway
NC	140	140	SAMPSON	Interstate Highway
NC	140	140	WAKE	Interstate Highway
NC	I 40 BUSINESS	I 40 B	FORSYTH	Other Controlled Access Highway
NC	1440	1440	WAKE	Interstate Highway
NC	CHARLOTTE BELTWAY	I 485	MECKLENBURG	Interstate Highway
NC	1540	1540	DURHAM	Interstate Highway
NC	1540	1540	WAKE	Interstate Highway
NC	173	173	GUILFORD	Interstate Highway
NC	173	173	MONTGOMERY	Interstate Highway
NC	173	173	RANDOLPH	Interstate Highway
NC	173	173	RICHMOND	Interstate Highway
NC	173	173	ROCKINGHAM	Interstate Highway

State	Road Name	Route Sign	County Name	Description
NC	174	174	FORSYTH	Interstate Highway
NC	174	174	GUILFORD	Interstate Highway
NC	174	174	RANDOLPH	Interstate Highway
NC	174	174	ROBESON	Interstate Highway
NC	174	174	SURRY	Interstate Highway
NC	177	177	IREDELL	Interstate Highway
NC	177	177	MECKLENBURG	Interstate Highway
NC	177	177	SURRY	Interstate Highway
NC	177	177	YADKIN	Interstate Highway
NC	1785	1785	GUILFORD	Interstate Highway
NC	1795	1795	WAYNE	Interstate Highway
NC	1795	1795	WILSON	Interstate Highway
NC	1840	1840	GUILFORD	Interstate Highway
NC	185	185	CABARRUS	Interstate Highway
NC	185	185	CLEVELAND	Interstate Highway
NC	185	185	DAVIDSON	Interstate Highway
NC	185	185	DURHAM	Interstate Highway
NC	185	185	GASTON	Interstate Highway
NC	185	185	GRANVILLE	Interstate Highway
NC	185	185	GUILFORD	Interstate Highway
NC	185	I 85	MECKLENBURG	Interstate Highway
NC	185	I 85	ORANGE	Interstate Highway
NC	185	185	RANDOLPH	Interstate Highway
NC	185	185	ROWAN	Interstate Highway
NC	185	185	VANCE	Interstate Highway
NC	185	185	WARREN	Interstate Highway
NC	187	187	WAKE	Interstate Highway
NC	195	195	CUMBERLAND	Interstate Highway
NC	195	195	HALIFAX	Interstate Highway
NC	195	195	HARNETT	Interstate Highway
	1			

State	Road Name	Route Sign	County Name	Description
NC	195	195	JOHNSTON	Interstate Highway
NC	195	195	NASH	Interstate Highway
NC	195	195	NORTHAMPTON	Interstate Highway
NC	195	195	ROBESON	Interstate Highway
NC	195	195	WILSON	Interstate Highway
NC	WEST MARKET ST	NC 1008	GUILFORD	Arterial or Major Collector
NC	GALLIMORE DAIRY RD	NC 1556	GUILFORD	Arterial or Major Collector
NC	BRAGG BLVD	NC 24	CUMBERLAND	Arterial or Major Collector
NC	NC 24	NC 24	CUMBERLAND	Other Controlled Access Highway
NC	NC 68	NC 68	GUILFORD	Arterial or Major Collector
NC	BRAGG BLVD	SR 24	CUMBERLAND	Arterial or Major Collector
NC	US 1	US 1	WAKE	Other Controlled Access Highway
NC	US 17	US 17	BRUNSWICK	Arterial or Major Collector
NC	US 17	US 17	NEW HANOVER	Interstate Highway
NC	US 19	US 19	BUNCOMBE	Other Controlled Access Highway
NC	FREEMAN MILL RD	US 220	GUILFORD	Other Controlled Access Highway
NC	US 220	US 220	GUILFORD	Other Controlled Access Highway
NC	US 29	US 29	GUILFORD	Other Controlled Access Highway
NC	O HENRY BLVD	US 29	GUILFORD	Other Controlled Access Highway
NC	MLK JR DR	US 311	FORSYTH	Arterial or Major Collector
NC	US 421	US 421	NEW HANOVER	Arterial or Major Collector
NC	CAROLINA BEACH RD	US 421	NEW HANOVER	Arterial or Major Collector
NC	US 52	US 52	FORSYTH	Other Controlled Access Highway
NC	US 70	US 70	JOHNSTON	Arterial or Major Collector
NC	US 70 BYPASS	US 70 P	JOHNSTON	Arterial or Major Collector
NC	INDEPENDENCE BLVD	US 74	MECKLENBURG	Arterial or Major Collector

State	Road Name	Route Sign	County Name	Description
NC	US 74	US 74	ROBESON	Interstate Highway
NC	US 74 ALTERNATE	US 74 A	BUNCOMBE	Arterial or Major Collector
NC	US 76	US 76	BRUNSWICK	Other Controlled Access Highway
NC	US 76	US 76	NEW HANOVER	Other Controlled Access Highway
NC	RANDOLPH ST		CUMBERLAND	Arterial or Major Collector
NC	N BREVARD ST		MECKLENBURG	Arterial or Major Collector
NC	FRONT ST		NEW HANOVER	Arterial or Major Collector
ND	l 194	I 194	MORTON	Interstate Highway
ND	129	129	CASS	Interstate Highway
ND	129	129	GRAND FORKS	Interstate Highway
ND	129	129	PEMBINA	Interstate Highway
ND	129	129	RICHLAND	Interstate Highway
ND	129	129	TRAILL	Interstate Highway
ND	129	129	WALSH	Interstate Highway
ND	194	194	BARNES	Interstate Highway
ND	194	194	BILLINGS	Interstate Highway
ND	194	194	BURLEIGH	Interstate Highway
ND	194	194	CASS	Interstate Highway
ND	194	194	GOLDEN VALLEY	Interstate Highway
ND	194	194	KIDDER	Interstate Highway
ND	194	194	MORTON	Interstate Highway
ND	194	194	STARK	Interstate Highway
ND	194	194	STUTSMAN	Interstate Highway
ND	US 2	US 2	GRAND FORKS	Arterial or Major Collector
NE	I 129	l 129	DAKOTA	Interstate Highway
NE	I 180	I 180	LANCASTER	Interstate Highway
NE	1480	1480	DOUGLAS	Interstate Highway
NE	1680	1680	DOUGLAS	Interstate Highway
NE	176	176	DEUEL	Interstate Highway

State	Road Name	Route Sign	County Name	Description
NE	180	180	BUFFALO	Interstate Highway
NE	180	180	CASS	Interstate Highway
NE	180	180	CHEYENNE	Interstate Highway
NE	180	180	DAWSON	Interstate Highway
NE	180	180	DEUEL	Interstate Highway
NE	180	180	DOUGLAS	Interstate Highway
NE	180	180	HALL	Interstate Highway
NE	180	180	HAMILTON	Interstate Highway
NE	180	180	KEITH	Interstate Highway
NE	180	180	KIMBALL	Interstate Highway
NE	180	180	LANCASTER	Interstate Highway
NE	180	180	LINCOLN	Interstate Highway
NE	180	180	SARPY	Interstate Highway
NE	180	180	SEWARD	Interstate Highway
NE	180	180	YORK	Interstate Highway
NH	1293	1293	HILLSBOROUGH	Interstate Highway
NH	F E EVERETT TPKE	1293	HILLSBOROUGH	Interstate Highway
NH	F E EVERETT TPKE	1293	MERRIMACK	Interstate Highway
NH	1393	1393	MERRIMACK	Interstate Highway
NH	189	189	GRAFTON	Interstate Highway
NH	189	189	MERRIMACK	Interstate Highway
NH	189	189	SULLIVAN	Interstate Highway
NH	193	193	BELKNAP	Interstate Highway
NH	193	193	GRAFTON	Interstate Highway
NH	193	193	HILLSBOROUGH	Interstate Highway
NH	F E EVERETT TPKE	193	MERRIMACK	Interstate Highway
NH	193	193	MERRIMACK	Interstate Highway
NH	193	193	ROCKINGHAM	Interstate Highway
NH	BLUE STAR TPKE	195	ROCKINGHAM	Interstate Highway
NJ	I 195	I 195	MERCER	Interstate Highway

State	Road Name	Route Sign	County Name	Description
NJ	I 195	I 195	MONMOUTH	Interstate Highway
NJ	I 195	I 195	OCEAN	Interstate Highway
NJ	1278	1278	UNION	Interstate Highway
NJ	1280	1280	ESSEX	Interstate Highway
NJ	1280	1280	HUDSON	Interstate Highway
NJ	1280	1280	MORRIS	Interstate Highway
NJ	1287	1287	BERGEN	Interstate Highway
NJ	1287	1287	MIDDLESEX	Interstate Highway
NJ	1287	1287	MORRIS	Interstate Highway
NJ	1287	1287	PASSAIC	Interstate Highway
NJ	1287	1287	SOMERSET	Interstate Highway
NJ	1295	1295	BURLINGTON	Interstate Highway
NJ	1295	1295	CAMDEN	Interstate Highway
NJ	1295	1295	GLOUCESTER	Interstate Highway
NJ	1295	1295	MERCER	Interstate Highway
NJ	1295	1295	SALEM	Interstate Highway
NJ	1676	1676	CAMDEN	Interstate Highway
	I 676 - BEN FRANKLIN BRG TOLL			
NJ	PLAZA	1676	CAMDEN	Interstate Highway
NJ	NORTH-SOUTH FWY	176	CAMDEN	Interstate Highway
NJ	176	176	CAMDEN	Interstate Highway
NJ	178	178	ESSEX	Interstate Highway
NJ	NEWARK BAY BRIDGE	178	ESSEX	Interstate Highway
NJ	I 78 - NEWARK EB TOLL PLAZA	178	ESSEX	Interstate Highway
NJ	NEWARK BAY BRIDGE	178	HUDSON	Interstate Highway
NJ	178	178	HUDSON	Interstate Highway
NJ	HOLLAND TUNNEL	178	HUDSON	Interstate Highway
NJ	178	178	HUNTERDON	Interstate Highway
NJ	178	178	SOMERSET	Interstate Highway
NJ	178	178	UNION	Interstate Highway
NJ	178	178	WARREN	Interstate Highway

State	Road Name	Route Sign	County Name	Description
NJ	180	180	BERGEN	Interstate Highway
NJ	180	180	ESSEX	Interstate Highway
NJ	180	180	MORRIS	Interstate Highway
NJ	180 - LOCAL LANES	180	MORRIS	Interstate Highway
NJ	180 - EXPRESS LANES	180	MORRIS	Interstate Highway
NJ	180	180	PASSAIC	Interstate Highway
NJ	180	180	SUSSEX	Interstate Highway
NJ	180	180	WARREN	Interstate Highway
NJ	195 EXT - LOCAL LANES	195	BERGEN	Interstate Highway
NJ	NEW JERSEY TPKE - EASTERN SPUR	195	BERGEN	Interstate Highway
NJ	I 95 NB APPROACH to I 80	195	BERGEN	Interstate Highway
NJ	NEW JERSEY TPKE - WESTERN SPUR	195	BERGEN	Interstate Highway
NJ	NEW JERSEY TPKE - I 95 EXT	195	BERGEN	Interstate Highway
NJ	I 95 EXT - EXPRESS LANES	195	BERGEN	Interstate Highway
	GEORGE WASHINGTON BRG -			
NJ	LOWER DECK APPROACH	195	BERGEN	Interstate Highway
NJ	GEORGE WASHINGTON BRG - LOWER DECK	195	BERGEN	Interstate Highway
NJ	GEORGE WASHINGTON BRG - UPPER DECK	195	BERGEN	Interstate Highway
NJ	GEORGE WASHINGTON BRG - UPPER DECK APPROACH	195	BERGEN	Interstate Highway
NJ	NEW JERSEY TPKE	195	BURLINGTON	Interstate Highway
NJ	195	195	BURLINGTON	Interstate Highway
NJ	NEW JERSEY TPKE	195	ESSEX	Interstate Highway
NJ	NEW JERSEY TPKE - EASTERN SPUR	195	ESSEX	Interstate Highway
NJ	NEW JERSEY TPKE - WESTERN SPUR	195	ESSEX	Interstate Highway
NJ	NEW JERSEY TPKE - EASTERN SPUR	195	HUDSON	Interstate Highway
NJ	NEW JERSEY TPKE - WESTERN SPUR	195	HUDSON	Interstate Highway
NJ	NEW JERSEY TPKE	195	MERCER	Interstate Highway
NJ	NEW JERSEY TPKE	195	MIDDLESEX	Interstate Highway
NJ	NEW JERSEY TPKE	195	UNION	Interstate Highway

State	Road Name	Route Sign	County Name	Description
NJ	NJ 29	NJ 29	MERCER	Other Controlled Access Highway
NJ	US 1 - LOCAL LANES	US 1	ESSEX	Other Controlled Access Highway
NJ	US 1	US 1	MERCER	Other Controlled Access Highway
NJ	176 CONNECTOR		CAMDEN	Other Controlled Access Highway
NM	I 10	I 10	DOÑA ANA	Interstate Highway
NM	I 10	I 10	GRANT	Interstate Highway
NM	I 10	I 10	HIDALGO	Interstate Highway
NM	I 10	I 10	LUNA	Interstate Highway
NM	125	125	BERNALILLO	Interstate Highway
NM	125	125	COLFAX	Interstate Highway
NM	125	125	DOÑA ANA	Interstate Highway
NM	125	125	MORA	Interstate Highway
NM	125	125	SAN MIGUEL	Interstate Highway
NM	125	125	SANDOVAL	Interstate Highway
NM	125	125	SANTA FE	Interstate Highway
NM	125	125	SIERRA	Interstate Highway
NM	125	125	SOCORRO	Interstate Highway
NM	125	125	VALENCIA	Interstate Highway
NM	140	140	BERNALILLO	Interstate Highway
NM	140	140	CIBOLA	Interstate Highway
NM	140	140	GUADALUPE	Interstate Highway
NM	140	140	MCKINLEY	Interstate Highway
NM	140	140	QUAY	Interstate Highway
NM	140	140	SANTA FE	Interstate Highway
NM	140	140	TORRANCE	Interstate Highway
NM	SUNPORT BLVD		BERNALILLO	Arterial or Major Collector
NV		l 11	CLARK	Interstate Highway
NV	l 15	I 15	CLARK	Interstate Highway

State	Road Name	Route Sign	County Name	Description
NV	1215	1215	CLARK	Interstate Highway
NV	1515	1515	CLARK	Interstate Highway
NV	1580	1580	CARSON CITY	Interstate Highway
NV	1580	1580	WASHOE	Interstate Highway
NV	180	180	CHURCHILL	Interstate Highway
NV	180	180	ELKO	Interstate Highway
NV	180	180	EUREKA	Interstate Highway
NV	180	180	HUMBOLDT	Interstate Highway
NV	180	180	LANDER	Interstate Highway
NV	180	180	LYON	Interstate Highway
NV	180	180	PERSHING	Interstate Highway
NV	180	180	STOREY	Interstate Highway
NV	180	180	WASHOE	Interstate Highway
NV	US 93	US 93	CLARK	Interstate Highway
NV	US 95	US 95	CLARK	Other Controlled Access Highway
NY	NIAGARA THWY	I 190	ERIE	Interstate Highway
NY	NIAGARA EXPY	I 190	NIAGARA	Interstate Highway
NY	1278	1278	BRONX	Interstate Highway
NY	RFK TRIBOROUGH BRG	1278	BRONX	Interstate Highway
NY	GOWANUS EXPY	1278	KINGS	Interstate Highway
NY	BROOKLYN-QUEENS EXPY	1278	KINGS	Interstate Highway
NY	VERRAZANO-NARROWS BRG - UPPER DECK APPROACH LANE	1278	KINGS	Interstate Highway
NY	VERRAZANO-NARROWS BRG - UPPER DECK	1278	KINGS	Interstate Highway
NY	RFK TRIBOROUGH BRG	1278	NEW YORK	Interstate Highway
NY	RFK TRIBOROUGH BRG	1278	QUEENS	Interstate Highway
NY	BROOKLYN-QUEENS EXPY	1278	QUEENS	Interstate Highway
NY	GRAND CENTRAL PKWY	1278	QUEENS	Interstate Highway
NY	1278	1278	RICHMOND	Interstate Highway

State	Road Name	Route Sign	County Name	Description
NY	VERRAZANO-NARROWS BRG - UPPER DECK APPROACH LANE	1278	RICHMOND	Interstate Highway
NY	VERRAZANO-NARROWS BRG - LOWER DECK APPROACH LANE	1278	RICHMOND	Interstate Highway
NY	VERRAZANO-NARROWS BRG - UPPER DECK	1278	RICHMOND	Interstate Highway
NY	1287	1287	ROCKLAND	Interstate Highway
NY	CROSS-WESTCHESTER EXPY	1287	WESTCHESTER	Interstate Highway
NY	1290	1290	ERIE	Interstate Highway
NY	CLEARVIEW EXPY	1295	BRONX	Interstate Highway
NY	THROGS NECK BRG	1295	BRONX	Interstate Highway
NY	CLEARVIEW EXPY	1295	QUEENS	Interstate Highway
NY	THROGS NECK BRG	1295	QUEENS	Interstate Highway
NY	GENESEE EXPY	1390	LIVINGSTON	Interstate Highway
NY	GENESEE EXPY	1390	MONROE	Interstate Highway
NY	ROCHESTER OUTER LP	1390	MONROE	Interstate Highway
NY	GENESEE EXPY	1390	STEUBEN	Interstate Highway
NY	BROOKLYN-BATTERY TUNNEL	1478	KINGS	Interstate Highway
NY	BROOKLYN-BATTERY TUNNEL	1478	NEW YORK	Interstate Highway
NY	I 481	I 481	ONONDAGA	Interstate Highway
NY	1490	1490	GENESEE	Interstate Highway
NY	1490	1490	MONROE	Interstate Highway
NY	1490	1490	ONTARIO	Interstate Highway
NY	LONG ISLAND EXPY	1495	NASSAU	Interstate Highway
NY	QUEENS-MIDTOWN TUNNEL	1495	NEW YORK	Interstate Highway
NY	HORACE HARDING EXPY	1495	QUEENS	Interstate Highway
NY	QUEENS-MIDTOWN EXPY	1495	QUEENS	Interstate Highway
NY	QUEENS-MIDTOWN TUNNEL	1495	QUEENS	Interstate Highway
NY	LONG ISLAND EXPY	1495	SUFFOLK	Interstate Highway
NY	1590	1590	MONROE	Interstate Highway
NY	BRONX-WHITESTONE BRG	1678	BRONX	Interstate Highway
NY	1678	1678	BRONX	Interstate Highway
INI	10/0	10/0	DUINA	iliterstate mgliway

State	Road Name	Route Sign	County Name	Description
NY	1678	1678	QUEENS	Interstate Highway
NY	BRONX-WHITESTONE BRG	1678	QUEENS	Interstate Highway
NY	1684	1684	PUTNAM	Interstate Highway
NY	1684	1684	WESTCHESTER	Interstate Highway
NY	1690	1690	ONONDAGA	Interstate Highway
NY	THROGS NECK EXPY	1695	BRONX	Interstate Highway
NY	HOLLAND TUNNEL	178	NEW YORK	Interstate Highway
NY	1781	I 781	JEFFERSON	Interstate Highway
VY	1787	1787	ALBANY	Interstate Highway
				Other Controlled Access
NY	1787	1787	RENSSELAER	Highway
NY	1790	1790	ONEIDA	Interstate Highway
NΥ	181	I 81	BROOME	Interstate Highway
NΥ	181	181	CORTLAND	Interstate Highway
NΥ	I 81	I81	JEFFERSON	Interstate Highway
NY	I 81	I 81	ONONDAGA	Interstate Highway
NY	I 81	I 81	OSWEGO	Interstate Highway
NY	184	184	DUTCHESS	Interstate Highway
NY	184	184	ORANGE	Interstate Highway
NY	184	184	PUTNAM	Interstate Highway
NY	SOUTHERN TIER EXPY	186	ALLEGANY	Interstate Highway
NY	QUICKWAY	186	BROOME	Interstate Highway
NY	SOUTHERN TIER EXPY	186	CATTARAUGUS	Interstate Highway
NY	SOUTHERN TIER EXPY	186	CHAUTAUQUA	Interstate Highway
NIV	COLITIEDALTIED EVDV	100	OUEMINO	Other Controlled Access
NY	SOUTHERN TIER EXPY	186	CHEMUNG	Highway
NY	SOUTHERN TIER EXPY	186	STEUBEN	Interstate Highway
NY	SOUTHERN TIER EXPY	186	TIOGA	Other Controlled Access Highway
NY	NEW YORK STATE THWY	187	ALBANY	Interstate Highway
NY	ADIRONDACK NORTHWAY	187	ALBANY	Interstate Highway
NY	187/190	187	ALBANY	Interstate Highway

State	Road Name	Route Sign	County Name	Description
NY	187	187	ALBANY	Interstate Highway
NY	187	187	BRONX	Interstate Highway
NY	MAJOR DEEGAN EXPY	187	BRONX	Interstate Highway
NY	ADIRONDACK NORTHWAY	187	CLINTON	Interstate Highway
NY	ADIRONDACK NORTHWAY	187	ESSEX	Interstate Highway
NY	NEW YORK STATE THWY	187	GREENE	Interstate Highway
NY	NEW YORK STATE THWY	187	ORANGE	Interstate Highway
NY	NEW YORK STATE THWY	187	ROCKLAND	Interstate Highway
NY	TAPPAN ZEE BRG	187	ROCKLAND	Interstate Highway
NY	ADIRONDACK NORTHWAY	187	SARATOGA	Interstate Highway
NY	NEW YORK STATE THWY	187	ULSTER	Interstate Highway
NY	ADIRONDACK NORTHWAY	187	WARREN	Interstate Highway
NY	NEW YORK STATE THWY	187	WESTCHESTER	Interstate Highway
NY	TAPPAN ZEE BRG	187	WESTCHESTER	Interstate Highway
NY	188	188	BROOME	Interstate Highway
NY	188	188	CHENANGO	Interstate Highway
NY	188	188	DELAWARE	Interstate Highway
NY	188	188	OTSEGO	Interstate Highway
NY	188	188	SCHENECTADY	Interstate Highway
NY	188	188	SCHOHARIE	Interstate Highway
NY	1890	1890	ALBANY	Interstate Highway
NY	1890	1890	SCHENECTADY	Interstate Highway
NY	NEW YORK STATE THWY	190	ALBANY	Interstate Highway
NY	190	190	ALBANY	Interstate Highway
NY	NEW YORK STATE THWY	190	CAYUGA	Interstate Highway
NY	NEW YORK STATE THWY	190	CHAUTAUQUA	Interstate Highway
NY	BERKSHIRE CONNECTOR	190	COLUMBIA	Interstate Highway
NY	NEW YORK STATE THWY	190	ERIE	Interstate Highway
NY	NEW YORK STATE THWY	190	GENESEE	Interstate Highway
NY	NEW YORK STATE THWY	190	HERKIMER	Interstate Highway

State	Road Name	Route Sign	County Name	Description
NY	NEW YORK STATE THWY	190	MADISON	Interstate Highway
NY	NEW YORK STATE THWY	190	MONROE	Interstate Highway
NY	NEW YORK STATE THWY	190	MONTGOMERY	Interstate Highway
NY	NEW YORK STATE THWY	190	ONEIDA	Interstate Highway
NY	NEW YORK STATE THWY	190	ONONDAGA	Interstate Highway
NY	NEW YORK STATE THWY	190	ONTARIO	Interstate Highway
NY	190	190	RENSSELAER	Interstate Highway
NY	BERKSHIRE CONNECTOR	190	RENSSELAER	Interstate Highway
NY	NEW YORK STATE THWY	190	SCHENECTADY	Interstate Highway
NY	NEW YORK STATE THWY	190	SENECA	Interstate Highway
NY	NEW ENGLAND THWY	195	BRONX	Interstate Highway
NY	BRUCKNER EXPY	195	BRONX	Interstate Highway
NY	CROSS BRONX EXPY	195	BRONX	Interstate Highway
NY	ALEXANDER HAMILTON BRG	195	BRONX	Interstate Highway
NY	ALEXANDER HAMILTON BRG	195	NEW YORK	Interstate Highway
NY	195	195	NEW YORK	Interstate Highway
NY	GEORGE WASHINGTON BRIDGE - LOWER	195	NEW YORK	Interstate Highway
NY	GEORGE WASHINGTON BRIDGE - UPPER	195	NEW YORK	Interstate Highway
NY	NEW ENGLAND THWY	195	WESTCHESTER	Interstate Highway
NY	199	199	STEUBEN	Interstate Highway
NY	1990	1990	ERIE	Interstate Highway
NY	W VESTAL PKWY	NY 434	TIOGA	Arterial or Major Collector
NY	SHERIDAN EXPY	NY 895	BRONX	Other Controlled Access Highway
NY	SR 434	SR 434	TIOGA	Arterial or Major Collector
NY	EAST AVE	SR 96	MONROE	Arterial or Major Collector
NY	BRUCKNER EXPY		BRONX	Arterial or Major Collector
NY	I 81/I 86 ACCESS RD		BROOME	Arterial or Major Collector
NY	SHERIDAN DR		ERIE	Arterial or Major Collector

State	Road Name	Route Sign	County Name	Description
NY	IRAQI FREEDOM DR		JEFFERSON	Facility Access/Circulator Road
NY	39TH ST		KINGS	Arterial or Major Collector
ОН	1270	1270	FRANKLIN	Interstate Highway
ОН	1271	1271	CUYAHOGA	Interstate Highway
ОН	I 271 - LOCAL LANES	1271	CUYAHOGA	Interstate Highway
ОН	I 271 - LOCAL LANES	1271	LAKE	Interstate Highway
ОН	I 271	1271	MEDINA	Interstate Highway
ОН	I 271	1271	SUMMIT	Interstate Highway
ОН	1275	1275	CLERMONT	Interstate Highway
ОН	1275	1275	HAMILTON	Interstate Highway
ОН	1277	1277	SUMMIT	Interstate Highway
ОН	1280	1280	LUCAS	Interstate Highway
ОН	1280	1280	WOOD	Interstate Highway
ОН	1470	1470	BELMONT	Interstate Highway
ОН	1471	I 471	HAMILTON	Interstate Highway
ОН	1475	1475	LUCAS	Interstate Highway
ОН	1475	1475	WOOD	Interstate Highway
ОН	1480	1480	CUYAHOGA	Interstate Highway
ОН	1480	1480	LORAIN	Interstate Highway
ОН	1480	1480	PORTAGE	Interstate Highway
ОН	1480	1480	SUMMIT	Interstate Highway
ОН	I 480N	1480N	CUYAHOGA	Interstate Highway
ОН	1490	1490	CUYAHOGA	Interstate Highway
ОН	1670	1670	FRANKLIN	Interstate Highway
ОН	1675	1675	CLARK	Interstate Highway
ОН	1675	1675	GREENE	Interstate Highway
ОН	1675	1675	MONTGOMERY	Interstate Highway
ОН	1680	1680	MAHONING	Interstate Highway
ОН	170	170	BELMONT	Interstate Highway
ОН	170	170	CLARK	Interstate Highway

State	Road Name	Route Sign	County Name	Description
ОН	170	170	FAIRFIELD	Interstate Highway
ОН	170	170	FRANKLIN	Interstate Highway
ОН	170	170	GUERNSEY	Interstate Highway
ОН	170	170	LICKING	Interstate Highway
ОН	170	170	MADISON	Interstate Highway
ОН	170	170	MONTGOMERY	Interstate Highway
ОН	170	170	MUSKINGUM	Interstate Highway
ОН	170	170	PREBLE	Interstate Highway
ОН	171	I 71	ASHLAND	Interstate Highway
ОН	171	I 71	CLINTON	Interstate Highway
ОН	171	I 71	CUYAHOGA	Interstate Highway
ОН	171	I 71	DELAWARE	Interstate Highway
ОН	171	I 71	FAYETTE	Interstate Highway
ОН	171	171	FRANKLIN	Interstate Highway
ОН	171	I 71	GREENE	Interstate Highway
ОН	171	I 71	HAMILTON	Interstate Highway
ОН	171	I 71	MADISON	Interstate Highway
ОН	171	I 71	MEDINA	Interstate Highway
ОН	171	I 71	MORROW	Interstate Highway
ОН	171	I 71	PICKAWAY	Interstate Highway
ОН	171	I 71	RICHLAND	Interstate Highway
ОН	171	I 71	WARREN	Interstate Highway
ОН	171	I 71	WAYNE	Interstate Highway
ОН	174	174	HAMILTON	Interstate Highway
ОН	175	175	ALLEN	Interstate Highway
ОН	175	175	AUGLAIZE	Interstate Highway
ОН	175	175	BUTLER	Interstate Highway
ОН	175	175	HAMILTON	Interstate Highway
ОН	175	175	HANCOCK	Interstate Highway
ОН	175	175	LUCAS	Interstate Highway
	I .			

State	Road Name	Route Sign	County Name	Description
ОН	175	175	MIAMI	Interstate Highway
ОН	175	175	MONTGOMERY	Interstate Highway
ОН	175	175	SHELBY	Interstate Highway
ОН	175	175	WARREN	Interstate Highway
ОН	175	175	WOOD	Interstate Highway
ОН	176	176	MAHONING	Interstate Highway
ОН	176	176	MEDINA	Interstate Highway
ОН	176	176	PORTAGE	Interstate Highway
ОН	176	176	SUMMIT	Interstate Highway
ОН	177	177	CUYAHOGA	Interstate Highway
ОН	177	177	GUERNSEY	Interstate Highway
ОН	177	177	NOBLE	Interstate Highway
ОН	177	177	STARK	Interstate Highway
ОН	177	177	SUMMIT	Interstate Highway
ОН	177	177	TUSCARAWAS	Interstate Highway
ОН	177	177	WASHINGTON	Interstate Highway
ОН	180	180	CUYAHOGA	Interstate Highway
ОН	180	180	ERIE	Interstate Highway
ОН	180	180	FULTON	Interstate Highway
ОН	180	180	LORAIN	Interstate Highway
ОН	180	180	LUCAS	Interstate Highway
ОН	180	180	MAHONING	Interstate Highway
ОН	180	180	OTTAWA	Interstate Highway
ОН	180	180	PORTAGE	Interstate Highway
ОН	180	180	SANDUSKY	Interstate Highway
ОН	180	180	SUMMIT	Interstate Highway
ОН	180	180	TRUMBULL	Interstate Highway
ОН	180	180	WILLIAMS	Interstate Highway
ОН	180	180	WOOD	Interstate Highway
ОН	190	190	ASHTABULA	Interstate Highway
	The state of the s	1	1	

State	Road Name	Route Sign	County Name	Description
ОН	190	190	CUYAHOGA	Interstate Highway
ОН	190	190	LAKE	Interstate Highway
ОН	190	190	LORAIN	Interstate Highway
ОН	ORANGE AVE	US 422	CUYAHOGA	Arterial or Major Collector
ОН	W 3RD ST		CUYAHOGA	Arterial or Major Collector
OK	1235	1235	OKLAHOMA	Interstate Highway
OK	1240	1240	OKLAHOMA	Interstate Highway
OK	1244	1244	TULSA	Interstate Highway
OK	135	135	CARTER	Interstate Highway
OK	135	135	CLEVELAND	Interstate Highway
OK	135	135	GARVIN	Interstate Highway
OK	135	135	KAY	Interstate Highway
ОК	135	135	LOGAN	Interstate Highway
OK	135	135	LOVE	Interstate Highway
OK	135	135	MCCLAIN	Interstate Highway
OK	135	135	MURRAY	Interstate Highway
OK	135	135	NOBLE	Interstate Highway
OK	135	135	OKLAHOMA	Interstate Highway
OK	135	135	PAYNE	Interstate Highway
ОК	140	140	ВЕСКНАМ	Interstate Highway
OK	140	140	CADDO	Interstate Highway
OK	140	140	CANADIAN	Interstate Highway
OK	140	140	CUSTER	Interstate Highway
OK	140	140	MCINTOSH	Interstate Highway
OK	140	140	MUSKOGEE	Interstate Highway
OK	140	140	OKFUSKEE	Interstate Highway
OK	140	140	OKLAHOMA	Interstate Highway
OK	140	140	OKMULGEE	Interstate Highway
OK	140	140	POTTAWATOMIE	Interstate Highway
OK	140	140	SEMINOLE	Interstate Highway

State	Road Name	Route Sign	County Name	Description
ОК	140	140	SEQUOYAH	Interstate Highway
ОК	140	140	WASHITA	Interstate Highway
OK	144	144	CADDO	Interstate Highway
OK	144	144	CLEVELAND	Interstate Highway
ОК	144	144	COMANCHE	Interstate Highway
ОК	144	144	COTTON	Interstate Highway
OK	144	144	CRAIG	Interstate Highway
OK	144	144	CREEK	Interstate Highway
OK	144	144	GRADY	Interstate Highway
ЭК	144	144	LINCOLN	Interstate Highway
OK	144	144	MAYES	Interstate Highway
OK	144	144	MCCLAIN	Interstate Highway
ОК	144	144	OKLAHOMA	Interstate Highway
ЭК	144	144	OTTAWA	Interstate Highway
OK	144	144	ROGERS	Interstate Highway
OK	144	144	TULSA	Interstate Highway
OK	144	144	WAGONER	Interstate Highway
ЭК	1444	1 444	TULSA	Interstate Highway
OK	SR 266	SR 266	ROGERS	Arterial or Major Collector
OK	CREEK TPKE	SR 364	CREEK	Other Controlled Access Highway
OK	CREEK TPKE	SR 364	TULSA	Other Controlled Access Highway
OK	CREEK TPKE	SR 364	WAGONER	Other Controlled Access Highway
ЭК	US 412	US 412	ROGERS	Arterial or Major Collector
ЭК	US 75 A	US 75 A	CREEK	Arterial or Major Collector
ЭK	N 4150 RD		ROGERS	Local Road
OR	I 105	I 105	LANE	Interstate Highway
OR	1205	1205	CLACKAMAS	Interstate Highway
OR	1205	1205	MULTNOMAH	Interstate Highway
OR	1205	1205	WASHINGTON	Interstate Highway

State	Road Name	Route Sign	County Name	Description
OR	1405	1405	MULTNOMAH	Interstate Highway
OR	15	15	CLACKAMAS	Interstate Highway
OR	15	15	DOUGLAS	Interstate Highway
OR	15	15	JACKSON	Interstate Highway
OR	15	15	JOSEPHINE	Interstate Highway
OR	15	15	LANE	Interstate Highway
OR	15	15	LINN	Interstate Highway
OR	15	15	MARION	Interstate Highway
OR	15	15	MULTNOMAH	Interstate Highway
OR	15	15	WASHINGTON	Interstate Highway
OR	182	182	UMATILLA	Interstate Highway
OR	184	184	BAKER	Interstate Highway
OR	184	184	GILLIAM	Interstate Highway
OR	184	184	HOOD RIVER	Interstate Highway
OR	184	184	MALHEUR	Interstate Highway
OR	184	184	MORROW	Interstate Highway
OR	184	184	MULTNOMAH	Interstate Highway
OR	184	184	SHERMAN	Interstate Highway
OR	184	184	UMATILLA	Interstate Highway
OR	184	184	UNION	Interstate Highway
OR	184	184	WASCO	Interstate Highway
OR	US 30	US 30	MULTNOMAH	Other Controlled Access Highway
OR	BELMONT ST		MULTNOMAH	Arterial or Major Collector
PA	I 176	I 176	BERKS	Interstate Highway
PA	I 180	I 180	LYCOMING	Interstate Highway
PA	I 180	I 180	NORTHUMBERLAND	Interstate Highway
PA	1276	1276	BUCKS	Interstate Highway
PA	1276	1276	MONTGOMERY	Interstate Highway
PA	1279	1279	ALLEGHENY	Interstate Highway
PA	1283	1283	DAUPHIN	Interstate Highway

State	Road Name	Route Sign	County Name	Description
PA	1376	1376	ALLEGHENY	Interstate Highway
PA	1376	1376	BEAVER	Interstate Highway
PA	1376	1376	LAWRENCE	Interstate Highway
PA	1376	1376	MERCER	Interstate Highway
PA	1380	1380	LACKAWANNA	Interstate Highway
PA	1380	1380	MONROE	Interstate Highway
PA	1380	1380	WAYNE	Interstate Highway
PA	1476	1476	BUCKS	Interstate Highway
PA	1476	1476	CARBON	Interstate Highway
PA	1476	1476	DELAWARE	Interstate Highway
PA	1476	1476	LACKAWANNA	Interstate Highway
PA	1476	1476	LEHIGH	Interstate Highway
PA	1476	1476	LUZERNE	Interstate Highway
PA	1476	1476	MONTGOMERY	Interstate Highway
PA	1579	1579	ALLEGHENY	Interstate Highway
PA	1676	1676	PHILADELPHIA	Interstate Highway
PA	170	170	BEDFORD	Interstate Highway
PA	170	170	FULTON	Interstate Highway
PA	170	170	WASHINGTON	Interstate Highway
PA	170	170	WESTMORELAND	Interstate Highway
PA	PENNSYLVANIA TPKE	176	ALLEGHENY	Interstate Highway
PA	PENNSYLVANIA TPKE	176	BEAVER	Interstate Highway
PA	PENNSYLVANIA TPKE	176	BEDFORD	Interstate Highway
PA	PENNSYLVANIA TPKE	176	BERKS	Interstate Highway
PA	PENNSYLVANIA TPKE	176	BUTLER	Interstate Highway
PA	PENNSYLVANIA TPKE	176	CHESTER	Interstate Highway
PA	PENNSYLVANIA TPKE	176	CUMBERLAND	Interstate Highway
PA	PENNSYLVANIA TPKE	176	DAUPHIN	Interstate Highway
PA	PENNSYLVANIA TPKE	176	FRANKLIN	Interstate Highway
PA	PENNSYLVANIA TPKE	176	FULTON	Interstate Highway
			1	

State	Road Name	Route Sign	County Name	Description
PA	PENNSYLVANIA TPKE	176	HUNTINGDON	Interstate Highway
PA	PENNSYLVANIA TPKE	176	LANCASTER	Interstate Highway
PA	PENNSYLVANIA TPKE	176	LAWRENCE	Interstate Highway
PA	PENNSYLVANIA TPKE	176	LEBANON	Interstate Highway
PA	SCHUYKILL EXPY	176	MONTGOMERY	Interstate Highway
PA	SCHUYKILL EXPY	176	PHILADELPHIA	Interstate Highway
PA	WALT WHITMAN BRG	176	PHILADELPHIA	Interstate Highway
PA	PENNSYLVANIA TPKE	176	SOMERSET	Interstate Highway
PA	PENNSYLVANIA TPKE	176	WESTMORELAND	Interstate Highway
PA	PENNSYLVANIA TPKE	176	YORK	Interstate Highway
PA	178	178	BERKS	Interstate Highway
PA	178	178	LEBANON	Interstate Highway
PA	178	178	LEHIGH	Interstate Highway
PA	178	178	NORTHAMPTON	Interstate Highway
PA	179	179	ALLEGHENY	Interstate Highway
PA	179	179	BUTLER	Interstate Highway
PA	179	179	CRAWFORD	Interstate Highway
PA	179	179	ERIE	Interstate Highway
PA	179	179	GREENE	Interstate Highway
PA	179	179	LAWRENCE	Interstate Highway
PA	179	179	MERCER	Interstate Highway
PA	179	179	WASHINGTON	Interstate Highway
PA	180	180	BUTLER	Interstate Highway
PA	180	180	CARBON	Interstate Highway
PA	180	180	CENTRE	Interstate Highway
PA	180	180	CLARION	Interstate Highway
PA	180	180	CLEARFIELD	Interstate Highway
PA	180	180	CLINTON	Interstate Highway
PA	180	180	COLUMBIA	Interstate Highway
PA	180	180	JEFFERSON	Interstate Highway

State	Road Name	Route Sign	County Name	Description
PA	180	180	LUZERNE	Interstate Highway
PA	180	180	MERCER	Interstate Highway
PA	180	180	MONROE	Interstate Highway
PA	180	180	MONTOUR	Interstate Highway
PA	180	180	NORTHUMBERLAND	Interstate Highway
PA	180	180	UNION	Interstate Highway
PA	180	180	VENANGO	Interstate Highway
PA	181	181	CUMBERLAND	Interstate Highway
PA	I81	181	DAUPHIN	Interstate Highway
PA	181	181	FRANKLIN	Interstate Highway
PA	181	181	LACKAWANNA	Interstate Highway
PA	I81	181	LEBANON	Interstate Highway
PA	I81	181	LUZERNE	Interstate Highway
PA	181	181	SCHUYLKILL	Interstate Highway
PA	181	181	SUSQUEHANNA	Interstate Highway
PA	183	183	CUMBERLAND	Interstate Highway
PA	183	183	DAUPHIN	Interstate Highway
PA	183	183	YORK	Interstate Highway
PA	184	184	LACKAWANNA	Interstate Highway
PA	184	184	PIKE	Interstate Highway
PA	184	184	WAYNE	Interstate Highway
PA	186	186	ERIE	Interstate Highway
PA	190	190	ERIE	Interstate Highway
PA	195	195	BUCKS	Interstate Highway
PA	195	195	DELAWARE	Interstate Highway
PA	195	195	PHILADELPHIA	Interstate Highway
PA	199	199	BEDFORD	Interstate Highway
PA	199	199	BLAIR	Interstate Highway
PA	199	199	CENTRE	Interstate Highway
PA	PA 423	PA 423	MONROE	Arterial or Major Collector

State	Road Name	Route Sign	County Name	Description
PA	CLAIRTON BLVD	PA 51	ALLEGHENY	Arterial or Major Collector
PA	MARKET ST	SR 114	CUMBERLAND	Arterial or Major Collector
		110.4	Bulava	Other Controlled Access
PA	US 1	US 1	BUCKS	Highway
PA	US 15	US 15	LYCOMING	Arterial or Major Collector
PA	US 22	US 22	DAUPHIN	Other Controlled Access Highway
PA	US 30	US 30	LANCASTER	Other Controlled Access Highway
PA	US 30	US 30	YORK	Other Controlled Access Highway
PA	US 322	US 322	DAUPHIN	Other Controlled Access Highway
PA	US 422 BYPASS	US 422 P	BERKS	Other Controlled Access Highway
PA	MONROEVILLE RD		ALLEGHENY	Arterial or Major Collector
PA	BATH ST		PHILADELPHIA	Arterial or Major Collector
PA	VARE ST		PHILADELPHIA	Frontage/Service Road
PA	I 95 NB COLLECTOR/DISTRIBUTOR LANE		PHILADELPHIA	Collector/Distributor Lane
RI	I 195	I 195	PROVIDENCE	Interstate Highway
RI	1295	1295	KENT	Interstate Highway
RI	1295	1295	PROVIDENCE	Interstate Highway
RI	195	195	KENT	Interstate Highway
RI	195	195	PROVIDENCE	Interstate Highway
RI	195	195	WASHINGTON	Interstate Highway
RI	RI 4	RI 4	KENT	Other Controlled Access Highway
RI	RI 403	RI 403	WASHINGTON	Other Controlled Access Highway
RI	TF GREEN AIRPORT CONNECTOR RD		KENT	Facility Access/Circulator Road
SC	I 126	I 126	RICHLAND	Interstate Highway
SC	SOUTHERN CONNECTOR	l 185	GREENVILLE	Interstate Highway

State	Road Name	Route Sign	County Name	Description
SC	I 185	I 185	GREENVILLE	Interstate Highway
SC	120	120	AIKEN	Interstate Highway
SC	120	120	DARLINGTON	Interstate Highway
SC	120	120	FLORENCE	Interstate Highway
SC	120	120	KERSHAW	Interstate Highway
SC	120	120	LEE	Interstate Highway
SC	120	120	LEXINGTON	Interstate Highway
SC	120	120	RICHLAND	Interstate Highway
SC	126	126	BERKELEY	Interstate Highway
SC	126	126	CALHOUN	Interstate Highway
SC	126	126	CHARLESTON	Interstate Highway
SC	126	126	DORCHESTER	Interstate Highway
SC	126	126	LAURENS	Interstate Highway
SC	126	126	LEXINGTON	Interstate Highway
SC	126	126	NEWBERRY	Interstate Highway
SC	126	126	ORANGEBURG	Interstate Highway
SC	126	126	RICHLAND	Interstate Highway
SC	126	126	SPARTANBURG	Interstate Highway
SC	1385	1385	GREENVILLE	Interstate Highway
SC	1385	1385	LAURENS	Interstate Highway
SC	1520	1520	AIKEN	Interstate Highway
SC	1526	1526	BERKELEY	Interstate Highway
SC	1526	1526	CHARLESTON	Interstate Highway
SC	1585	1585	SPARTANBURG	Interstate Highway
SC	177	177	CHESTER	Interstate Highway
SC	177	177	FAIRFIELD	Interstate Highway
SC	177	177	LEXINGTON	Interstate Highway
SC	177	177	RICHLAND	Interstate Highway
SC	177	177	YORK	Interstate Highway
SC	185	185	ANDERSON	Interstate Highway
			1	

State	Road Name	Route Sign	County Name	Description
SC	185	185	CHEROKEE	Interstate Highway
SC	185	185	GREENVILLE	Interstate Highway
SC	185	185	OCONEE	Interstate Highway
SC	185	185	SPARTANBURG	Interstate Highway
SC	195	195	CLARENDON	Interstate Highway
SC	195	195	COLLETON	Interstate Highway
SC	195	195	DARLINGTON	Interstate Highway
SC	195	195	DILLON	Interstate Highway
SC	195	195	DORCHESTER	Interstate Highway
SC	195	195	FLORENCE	Interstate Highway
SC	195	195	HAMPTON	Interstate Highway
SC	195	195	JASPER	Interstate Highway
SC	195	195	MARLBORO	Interstate Highway
SC	195	195	ORANGEBURG	Interstate Highway
SC	195	195	SUMTER	Interstate Highway
SC	SR 327	SR 327	FLORENCE	Arterial or Major Collector
SD	I 190	I 190	PENNINGTON	Interstate Highway
SD	1229	1229	LINCOLN	Interstate Highway
SD	1229	1229	MINNEHAHA	Interstate Highway
SD	129	129	BROOKINGS	Interstate Highway
SD	129	129	CODINGTON	Interstate Highway
SD	129	129	DEUEL	Interstate Highway
SD	129	129	GRANT	Interstate Highway
SD	129	129	HAMLIN	Interstate Highway
SD	129	129	LINCOLN	Interstate Highway
SD	129	129	MINNEHAHA	Interstate Highway
SD	129	129	MOODY	Interstate Highway
SD	129	129	ROBERTS	Interstate Highway
SD	129	129	UNION	Interstate Highway
SD	190	190	AURORA	Interstate Highway

State	Road Name	Route Sign	County Name	Description
SD	190	190	BRULE	Interstate Highway
SD	190	190	DAVISON	Interstate Highway
SD	190	190	HANSON	Interstate Highway
SD	190	190	JACKSON	Interstate Highway
SD	190	190	JONES	Interstate Highway
SD	190	190	LAWRENCE	Interstate Highway
SD	190	190	LYMAN	Interstate Highway
SD	190	190	мссоок	Interstate Highway
SD	190	190	MEADE	Interstate Highway
SD	190	190	MINNEHAHA	Interstate Highway
SD	190	190	PENNINGTON	Interstate Highway
TN	PELLISSIPPI PKWY	I 140	BLOUNT	Interstate Highway
TN	PELLISSIPPI PKWY	I 140	KNOX	Interstate Highway
TN	I 155	I 155	DYER	Interstate Highway
TN	124	124	BEDFORD	Interstate Highway
TN	124	124	CHEATHAM	Interstate Highway
TN	124	124	COFFEE	Interstate Highway
TN	124	124	DAVIDSON	Interstate Highway
TN	124	124	GRUNDY	Interstate Highway
TN	124	124	HAMILTON	Interstate Highway
TN	124	124	MARION	Interstate Highway
TN	124	124	MONTGOMERY	Interstate Highway
TN	124	124	ROBERTSON	Interstate Highway
TN	124	124	RUTHERFORD	Interstate Highway
TN	1240	1240	SHELBY	Interstate Highway
TN	126	126	CARTER	Interstate Highway
TN	126	126	SULLIVAN	Interstate Highway
TN	126	126	UNICOI	Interstate Highway
TN	126	126	WASHINGTON	Interstate Highway
TN	1269	1 269	FAYETTE	Interstate Highway

State	Road Name	Route Sign	County Name	Description
TN	1269	1269	SHELBY	Interstate Highway
TN	1275	1275	KNOX	Interstate Highway
TN	140	140	BENTON	Interstate Highway
TN	140	140	CARROLL	Interstate Highway
TN	140	140	CHEATHAM	Interstate Highway
TN	140	140	COCKE	Interstate Highway
TN	140	140	CUMBERLAND	Interstate Highway
TN	140	140	DAVIDSON	Interstate Highway
TN	140	140	DECATUR	Interstate Highway
TN	140	140	DICKSON	Interstate Highway
TN	140	140	FAYETTE	Interstate Highway
TN	140	140	HAYWOOD	Interstate Highway
TN	140	140	HENDERSON	Interstate Highway
TN	140	140	HICKMAN	Interstate Highway
TN	140	140	HUMPHREYS	Interstate Highway
TN	140	140	JEFFERSON	Interstate Highway
TN	140	140	KNOX	Interstate Highway
TN	140	140	LOUDON	Interstate Highway
TN	140	140	MADISON	Interstate Highway
TN	140	140	PUTNAM	Interstate Highway
TN	140	140	ROANE	Interstate Highway
TN	140	140	SEVIER	Interstate Highway
TN	140	140	SHELBY	Interstate Highway
TN	140	140	SMITH	Interstate Highway
TN	140	140	WILLIAMSON	Interstate Highway
TN	140	140	WILSON	Interstate Highway
TN	1440	1440	DAVIDSON	Interstate Highway
TN	155	155	SHELBY	Interstate Highway
TN	1640	1640	KNOX	Interstate Highway
TN	165	165	DAVIDSON	Interstate Highway

State	Road Name	Route Sign	County Name	Description
TN	165	165	GILES	Interstate Highway
TN	165	165	MARSHALL	Interstate Highway
TN	165	165	MAURY	Interstate Highway
TN	165	165	ROBERTSON	Interstate Highway
TN	165	165	SUMNER	Interstate Highway
TN	165	165	WILLIAMSON	Interstate Highway
TN	175	175	ANDERSON	Interstate Highway
TN	175	175	BRADLEY	Interstate Highway
TN	175	175	CAMPBELL	Interstate Highway
TN	175	175	HAMILTON	Interstate Highway
TN	175	175	KNOX	Interstate Highway
TN	175	175	LOUDON	Interstate Highway
TN	175	175	MCMINN	Interstate Highway
TN	175	175	MONROE	Interstate Highway
TN	181	I 81	GREENE	Interstate Highway
TN	181	181	HAMBLEN	Interstate Highway
TN	181	I 81	JEFFERSON	Interstate Highway
TN	181	181	SULLIVAN	Interstate Highway
TN	181	181	WASHINGTON	Interstate Highway
TN	1840	1840	DICKSON	Interstate Highway
TN	1840	1840	HICKMAN	Interstate Highway
TN	1840	1840	RUTHERFORD	Interstate Highway
TN	1840	1840	WILLIAMSON	Interstate Highway
TN	1840	1840	WILSON	Interstate Highway
TX	C1314	C1314	MONTGOMERY	Arterial or Major Collector
TX	E CARLOS TRUAN BLVD	CR 425	KLEBERG	Arterial or Major Collector
TX	I 10	I 10	AUSTIN	Interstate Highway
TX	110	I 10	BEXAR	Interstate Highway
TX	110	I 10	CALDWELL	Interstate Highway
TX	I 10	l 10	CHAMBERS	Interstate Highway

State	Road Name	Route Sign	County Name	Description
TX	I 10	I 10	COLORADO	Interstate Highway
TX	I 10	I 10	CROCKETT	Interstate Highway
TX	I 10	I 10	CULBERSON	Interstate Highway
TX	I 10	I 10	EL PASO	Interstate Highway
TX	I 10	I 10	FAYETTE	Interstate Highway
TX	I 10	I 10	FORT BEND	Interstate Highway
TX	I 10	I 10	GILLESPIE	Interstate Highway
TX	I 10	I 10	GONZALES	Interstate Highway
TX	I 10	I 10	GUADALUPE	Interstate Highway
TX	I 10	I 10	HARRIS	Interstate Highway
TX	I 10	I 10	HUDSPETH	Interstate Highway
TX	I 10	I 10	JEFF DAVIS	Interstate Highway
TX	I 10	I 10	JEFFERSON	Interstate Highway
TX	I 10	I 10	KENDALL	Interstate Highway
TX	I 10	I 10	KERR	Interstate Highway
TX	I 10	I 10	KIMBLE	Interstate Highway
TX	I 10	I 10	ORANGE	Interstate Highway
TX	I 10	I 10	PECOS	Interstate Highway
TX	I 10	I 10	REEVES	Interstate Highway
TX	I 10	I 10	SUTTON	Interstate Highway
TX	I 10	I 10	WALLER	Interstate Highway
TX	I 110	I 110	EL PASO	Interstate Highway
TX	l 14	I 14	BELL	Interstate Highway
TX	I 14	I 14	CORYELL	Interstate Highway
TX	I 169	I 169	CAMERON	Interstate Highway
TX	12	12	CAMERON	Interstate Highway
TX	12	12	HIDALGO	Interstate Highway
TX	120	120	CALLAHAN	Interstate Highway
TX	120	120	CRANE	Interstate Highway
TX	120	120	DALLAS	Interstate Highway

State	Road Name	Route Sign	County Name	Description
TX	120	120	EASTLAND	Interstate Highway
TX	120	120	ECTOR	Interstate Highway
TX	120	120	ERATH	Interstate Highway
TX	120	120	GREGG	Interstate Highway
TX	120	120	HARRISON	Interstate Highway
TX	120	120	HOWARD	Interstate Highway
TX	120	120	KAUFMAN	Interstate Highway
TX	120	120	MARTIN	Interstate Highway
TX	120	120	MIDLAND	Interstate Highway
TX	120	120	MITCHELL	Interstate Highway
TX	120	120	NOLAN	Interstate Highway
TX	120	120	PALO PINTO	Interstate Highway
TX	120	120	PARKER	Interstate Highway
TX	120	120	REEVES	Interstate Highway
TX	120	120	SMITH	Interstate Highway
TX	120	120	TARRANT	Interstate Highway
TX	120	120	TAYLOR	Interstate Highway
TX	120	120	VAN ZANDT	Interstate Highway
TX	120	120	WARD	Interstate Highway
TX	127	127	HALE	Interstate Highway
TX	127	127	LUBBOCK	Interstate Highway
TX	127	127	POTTER	Interstate Highway
TX	127	127	RANDALL	Interstate Highway
TX	127	127	SWISHER	Interstate Highway
TX	130	130	BOWIE	Interstate Highway
TX	130	130	DALLAS	Interstate Highway
TX	TOM LANDRY FWY	130	DALLAS	Interstate Highway
TX	130	130	FRANKLIN	Interstate Highway
TX	130	130	HOPKINS	Interstate Highway
TX	130	130	HUNT	Interstate Highway

State	Road Name	Route Sign	County Name	Description
TX	130	130	MORRIS	Interstate Highway
TX	130	130	PARKER	Interstate Highway
TX	130	130	ROCKWALL	Interstate Highway
TX	130	130	TARRANT	Interstate Highway
TX	TOM LANDRY FWY	130	TARRANT	Interstate Highway
TX	130	130	TITUS	Interstate Highway
TX	1345	1345	DALLAS	Other Controlled Access Highway
TX	135	135	ATASCOSA	Interstate Highway
TX	135	135	BELL	Interstate Highway
TX	135	135	BEXAR	Interstate Highway
TX	I 35 LOWER LEVEL	135	BEXAR	Interstate Highway
TX	I 35 UPPER LEVEL	135	BEXAR	Interstate Highway
TX	135	135	COMAL	Interstate Highway
TX	135	135	COOKE	Interstate Highway
TX	135	135	DENTON	Interstate Highway
TX	135	135	FALLS	Interstate Highway
TX	135	135	FRIO	Interstate Highway
TX	135	135	GUADALUPE	Interstate Highway
TX	135	135	HAYS	Interstate Highway
TX	135	135	HILL	Interstate Highway
TX	135	135	LA SALLE	Interstate Highway
TX	135	135	MCLENNAN	Interstate Highway
TX	135	135	MEDINA	Interstate Highway
TX	135	135	TRAVIS	Interstate Highway
TX	135	135	WEBB	Interstate Highway
TX	135	135	WILLIAMSON	Interstate Highway
TX	I 35E	135E	DALLAS	Interstate Highway
TX	I 35E	135E	DENTON	Interstate Highway
TX	I 35E	I 35E	ELLIS	Interstate Highway
TX	135E	135E	HILL	Interstate Highway

State	Road Name	Route Sign	County Name	Description
TX	135W	135W	DENTON	Interstate Highway
TX	135W	135W	HILL	Interstate Highway
TX	135W	135W	JOHNSON	Interstate Highway
TX	135W	135W	TARRANT	Interstate Highway
TX	137	137	ATASCOSA	Interstate Highway
TX	137	137	BEXAR	Interstate Highway
TX	137	137	LIVE OAK	Interstate Highway
TX	137	137	NUECES	Interstate Highway
TX	137	137	SAN PATRICIO	Interstate Highway
TX	140	140	CARSON	Interstate Highway
TX	140	140	DEAF SMITH	Interstate Highway
TX	140	140	DONLEY	Interstate Highway
TX	140	140	GRAY	Interstate Highway
TX	140	140	OLDHAM	Interstate Highway
TX	140	140	POTTER	Interstate Highway
TX	140	140	WHEELER	Interstate Highway
TX	1410	1410	BEXAR	Interstate Highway
TX	144	144	WICHITA	Interstate Highway
TX	145	145	DALLAS	Interstate Highway
TX	145	145	ELLIS	Interstate Highway
TX	145	145	FREESTONE	Interstate Highway
TX	145	I 45	GALVESTON	Interstate Highway
TX	145	I 45	HARRIS	Interstate Highway
TX	145	145	LEON	Interstate Highway
TX	145	145	MADISON	Interstate Highway
TX	145	145	MONTGOMERY	Interstate Highway
TX	145	145	NAVARRO	Interstate Highway
TX	145	145	WALKER	Interstate Highway
TX	1610	1610	HARRIS	Interstate Highway
TX	1635	1635	DALLAS	Interstate Highway
			1	

State	Road Name	Route Sign	County Name	Description
ГХ	169	169	FORT BEND	Interstate Highway
ГХ	169	169	HARRIS	Interstate Highway
ГХ	169	169	LIBERTY	Interstate Highway
ГХ	169	I 69	MONTGOMERY	Interstate Highway
ГХ	169	I 69	NUECES	Interstate Highway
ГХ	169C	I 69C	HIDALGO	Interstate Highway
ΓX	I 69E	I 69E	CAMERON	Interstate Highway
ГХ	I 69E	I 69E	WILLACY	Interstate Highway
χ	I 69W	I 69W	WEBB	Interstate Highway
ГХ	1820	1820	TARRANT	Interstate Highway
ГХ	SR 48	SR 48	CAMERON	Arterial or Major Collector
ТΧ	AIRPORT FWY	TX 121	TARRANT	Other Controlled Access Highway
ГХ	TX 121	TX 121	TARRANT	Other Controlled Access Highway
ГХ	TX 146	TX 146	HARRIS	Other Controlled Access Highway
ТΧ	ARTCRAFT RD	TX 178	EL PASO	Other Controlled Access Highway
ТХ	AIRPORT FWY	TX 183	DALLAS	Other Controlled Access Highway
ТХ	TX 183	TX 183	DALLAS	Other Controlled Access Highway
TX	AIRPORT FWY	TX 183	TARRANT	Other Controlled Access Highway
ГХ	TX 225	TX 225	HARRIS	Other Controlled Access Highway
ГХ	TX 288	TX 288	HARRIS	Other Controlled Access Highway
ГХ	GULF ST	TX 380	JEFFERSON	Arterial or Major Collector
ГХ	INTERNATIONAL BLVD	TX 4	CAMERON	Arterial or Major Collector
ГХ	TX 48	TX 48	CAMERON	Other Controlled Access Highway
ТХ	US 281	US 281	WICHITA	Other Controlled Access Highway

State	Road Name	Route Sign	County Name	Description
TX	US 290	US 290	HARRIS	Other Controlled Access Highway
TX	US 57	US 57	FRIO	Arterial or Major Collector
TX	MAIN ST	US 57	MAVERICK	Arterial or Major Collector
TX	US 57	US 57	MAVERICK	Arterial or Major Collector
TX	US 57	US 57	ZAVALA	Arterial or Major Collector
TX	SAUNDERS ST	US 59	WEBB	Arterial or Major Collector
TX	US 67	US 67	DALLAS	Other Controlled Access Highway
TX	US 75	US 75	COLLIN	Other Controlled Access Highway
TX	US 75	US 75	DALLAS	Other Controlled Access Highway
TX	US 77	US 77	CAMERON	Arterial or Major Collector
TX	US 77	US 77	KENEDY	Arterial or Major Collector
TX	US 77	US 77	KLEBERG	Arterial or Major Collector
TX	US 77	US 77	NUECES	Arterial or Major Collector
TX	US 77	US 77	WILLACY	Arterial or Major Collector
TX	US 80	US 80	DALLAS	Other Controlled Access Highway
TX	US 90 ALTERNATE	US 90 A	FORT BEND	Arterial or Major Collector
TX	I 410 FRONTAGE RD		BEXAR	Frontage/Service Road
TX	AIRPORT BLVD		BEXAR	Arterial or Major Collector
TX	DALLAS NORTH TOLLWAY		COLLIN	Other Controlled Access Highway
TX	DALLAS NORTH TOLLWAY		DALLAS	Other Controlled Access Highway
TX	PRESIDENT GEORGE BUSH TPKE		DALLAS	Other Controlled Access Highway
TX	AIRWAY BLVD		EL PASO	Arterial or Major Collector
TX	TROWBRIDGE DR		EL PASO	Arterial or Major Collector
TX	HARDY TOLL RD		HARRIS	Other Controlled Access Highway
TX	JOHN F KENNEDY BLVD		HARRIS	Arterial or Major Collector

State	Road Name	Route Sign	County Name	Description
TX	EAST BLVD		HARRIS	Arterial or Major Collector
TX	LOCKWOOD DR		HARRIS	Arterial or Major Collector
TX	WILL CLAYTON PKWY		HARRIS	Arterial or Major Collector
UT	I 15	I 15	BEAVER	Interstate Highway
UT	I 15	I 15	BOX ELDER	Interstate Highway
UT	I 15	I 15	DAVIS	Interstate Highway
UT	I 15	I 15	IRON	Interstate Highway
UT	I 15	I 15	JUAB	Interstate Highway
UT	I 15	I 15	MILLARD	Interstate Highway
UT	I 15	I 15	SALT LAKE	Interstate Highway
UT	I 15	I 15	UTAH	Interstate Highway
UT	I 15	I 15	WASHINGTON	Interstate Highway
UT	I 15	I 15	WEBER	Interstate Highway
UT	1215	1215	DAVIS	Interstate Highway
UT	1215	1215	SALT LAKE	Interstate Highway
UT	170	170	EMERY	Interstate Highway
UT	170	170	GRAND	Interstate Highway
UT	170	170	MILLARD	Interstate Highway
UT	170	170	SEVIER	Interstate Highway
UT	180	180	SALT LAKE	Interstate Highway
UT	180	180	SUMMIT	Interstate Highway
UT	180	180	TOOELE	Interstate Highway
UT	184	184	BOX ELDER	Interstate Highway
UT	184	184	DAVIS	Interstate Highway
UT	184	184	MORGAN	Interstate Highway
UT	184	184	SUMMIT	Interstate Highway
UT	184	184	WEBER	Interstate Highway
UT	SR 36	SR 36	TOOELE	Arterial or Major Collector
UT	E 6200 S		SALT LAKE	Arterial or Major Collector
VA	BELTLINE EXPY	l 195	HENRICO	Interstate Highway

State	Road Name	Route Sign	County Name	Description
VA	BELTLINE EXPY	I 195	RICHMOND CITY	Interstate Highway
VA	1264	1264	CHESAPEAKE	Interstate Highway
VA	1264	1264	NORFOLK	Interstate Highway
VA	1264	1264	PORTSMOUTH	Interstate Highway
VA	1264	1264	VIRGINIA BEACH	Interstate Highway
VA	1295	1295	CHESTERFIELD	Interstate Highway
VA	1295	1295	HANOVER	Interstate Highway
VA	1295	1295	HENRICO	Interstate Highway
VA	1295	1295	HOPEWELL	Interstate Highway
VA	1295	1295	PRINCE GEORGE	Interstate Highway
VA	I 381	I 381	BRISTOL	Interstate Highway
VA	1395	1395	ALEXANDRIA	Interstate Highway
VA	1395	1395	ARLINGTON	Interstate Highway
VA	1395	1395	FAIRFAX	Interstate Highway
VA	1464	1464	CHESAPEAKE	Interstate Highway
VA	1464	1464	NORFOLK	Interstate Highway
VA	1495	1495	FAIRFAX	Interstate Highway
VA	I 564	I 564	NORFOLK	Interstate Highway
VA	I 581	I 581	ROANOKE	Interstate Highway
VA	I 581	I 581	ROANOKE CITY	Interstate Highway
VA	164	164	ALBEMARLE	Interstate Highway
VA	164	164	ALLEGHANY	Interstate Highway
VA	164	164	AUGUSTA	Interstate Highway
VA	164	164	CHESAPEAKE	Interstate Highway
VA	164	164	COVINGTON	Interstate Highway
VA	164	164	FLUVANNA	Interstate Highway
VA	164	164	GOOCHLAND	Interstate Highway
VA	164	164	HAMPTON	Interstate Highway
VA	164	164	HENRICO	Interstate Highway
VA	164	164	JAMES CITY	Interstate Highway

State	Road Name	Route Sign	County Name	Description
VA	164	164	LOUISA	Interstate Highway
VA	164	164	NELSON	Interstate Highway
VA	164	164	NEW KENT	Interstate Highway
VA	164	164	NEWPORT NEWS	Interstate Highway
VA	164	164	NORFOLK	Interstate Highway
VA	164	164	RICHMOND CITY	Interstate Highway
VA	164	164	ROCKBRIDGE	Interstate Highway
VA	164	164	VIRGINIA BEACH	Interstate Highway
VA	164	164	WAYNESBORO	Interstate Highway
VA	164	164	YORK	Interstate Highway
VA	166	166	ARLINGTON	Interstate Highway
VA	166	166	FAIRFAX	Interstate Highway
VA	166	166	FAUQUIER	Interstate Highway
VA	I 66	166	PRINCE WILLIAM	Interstate Highway
VA	166	166	WARREN	Interstate Highway
VA	1664	I 664	CHESAPEAKE	Interstate Highway
VA	1664	I 664	HAMPTON	Interstate Highway
VA	1664	I 664	NEWPORT NEWS	Interstate Highway
VA	1664	I 664	SUFFOLK	Interstate Highway
VA	177	177	BLAND	Interstate Highway
VA	177	177	CARROLL	Interstate Highway
VA	177	177	WYTHE	Interstate Highway
VA	I 81	I81	AUGUSTA	Interstate Highway
VA	I 81	181	BOTETOURT	Interstate Highway
VA	I 81	181	BRISTOL	Interstate Highway
VA	I 81	181	FREDERICK	Interstate Highway
VA	I81	181	HARRISONBURG	Interstate Highway
VA	I 81	181	MONTGOMERY	Interstate Highway
VA	I 81	181	PULASKI	Interstate Highway
VA	181	181	ROANOKE	Interstate Highway

State	Road Name	Route Sign	County Name	Description
VA	181	I 81	ROCKBRIDGE	Interstate Highway
VA	181	I 81	ROCKINGHAM	Interstate Highway
VA	181	I 81	SALEM	Interstate Highway
VA	181	I 81	SHENANDOAH	Interstate Highway
VA	181	I 81	SMYTH	Interstate Highway
VA	181	I 81	WARREN	Interstate Highway
VA	181	I 81	WASHINGTON	Interstate Highway
VA	181	I 81	WYTHE	Interstate Highway
VA	185	185	BRUNSWICK	Interstate Highway
VA	185	185	DINWIDDIE	Interstate Highway
VA	185	185	MECKLENBURG	Interstate Highway
VA	185	185	PETERSBURG	Interstate Highway
VA	195	195	ALEXANDRIA	Interstate Highway
VA	195	195	CAROLINE	Interstate Highway
VA	195	195	CHESTERFIELD	Interstate Highway
VA	195	195	COLONIAL HEIGHTS	Interstate Highway
VA	195	195	EMPORIA	Interstate Highway
VA	195	195	FAIRFAX	Interstate Highway
VA	195	195	FREDERICKSBURG	Interstate Highway
VA	195	195	GREENSVILLE	Interstate Highway
VA	195	195	HANOVER	Interstate Highway
VA	195	195	HENRICO	Interstate Highway
VA	195	195	PETERSBURG	Interstate Highway
VA	195	195	PRINCE GEORGE	Interstate Highway
VA	195	195	PRINCE WILLIAM	Interstate Highway
VA	195	195	RICHMOND CITY	Interstate Highway
VA	195	195	SPOTSYLVANIA	Interstate Highway
VA	195	195	STAFFORD	Interstate Highway
VA	195	195	SUSSEX	Interstate Highway
VA	CLEBURNE BLVD	SR 100	PULASKI	Arterial or Major Collector

State	Road Name	Route Sign	County Name	Description
VA	LASALLE AVE	SR 167	HAMPTON	Arterial or Major Collector
VA	SR 337	SR 337	NORFOLK	Arterial or Major Collector
VA	SR 42	SR 42	ALLEGHANY	Arterial or Major Collector
VA	US 60	US 60	ALLEGHANY	Arterial or Major Collector
VT	I 189	I 189	CHITTENDEN	Interstate Highway
VT	189	189	CHITTENDEN	Interstate Highway
VT	189	189	FRANKLIN	Interstate Highway
VT	189	189	ORANGE	Interstate Highway
VT	189	189	WASHINGTON	Interstate Highway
VT	189	189	WINDSOR	Interstate Highway
VT	191	191	CALEDONIA	Interstate Highway
VT	191	191	ORANGE	Interstate Highway
VT	191	191	ORLEANS	Interstate Highway
VT	191	191	WINDHAM	Interstate Highway
VT	191	191	WINDSOR	Interstate Highway
VT	193	193	CALEDONIA	Interstate Highway
WA	I 182	I 182	BENTON	Interstate Highway
WA	I 182	I 182	FRANKLIN	Interstate Highway
WA	1205	1205	CLARK	Interstate Highway
WA	1405	1405	KING	Interstate Highway
WA	1405	1405	SNOHOMISH	Interstate Highway
WA	15	15	CLARK	Interstate Highway
WA	15	15	COWLITZ	Interstate Highway
WA	15	15	KING	Interstate Highway
WA	15	15	LEWIS	Interstate Highway
WA	15	15	PIERCE	Interstate Highway
WA	15	15	SKAGIT	Interstate Highway
WA	15	15	SNOHOMISH	Interstate Highway
WA	15	15	THURSTON	Interstate Highway
WA	15	15	WHATCOM	Interstate Highway

State	Road Name	Route Sign	County Name	Description
WA	1705	1705	PIERCE	Interstate Highway
WA	182	182	BENTON	Interstate Highway
WA	182	182	KITTITAS	Interstate Highway
WA	182	182	YAKIMA	Interstate Highway
WA	190	190	ADAMS	Interstate Highway
WA	190	190	GRANT	Interstate Highway
WA	190	190	KING	Interstate Highway
WA	190	190	KITTITAS	Interstate Highway
WA	190	190	LINCOLN	Interstate Highway
WA	190	190	SPOKANE	Interstate Highway
WA	SR 167	SR 167	KING	Other Controlled Access Highway
WA	SR 18	SR 18	KING	Other Controlled Access Highway
WA	SR 518	SR 518	KING	Other Controlled Access Highway
WA	US 2	US 2	SPOKANE	Other Controlled Access Highway
WA	WA 543	WA 543	WHATCOM	Arterial or Major Collector
WA	W SEATTLE FWY		KING	Other Controlled Access Highway
WA	PACIFIC AVE		SNOHOMISH	Arterial or Major Collector
WI	139	139	COLUMBIA	Interstate Highway
WI	139	139	DANE	Interstate Highway
WI	139	139	MARATHON	Interstate Highway
WI	139	139	MARQUETTE	Interstate Highway
WI	139	139	PORTAGE	Interstate Highway
WI	139	139	ROCK	Interstate Highway
WI	139	139	WAUSHARA	Interstate Highway
WI	141	141	BROWN	Interstate Highway
WI	141	141	DODGE	Interstate Highway
WI	141	141	FOND DU LAC	Interstate Highway

State	Road Name	Route Sign	County Name	Description
WI	141	I 41	KENOSHA	Interstate Highway
WI	141	I 41	MILWAUKEE	Interstate Highway
WI	141	I 41	OUTAGAMIE	Interstate Highway
WI	I 41	I 41	RACINE	Interstate Highway
WI	I 41	I 41	WASHINGTON	Interstate Highway
WI	141	I 41	WAUKESHA	Interstate Highway
WI	141	I 41	WINNEBAGO	Interstate Highway
WI	143	143	BROWN	Interstate Highway
WI	143	143	MANITOWOC	Interstate Highway
WI	143	143	MILWAUKEE	Interstate Highway
WI	143	143	OZAUKEE	Interstate Highway
WI	143	143	ROCK	Interstate Highway
WI	143	143	SHEBOYGAN	Interstate Highway
WI	143	143	WALWORTH	Interstate Highway
WI	143	143	WAUKESHA	Interstate Highway
WI	I 535	1535	DOUGLAS	Interstate Highway
WI	1794	1794	MILWAUKEE	Interstate Highway
WI	190	190	COLUMBIA	Interstate Highway
WI	190	190	JUNEAU	Interstate Highway
WI	190	190	LA CROSSE	Interstate Highway
WI	190	190	MONROE	Interstate Highway
WI	190	190	SAUK	Interstate Highway
WI	194	194	DANE	Interstate Highway
WI	194	194	DUNN	Interstate Highway
WI	194	194	EAU CLAIRE	Interstate Highway
WI	194	194	JACKSON	Interstate Highway
WI	194	194	JEFFERSON	Interstate Highway
WI	194	194	MILWAUKEE	Interstate Highway
WI	194	194	MONROE	Interstate Highway
WI	194	194	ST. CROIX	Interstate Highway

State	Road Name	Route Sign	County Name	Description
WI	194	194	TREMPEALEAU	Interstate Highway
WI	194	194	WAUKESHA	Interstate Highway
WV	1470	1470	ОНЮ	Interstate Highway
WV	164	164	CABELL	Interstate Highway
WV	164	164	GREENBRIER	Interstate Highway
WV	164	164	KANAWHA	Interstate Highway
WV	164	164	PUTNAM	Interstate Highway
WV	164	164	RALEIGH	Interstate Highway
WV	164	164	SUMMERS	Interstate Highway
WV	164	164	WAYNE	Interstate Highway
WV	168	168	MONONGALIA	Interstate Highway
WV	168	168	PRESTON	Interstate Highway
WV	170	170	ОНЮ	Interstate Highway
WV	177	177	FAYETTE	Interstate Highway
WV	177	177	JACKSON	Interstate Highway
WV	177	177	KANAWHA	Interstate Highway
WV	177	177	MERCER	Interstate Highway
WV	177	177	RALEIGH	Interstate Highway
WV	177	177	WOOD	Interstate Highway
WV	179	179	BRAXTON	Interstate Highway
WV	179	179	CLAY	Interstate Highway
WV	179	179	GILMER	Interstate Highway
WV	179	179	HARRISON	Interstate Highway
WV	179	179	KANAWHA	Interstate Highway
WV	179	179	LEWIS	Interstate Highway
WV	179	179	MARION	Interstate Highway
WV	179	179	MONONGALIA	Interstate Highway
WV	179	179	ROANE	Interstate Highway
WV	181	I 81	BERKELEY	Interstate Highway
WV	MIDLAND TRL	US 60	CABELL	Arterial or Major Collector

State	Road Name	Route Sign	County Name	Description
WY	125	125	CONVERSE	Interstate Highway
WY	125	125	JOHNSON	Interstate Highway
WY	125	125	LARAMIE	Interstate Highway
WY	125	125	NATRONA	Interstate Highway
WY	125	125	PLATTE	Interstate Highway
WY	180	180	ALBANY	Interstate Highway
WY	180	180	CARBON	Interstate Highway
WY	180	180	LARAMIE	Interstate Highway
WY	180	180	SWEETWATER	Interstate Highway
WY	180	180	UINTA	Interstate Highway
WY	190	190	CAMPBELL	Interstate Highway
WY	190	190	CROOK	Interstate Highway
WY	190	190	JOHNSON	Interstate Highway
WY	190	190	SHERIDAN	Interstate Highway